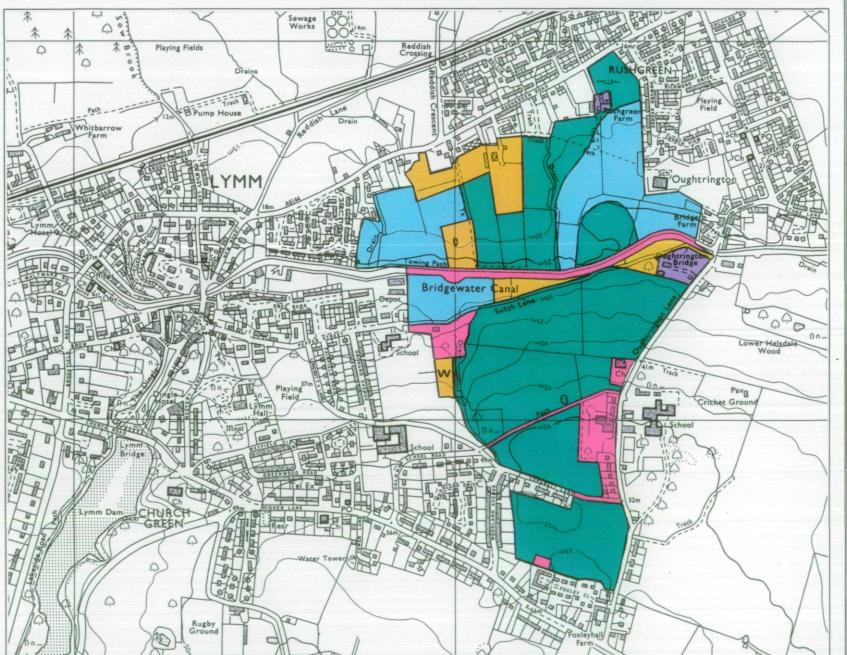
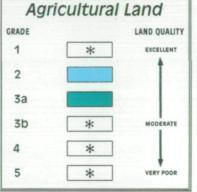
AGRICULTURAL LAND CLASSIFICATION


This map is accurate only at base map scale. Any enlargement would be misleading.

WARRINGTON LOCAL PLAN, OUGHTRINGTON, SITE 16





Non-Agricultural Land

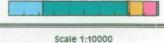


Statistics

Site Area 64.0ha

Agricultural Land Area 50.6ha

Percentage of Each Grade



200

Metres

O.S. Base Map Nos

Based upon the O.S. maps with the permission of The Controller, of Her Majesty's Stationery Office. Crown Copyright 1993.

Surveyed by ADAS Resource Planning

FILE NO 25/RPT/0556 JOD NO 064/93



Ministry of Agriculture Fisheries

Map produced by The Cartographic Unit, Wolverhampton Statutory Unit.

