


## Ministry of Agriculture, Fisheries and Food Agricultural Land Classification



## Other Land Categories

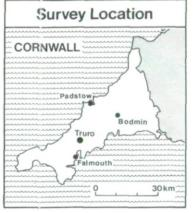
Agricultural

buildings

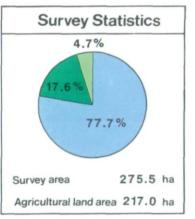


a drade, dategory not present within survey area

Further details contained in revised Agricultural Land Classification, M.A.F.F. 1988.



Urban



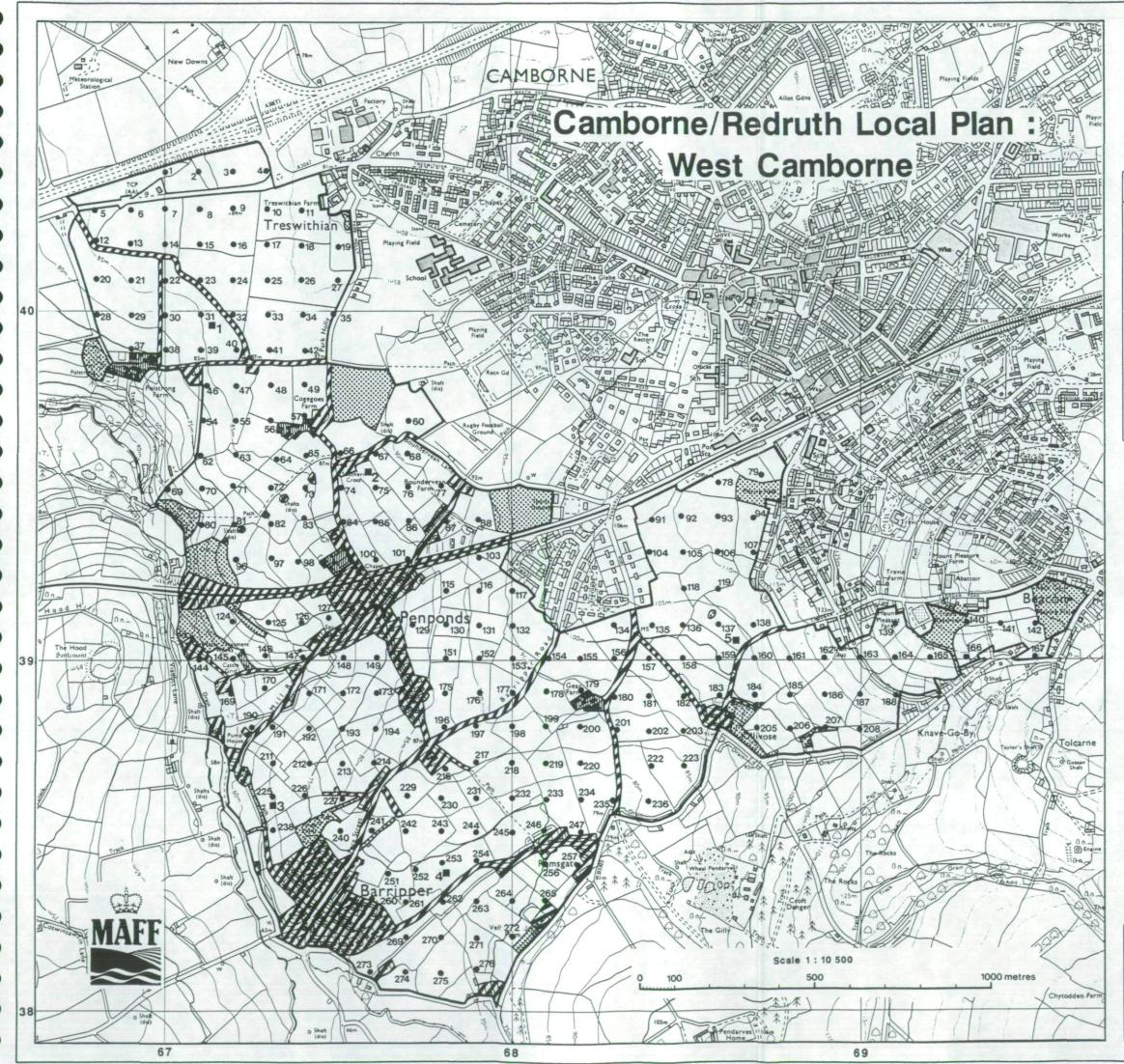
The information is accurate at the base map scale but any enlargement would be misleading.

Reproduction in whole or in part by any means is prohibited without the prior permission of M.A.F.F.

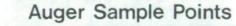
Surveyed by the Resource Planning Group May 1991. Map produced by the Cartographic Unit, Farm and Countryside Service, M.A.F.F, Bristol. Ref.no. 2/91/2

Based upon the 1981 Ordnance Survey 1: 10 000 map with the permission of The Controller of Her Majesty's Stationery Office, Crown Copyright Reserved.

© Crown Copyright Reserved 1991.



## Ministry of Agriculture, Fisheries and Food Agricultural Land Classification



■ 1-5 Location of soil pits

• 1- 276 Location of sample points

(Details contained in separate schedule)

Urban

Agricultural buildings

Open water

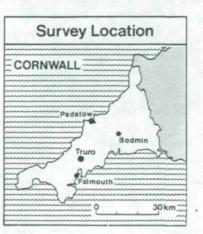
Non - agricultural

Woodland

\*

Not surveyed

\* Grade/Category not present within survey area



The information is accurate at the base map scale but any enlargement would be misleading.

Reproduction in whole or in part by any means is prohibited without the prior permission of M.A.F.F.

Surveyed by the Resource Planning Group May 1991. Map produced by the Cartographic Unit, Farm and Countryside Service, M.A.F.F, Bristol. Ref.no. 2/91/2

Based upon the 1981 Ordnance Survey 1: 10 000 map with the permission of The Controller of Her Majesty's Stationery Office. Crown Copyright Reserved.

Crown Copyright Reserved 1991.