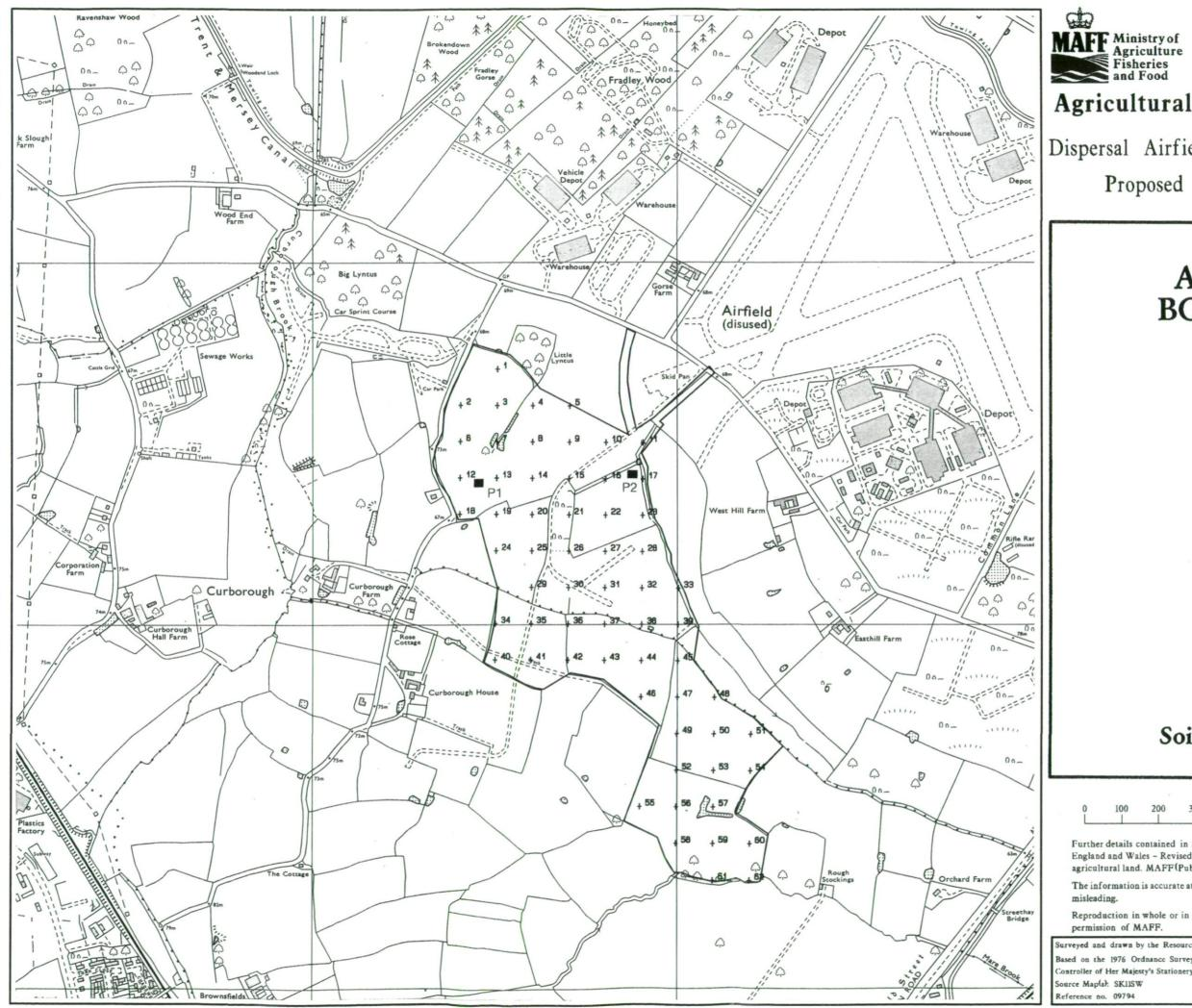


Agricultural Land Classification

Dispersal Airfield, Curborough, Fradley Proposed Waste Disposal Site

Agricultural Land					
	Quality	Area (ha)			
*	Excellent	nil			
*	Very Good	nil			
	Good	10.4			
	Moderate	46.8			
	Poor	0.9			
*	Very Poor	nil			
Oth	er Land Categories				
	Urban	Area (ha) 2.3			
	Non-Agricultural	0.1			
w	Woodland	nil			
*	Agricultural Buildings	nil			
	Open Water	0.2			
*	Not Surveyed	nil			
	Total agricultural land area Total survey area	58.1 60.7			
* Grade /category not present within survey area					
3	Scale - 1:10,000				
00 200 	300 400 500 600	700 800			
ails contained in MAFF (1988) Agricultural Land Classification of I Wales - Revised guidelines and criteria for grading the quality of land. MAFF (Publications), London SE99 7TP.					
ation is accurate at the base map scale but anyenlargement would be					
on in whole or in part by any means is prohibited without the prior of MAFF.					
wn by the Resource Planning Team, ADAS Statutory Unit Wolverhampton					
76 Ordnance Survey 1:10,000 map with the permission of the Majesty's Stationery Office. KLISW					
0794	Crown Co	pyright Reserved 1994			



ource Map(s): SK Reference no. 09

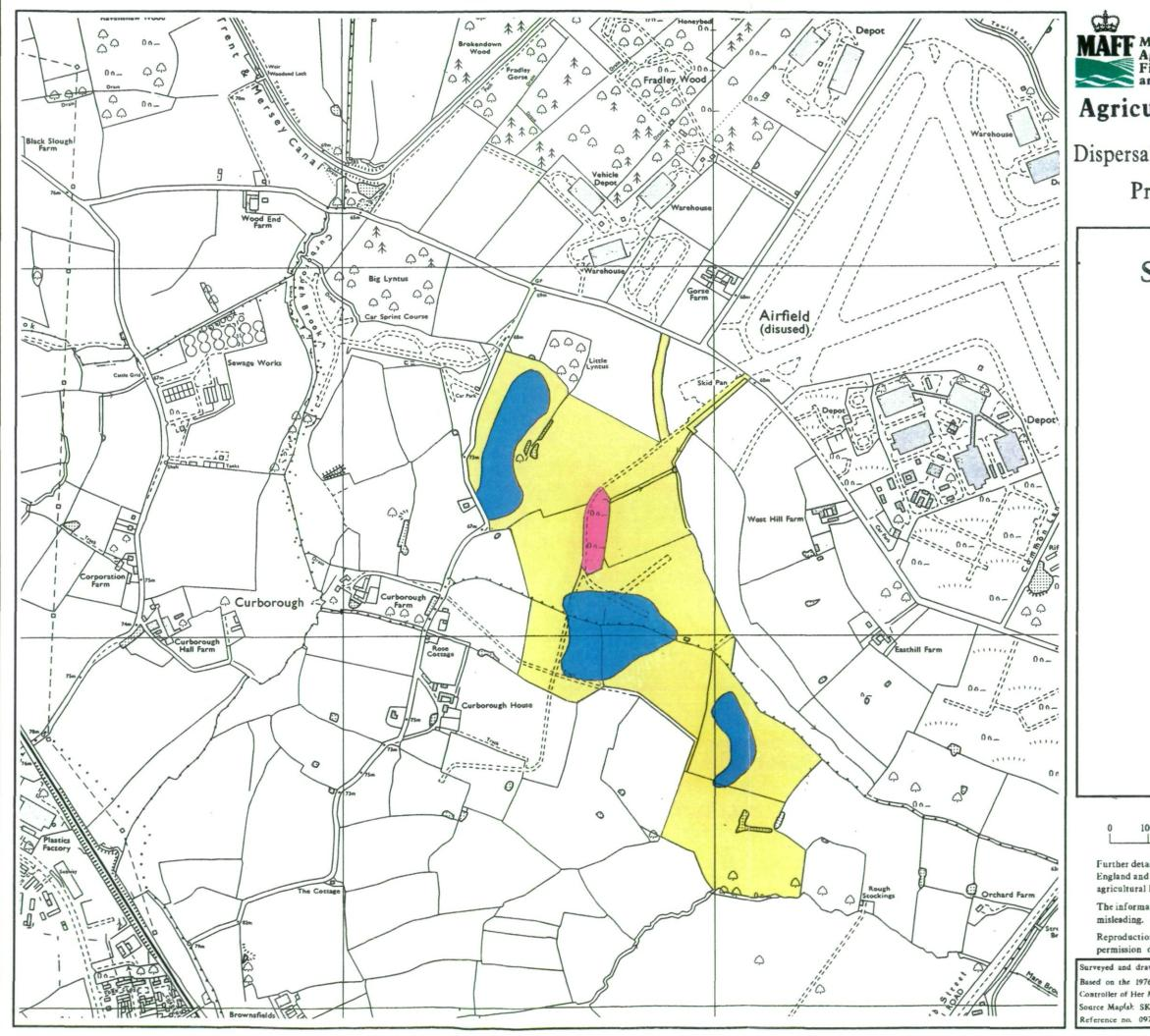
Agricultural Land Classification

Dispersal Airfield, Curborough, Fradley Proposed Waste Disposal Site

AUGER BORINGS


Soil Pits .

and the second	Contraction of the Address of							_
		Scal	e - 1:10	,000				
0	200	300	400 	500	600	700 	800	
							Metres	
Wal and	es - Revi MAFF(ised guide Publicati	elines and ions), Lon	d criteria idon SE9	for gradi 9 7TP.	Classificang the qu gement w	ality of	
	whole or AFF.	in part b	oy any me	ans is pro	bibited	without th	ne prior	
wn b	y the Rese	ource Plan	nning Tear	m, ADAS	Statutory	Unit Wol	verhampion	
	ty's Statio		000 map t	with the	permission	of the		
94				©	Crowa Co	pyright R	eserved 1994	



Ministry of Agriculture Fisheries and Food Ultural Land Classifi	cation					
al Airfield, Curborough, roposed Waste Disposal						
SOIL RESOURCE MAP						





Scale - 1:10,000								
0	200	300	400	500	600	700	800	
				•		Classific ng the qu		
land	MAFF	Publicati	ions), Lor	ndon SE9	9 7TP.	gement w		
	whole or AFF.	in part b	oy any me	ans is pro	ohibited	without t	he prior	
6 Or	dnance Su	irvey 1:10,	000 map		Statutory permission		verhampion	
Majes 11SW		nery Offic	:e.	0	Crown C	the state of the s	1004	