
Recording our White Roads

Improving awareness of the legislation

These vary from tarmac roads, two track stoned lanes to green lanes, shown by OS without colour infill.

Those that are adopted highways should be on the LoS, but unadopted highways would not be on the LoS.

Leads to a footpath



Leads to a footpath



1991 New Roads and Street Works Act section 53 requires that a Street Works Register be raised.

Section 4(5) of The Street Works (Registers, Notices, **Directions and Designations**) (England) Regulations 2007 includes making the highway authority responsible for securing the registration of :-

'Every street, of which the local highway authority are aware, which is a highway but for which they are not the street authority'

These are our unadopted 'white' roads, they being highways for which the highway authority has not accepted liability to maintain, i.e., they are not the street authority

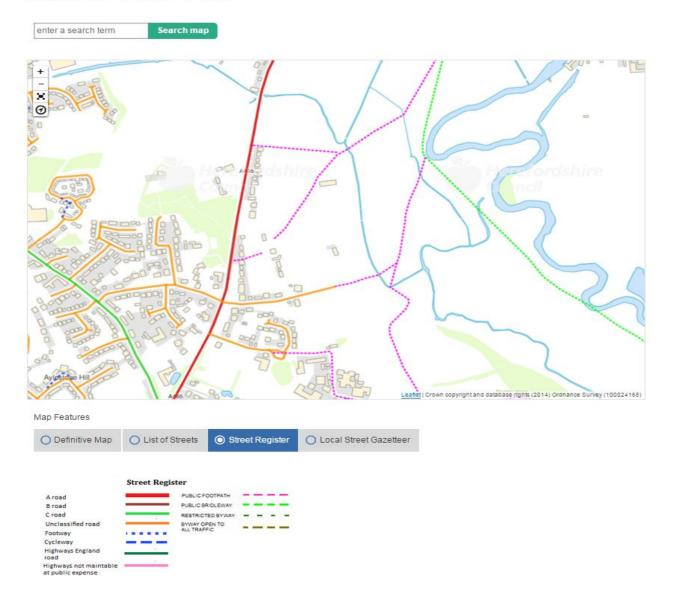
A through route



Section 53(3) of 1991 NRSWA provides that the authority shall make the register available for inspection, at all reasonable hours and free of charge, by any person

Section 4(3) of the 2007 Regulations stipulates that the Register shall comply with BS7666 for Street Gazetteers, i.e., when asking to view the 'Street Works Register' may be shown the 'Local Street Gazetteer'

Highways detailed map



The Local Street Gazetteers are being upgraded making use of highway dedication codes mandatory, scheduled to be completed end March

5.7.1 Highway Dedication Codes

| 5.7.1 - Highway Dedication codes | |
|----------------------------------|--|
| Code | HIGHWAY_DEDICATION_CODE |
| 2 | Byway Open to All Traffic (BOAT) |
| 4 | Pedestrian way or footpath |
| 6 | Cycle Track or Cycle Way |
| 8 | All Vehicles |
| 9 | Restricted byway |
| 10 | Bridleway |
| 11 | Motorway |
| 12 | Neither ²⁰ 2, 4, 6, 8, 9, 10 nor 11 ²¹ |

So by April we can expect to be able to view the LHA highway records with unadopted 'white' road gaps registered, and with highway dedication codes for both the maintainable and unadopted 'white' roads This will provide a base map, showing maintainable roads, unadopted roads that are highways, and public rights of way, ready for the **Deregulation Act procedures** to come into effect

So check that your LHA has this in hand.

If not start by advising ought register the metalled unadopted highways as carrying public rights, and when ice is broken move on to the green lanes

A through route that used to be main road through village



Option is to take 20 minutes to register as non maintainable highway carrying public rights on LSG, or 20 years as maintainable ProW on DM.

You are the advisory body.

LAF's are the advisory body, this is happening on your watch, and if any problems raise advice, including informing the Minister as if do not tell him he will not know.

Steps are in hand to combine the LHA LSG Street Data with the OS ITN Street Data to create a single, unified highways product, with an open data version to be made available

This news article was published under the 2010 to 2015 Conservative and Liberal Democrat coalition government

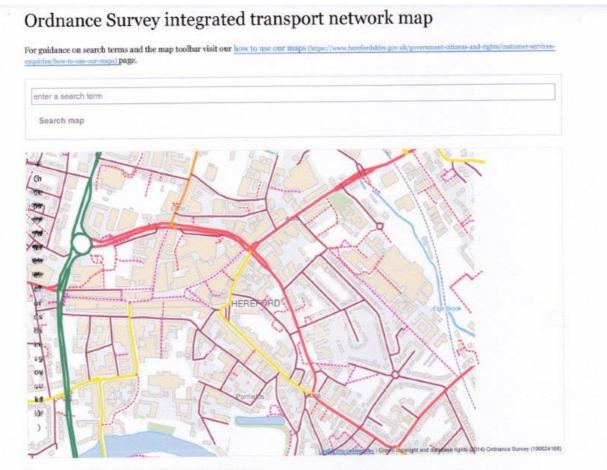
Department for Transport project with Ordnance Survey will deliver the next generation road mapping for England and Wales.




Transport Minister Robert Goodwill has today (25 February 2015) announced that the Department for Transport will contribute £3 million to help create a digital road map that will give the most detailed information yet to councils and emergency services.

The new map, developed by Ordnance Survey, has the potential to transform how all levels of government maintain and improve roads by detailing information such as road widths, traffic calming measures and height and weight restrictions. This dataset could also be linked to other information held by government, including

planned road works and cycle paths.



The map uses the following key for the integrated transport network:



Private and Restricted Access as used on the map, are terms attributed to a road by Ordnance Survey based on their interpretation of whether the route can be used by vehicles. They do not describe whether the routes can be used by walkers, cyclists or horse riders.

Herefordshire Council's public highway network can be viewed on the explore Herefordshire map (https://www.berefordshire.gov.ak/beta/explore-berefordshire-map).

LHA's have a key part in this as OS do not override the LHA LSG street data, and with LHA's presently not using the LSG highway dedication codes the OS ITN shows our 'white' unadopted roads as 'Private'

Presently shown as 'private' by OS with public street lights leading to footways to other local roads



Presently shown as 'private' by OS leading to a footpath



Presently shown as 'private' by OS leading to a bridleway and footpaths



LAF's are the advisory body, this is happening on your watch, so check that your LHA is complying, and if any problems advise the Minister, as if do not tell him he will not know.