



Agricultural Land Classification

Catchpole Meadows Maldon, Essex Provisional

Agricultural Land Quality Area (ha) Grade 1 Grade 2 Grade 3a Grade 3b Grade 4 Grade 5 Agricultural land not surveyed Boundary of survey area Total Agricultural land area Total survey area * Not present within survey area

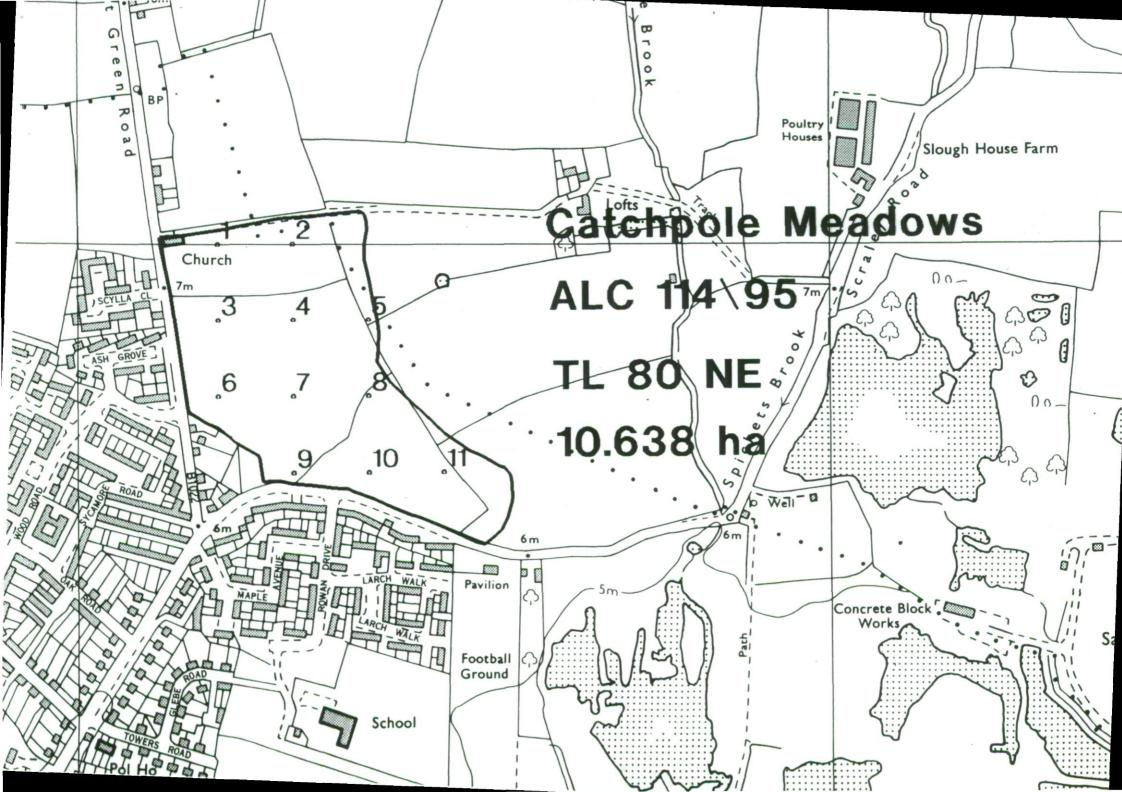
Scale 1:10 000 Metres 100 200 300

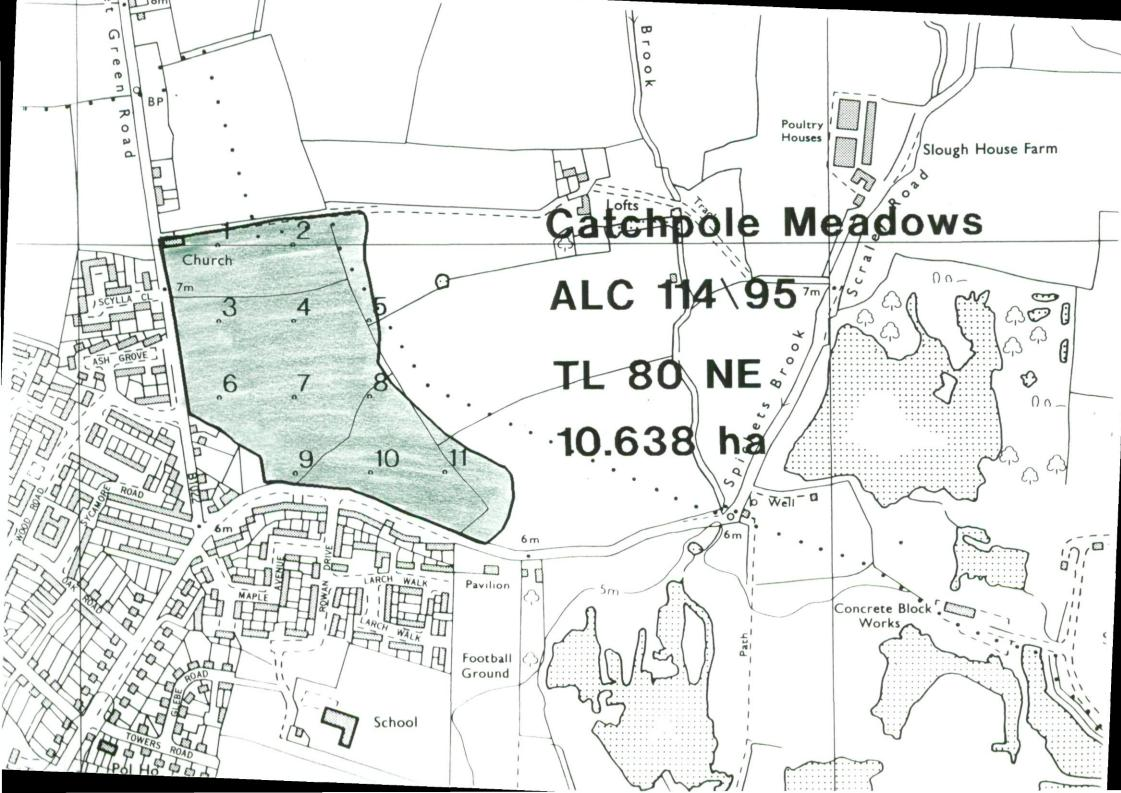
Further details contained in MAFF(1988) Agricultural Land Classification of England and Wales - Revised guidelines and criteria for grading the quality of agricultural land. MAFF (Publications), London SE99 7TP.

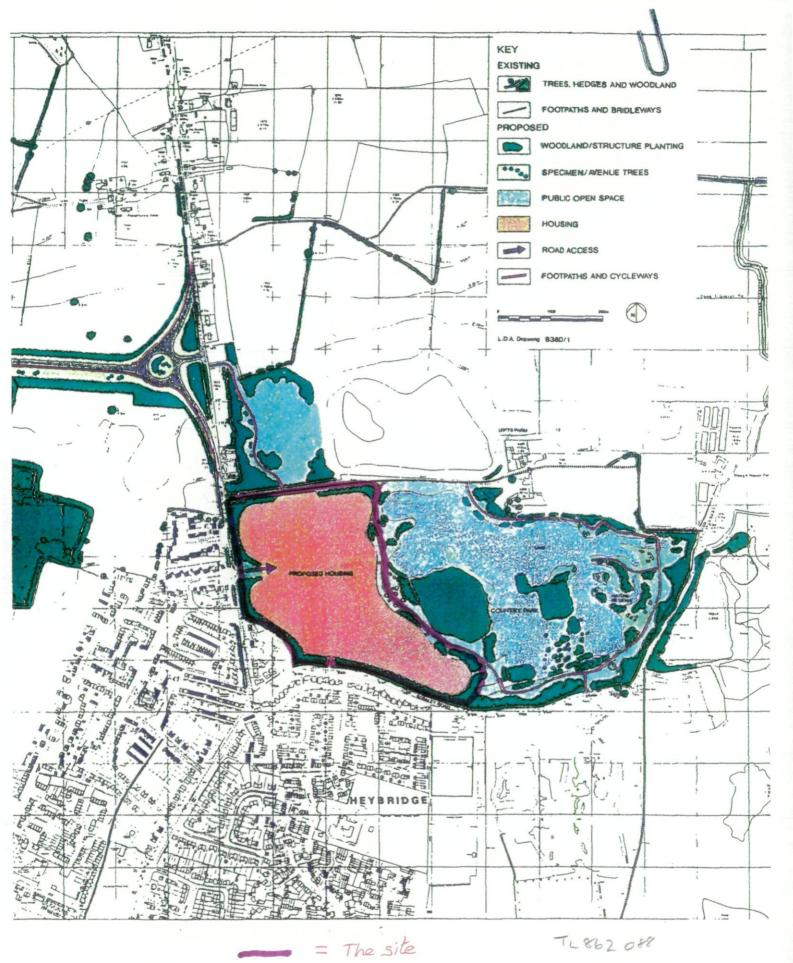
Reproduction in whole or in part by any means is prohibited without the prior permission of MAFF.

Map produced by ADAS Resource Planning Team, Cartographic Unit, Huntingdon Statutory Centre based upon O.S. 1:10 000 sheet(s) with the permission of The Controller of Her Majesty's Stationery Office. Unauthorised reproduction infringes Crown Copyright and may lead to prosecution of civil proceedings. Sheet(s): TL 80 NE (1979) Reference: 114/95

Crown Copyright 1995. MAFF Licence GD272361







Masterplan MEADOWS

MALDON

Achiel 162

