
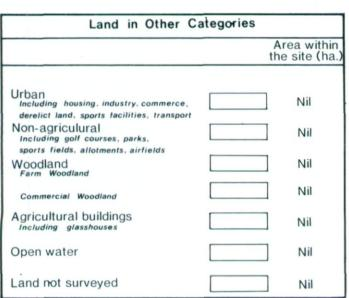
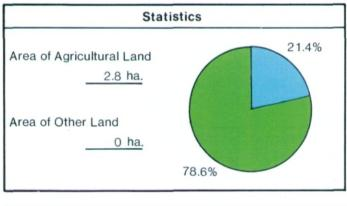


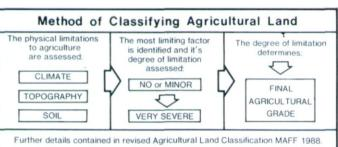
ROTHERHAM U.D.P. Site H48, Ivanhoe Road, Thurcroft

Agricultural Land Classification



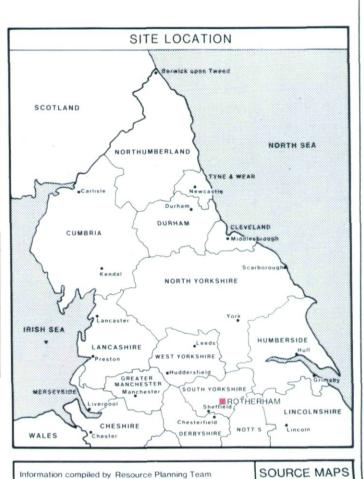












1:10,000

SK 48 NE

Information compiled by Resource Planning Team

Map produced by Resource Planning Cartographic Unit.

Ordnance Survey maps reproduced with the permission

ADAS Statutory Group Leeds.

Project Number 66/93

of the Controller H.M.S.O.

©Crown Copyright Reserved 1993

