



## **Agricultural Land Classification** North Wiltshire Local Plan Chippenham

## SAMPLE POINT MAP

- LOCATION OF SOIL PIT
- 1 LOCATION OF AUGER SAMPLE POINT




AREA OF SURVEY



AGRICULTURAL LAND NOT SURVEYED



NON-AGRICULTURAL LAND



Further details contained in MAFF (1988) Agricultural Land Classification of England and Wales - Revised guidelines and criteria for grading the quality of agricultural land. MAFF (Publications), London SE99 7TP.

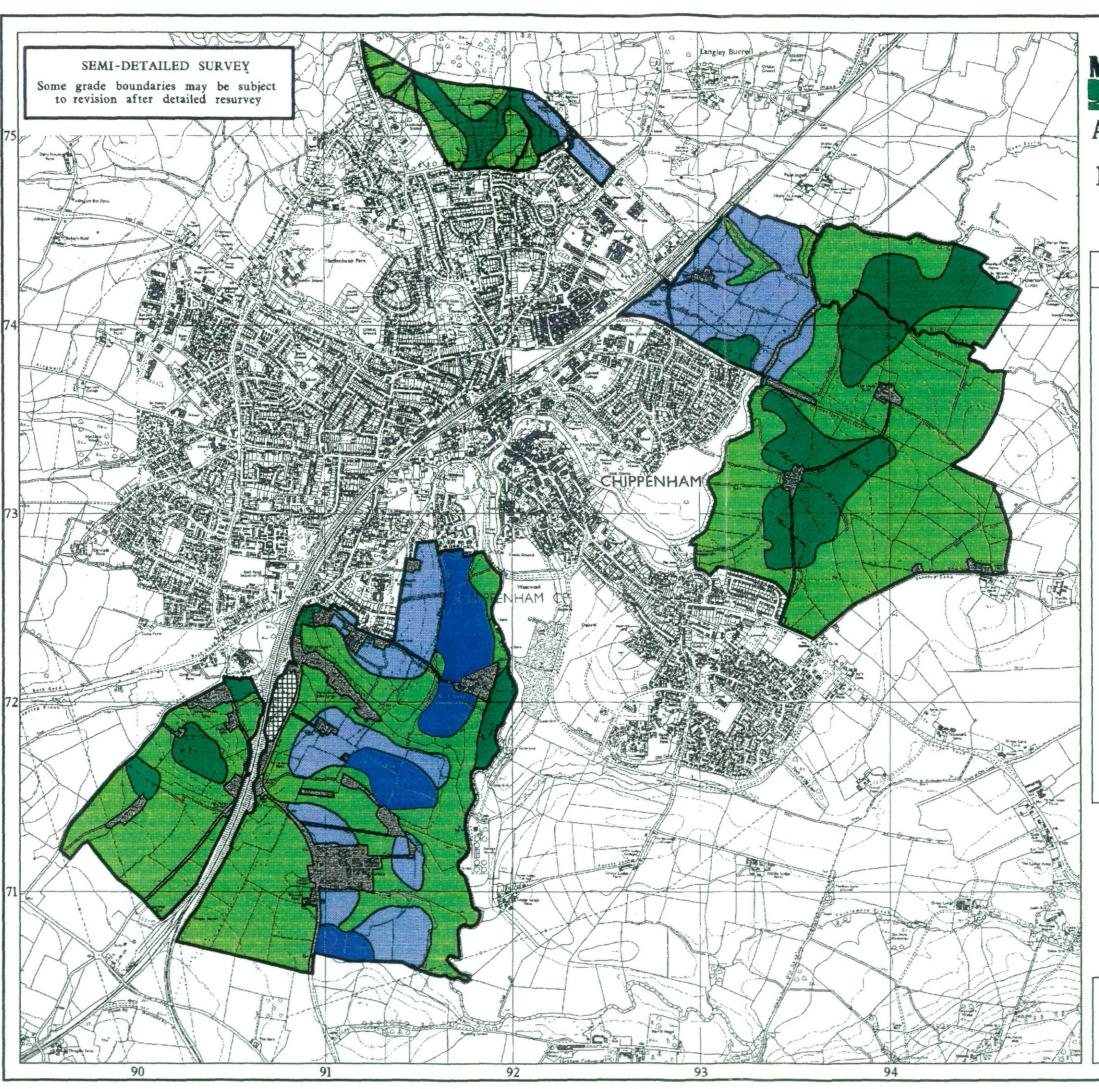
The information is accurate at the base map scale but any enlargement would be

Reproduction in whole or in part by any means is prohibited without the prior permission of MAFF.

Surveyed and drawn by the Resource Planning Team, ADAS Statutory Unit,

Taunton.


Based on the 1991 Ordnance Survey 1:10,000 map with the permission of the Controller of Her Majesty's Stationery Office. Unauthorised reproduction infringes Crown copyright and may lead to prosecution or civil proceedings. Source Map(s): ST97SW,ST87SE,ST97NW MAFF Licence No: GD272361 71-93 © Crown Copyright Reserved 1995





## Agricultural Land Classification North Wiltshire Local Plan Chippenham

Legend			
		Quality	Area (ha)
Grade 1		Excellent	34.3
Grade 2		Very Good	102.6
Grade 3a		Good	93.6
Grade 3b		Moderate	361.7
Grade 4	*	Poor	0.0
Grade 5	*	Very Poor	0.0
		Agricultural land not surveyed	3.6
		Other land	44.7
8	•	Boundary of survey area	
Total agricultural land area			595.8
Total survey area 640.5  * Not present within survey area			
Scale - 1:20.000			



Further details contained in MAFF (1988) Agricultural Land Classification of England and Wales - Revised guidelines and criteria for grading the quality of agricultural land. MAFF (Publications), London SE99 7TP.

The information is accurate at the base map scale but any enlargement would be

Reproduction in whole or in part by any means is prohibited without the prior permission of MAFF.

Surveyed and drawn by the Resource Planning Team, ADAS Statutory Unit, Taunton.

Based on the 1991 Ordnance Survey 1:10,000 map with the permission of the Controller of Her Majesty's Stationery Office. Unauthorised reproduction infringes Crown copyright and may lead to prosecution or civil proceedings. Source Map(s): ST97SW,ST87SE,ST97NW MAFF Licence No: GD272361 Reference no: 51-95,4-95,66-94,64-94,71-93 @ Crown Copyright Reserved 1995