


Ministry of Agriculture, Fisheries and Food **Agricultural Land Classification**

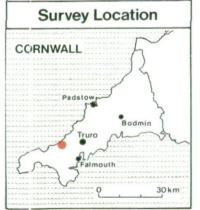


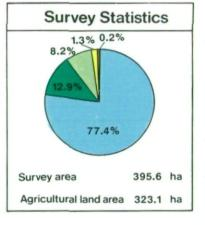
* Grade/Category not present within survey area

Open water

Not surveyed

Further details contained in revised Agricultural Land Classification, M.A.F.F. 1988.





The information is accurate at the base map scale but any enlargement would be misleading

Reproduction in whole or in part by any means is prohibited without the prior permission of M.A.F.F.

Surveyed by the Resource Planning Group Oct. 91. Map produced by the Cartographic Unit, Farm and Countryside Service, M.A.F.F, Bristol. Ref no. 27/91/33+34.

Based upon the 1979 Ordnance Survey 1: 10 000 map with the permission of The Controller of Her Majesty's Stationery Office, Crown Copyright Reserved.

© Crown Copyright Reserved 1991.