



Agricultural Land Classification

FIELD 0006, EASTFIELD FARM WINTERINGHAM

Legend						
		Quality	Area (ha)			
Grade 1		Excellent	Nil			
Grade 2	*	Very Good	Nil			
Grade 3a		Good	1.0			
Grade 3b		Moderate	1.1			
Grade 4	排	Poor	Nil			
Grade 5		Very Poor	Nil			
	-	Agricultural land not surveyed	Nil			
		Other land	0.1			
		Boundary of survey area				
	Total agricultural land area					
	Total survey area 2.2 * Not present within survey area					

Scale - 1:2,500
20 0 20 40 60 80 100 120 140

Further details contained in MAFF (1988) Agricultural Land Classification of England and Wales - Revised guidelines and criteria for grading the quality of agricultural land. Maff (publications), London SE99 7TP. The information is accurate at base map scale but any enlargement would be misleading.

Reproduction in whole or in part by any means is prohibited without the prior permission of MAFF.

Surveyed and drawn by the Resource Planning Team, ADAS Statutory Unit, Leeds.

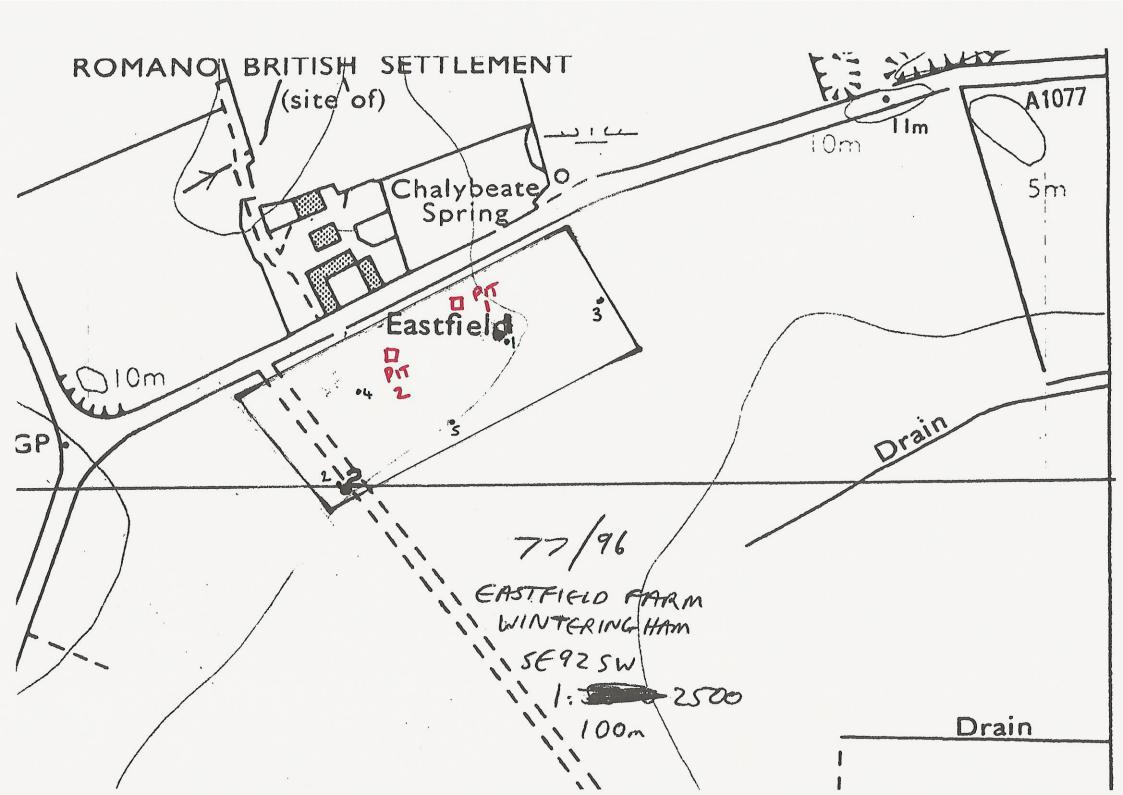
Based on the 1972 Ordnance Survey 1:10,000 map with the permission of the Controller of Her Majesty's Stationery Office. Unauthorised reproduction infringes Crown copyright and may lead to prosecution or civil proceedings.

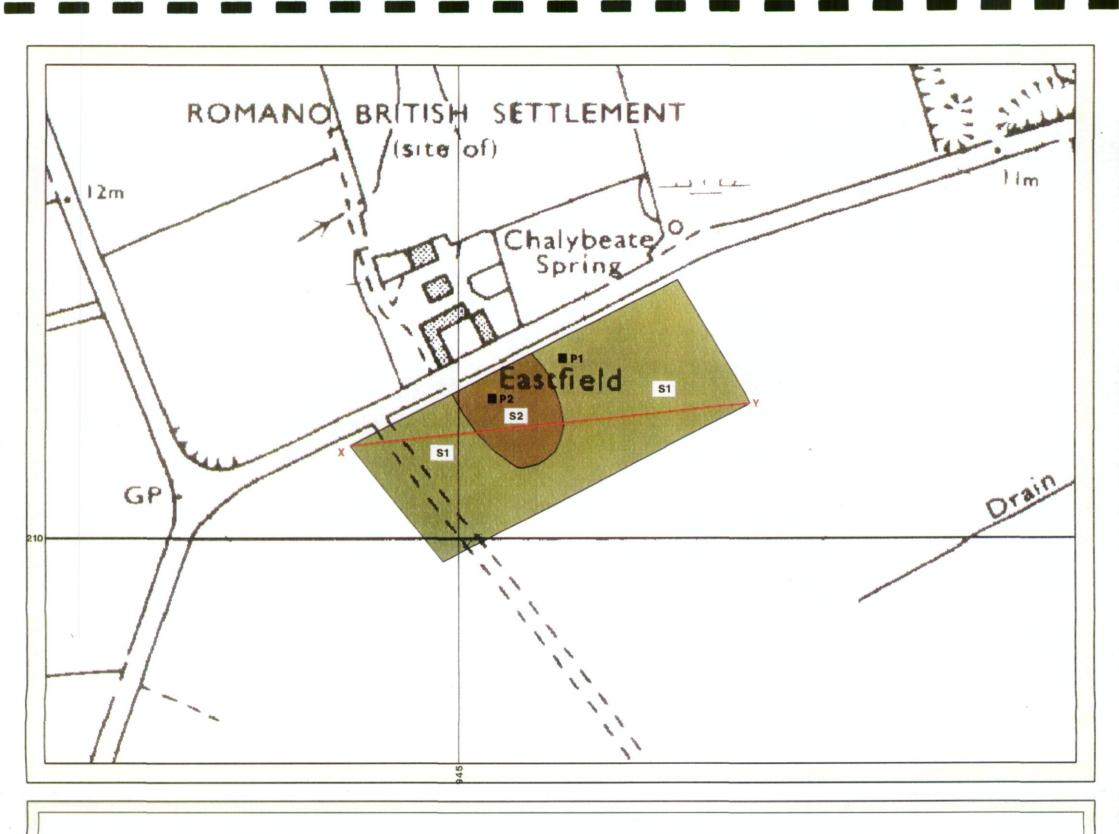
MAFF Licence No: GDZ72361

Source map(s): SE 92 SW

Reference no: 77/96

© Crown Copyright Reserved 1996





FIELD 0006, EASTFIELD FARM **WINTERINGHAM**

Subsoil Resource Map

Unit	Sail Texture	Mean Soil Thickness(cm.)	Area (ha)	Volume* (000m3)
S1	Very Light ∖Sandy	88	1.9	16.7
S2	Medium	15	0.3	0.5

Limestone Rubble	
Soil Pits	■ P1

			Scal	e - 1:2	,500			
20	0	20	40	60	80	100	120	140



Ministry of Agriculture, Fisheries and Food.

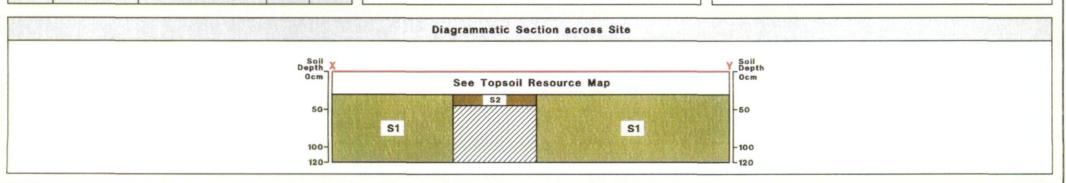
se92sw with the permission of the Controller of Her Majesty's Stationery Office.
Project Number: 77\96 Information compiled by ADAS Resource Planning Team,

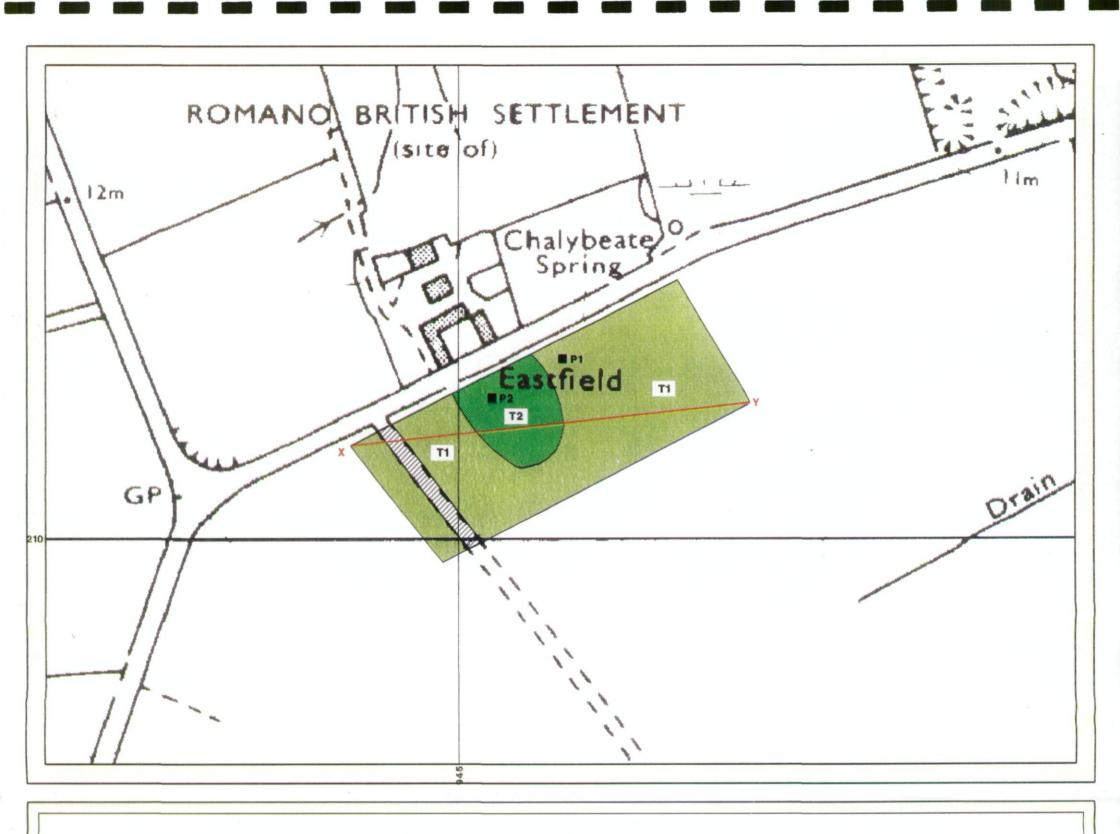
Based upon the 1972 1:10,000 Ordnance Survey maps

Leeds Statutory Centre.

Map produced by ADAS Resource Planning Team
Cartographic Unit, Leeds Statutory Centre
Unauthorised reproduction infringes Crown Copyright and
may lead to civil proceedings.

© Crown copyright. MAFF Licence GD272361.



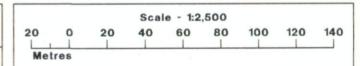


FIELD 0006, EASTFIELD FARM **WINTERINGHAM**

Topsoil Resource Map

Soil Texture	Soil Min	Thickness Median	(cm.) Max	Area (ha)	Volume' (000m3)
Light∖ Very Light	28	30	40	1.8	5.4
Medium	30	30	32	0.3	0.9
	Light\ Very Light	Light\\ Very Light 28	Light\\ Very Light 28 30	Light 28 30 40	Light 28 30 40 1.8

No Topsoil Resources	
Soil Pits	■ P1



Ministry of Agriculture, Fisheries and Food.

se92sw with the permission of the Controller of Her Majesty's Stationery Office.
Project Number: 77\96
Information compiled by ADAS Resource Planning Team, Leeds Statutory Centre.
Map produced by ADAS Resource Planning Team
Cartographic Unit, Leeds Statutory Centre Unauthorised reproduction infringes Crown Copyright and may lead to civil proceedings.

Based upon the 1972 1:10,000 Ordnance Survey maps

(c) Crown copyright. MAFF Licence GD272361.

