


Ministry of Agriculture, Fisheries and Food **Agricultural Land Classification**



* Grade/Category not present within survey area

*

N/a

*W

Agricultural

Open water

Not surveyed

buildings


*

*

*

Further details contained in revised Agricultural Land Classification, M.A.F.F. 1988.





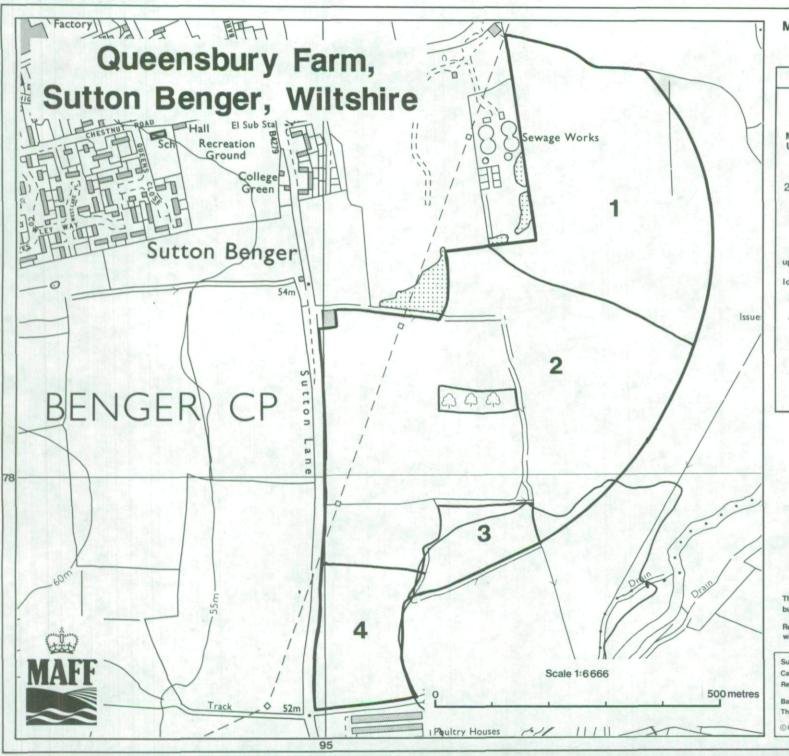
The information is accurate at the base map scale but any enlargement would be misleading.

Reproduction in whole or in part by any means is prohibited without the prior permission of M.A.F.F.

Surveyed by the Resource Planning Group July 1990. Map produced by the Cartographic Unit, Farm and Countryside Service, M.A.F.F, Bristol. Ref.no. 61/90

Based upon the 1983 Ordnance Survey 1:10 000 map with the permission of The Controller of Her Majesty's Stationery Office, Crown Copyright Reserved.

© Crown Copyright Reserved 1990



Ministry of Agriculture, Fisheries and Food Soil Resources

		Topso	oil	
Map Unit	Average Depth (cm)	Area (ha)	Soils	Volume (m ³)
1	0-30	13.4	MCL, MZCL	40200
2,3,4	0-30	30.5	HCL,HZCL	91500 131700
		Subsc	oil	
2 upper	30-50	24.4	С	48800
2 lower	50-120	24.4	LMS	170800
3	30-120	2.5	C,Ptyl	22500
4	30-120	3.6	С	32400
				274500



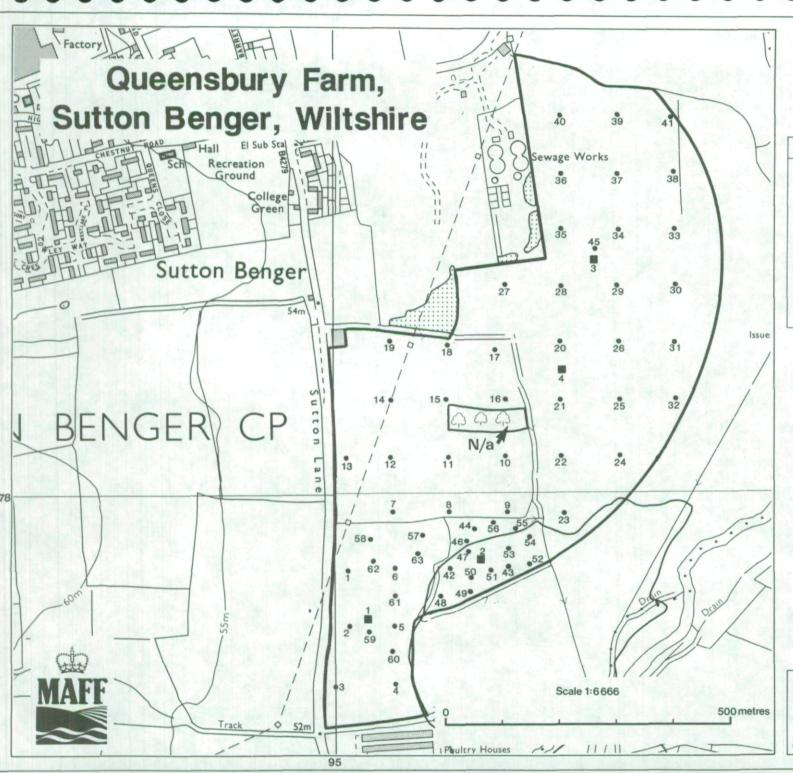
The information is accurate at the base map scale but any enlargement would be misleading.

Reproduction in whole or in part by any means is prohibited without the prior permission of M.A.F.F.


Surveyed by the Resource Planning Group July 1990. Map produced by the Cartographic Unit, Farm and Countryside Service, M.A.F.F., Bristol. Ref.no. 61/90

Based upon the 1983 Ordnance Survey 1:10 000 map with the permission of The Controller of Her Majesty's Stationery Office, Crown Copyright Reserved.

© Crown Copyright Reserved 1990



Ministry of Agriculture, Fisheries and Food Agricultural Land Classification





The information is accurate at the base map scale but any enlargement would be misleading.

Reproduction in whole or in part by any means is prohibited without the prior permission of M.A.F.F.

Surveyed by the Resource Planning Group July 1990. Map produced by the Cartographic Unit, Farm and Countryside Service, M.A.F.F, Bristol. Ref.no. 61/90

Based upon the 1983 Ordnance Survey 1:10 000 map with the permission of The Controller of Her Majesty's Stationery Office, Crown Copyright Reserved.

© Crown Copyright Reserved 1990