



Agricultural Land Classification Chester L.P., Parson's Lane & West of Countess of Chester Hospital

Legend			
		Quality	Area (ha)
Grade 1	*	Excellent	Nil
Grade 2	*	Very Good	Nil
Grade 3a		Good	1.5
Grade 3b		Moderate	5.5
Grade 4	*	Poor	Nil
Grade 5		Very Poor	Nil
		Agricultural land not surveyed	Nil
		Other land	6.7
		Boundary of survey area	
Total agricultural land area		7.0	
	[≉] Not pres	Total survey area	13.7

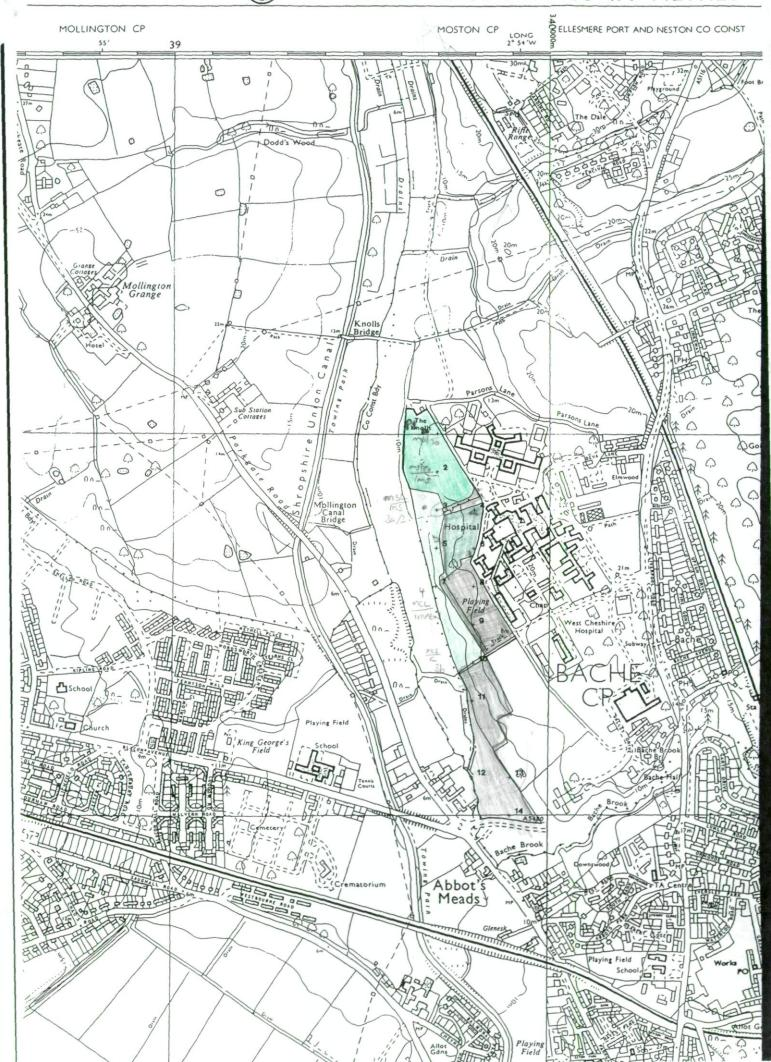
Further details contained in MAFF (1988) Agricultural Land Classification of England and Wales - Revised guidelines and criteria for grading the quality of agricultural land, MAFF (publications), London SE99 7TP. The information is accurate at base map scale but any enlargement would be misleading. Reproduction in whole or in part by any means is prohibited without the prior permission of MAFF.

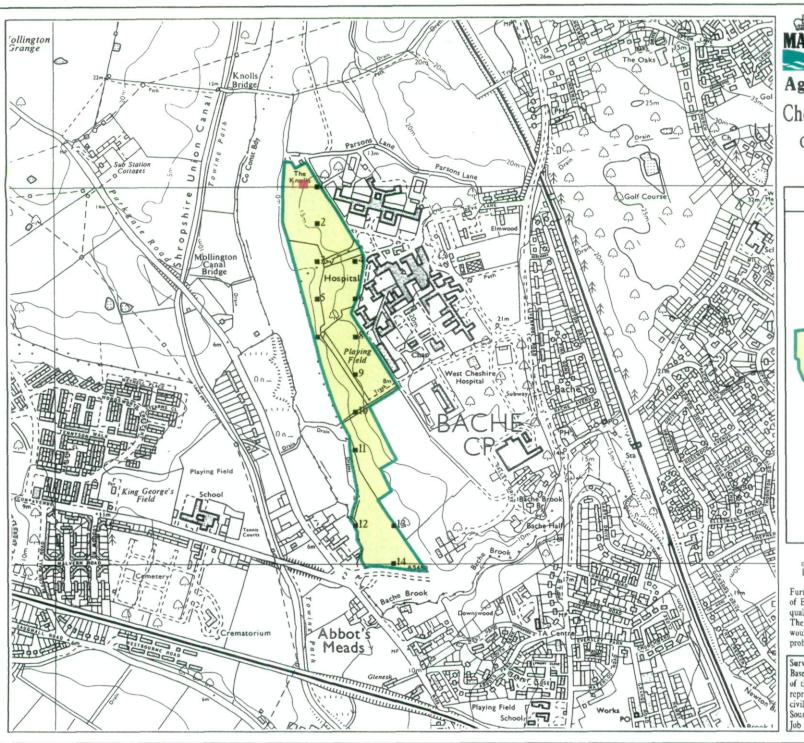
Surveyed and drawn by FRCA, Wolverhampton.
Based on the 1990 Ordnance Survey 1:10000 map with the permission of the Controller of Her Majesty's Stationery Office. Unauthorised reproduction infringes Crown Copyright and may lead to prosecution or civil proceedings.

MAFF Licence No: GD272361 civil proceedings.
Source map(s) : SJ36NF.

Job reference no: 032/97

© Crown Copyright Reserved 1997







Agricultural Land Classification

Chester L.P., Parson's Lane & West of Countess of Chester Hospital


Sample Point Map

Legend

- Location of soil pit
- Location of auger sample point



Boundary of survey area



Further details contained in MAFF (1988) Agricultural Land Classification of England and Wales - Revised guidelines and criteria for grading the quality of agricultural land, MAFF (publications), London SE99 7TP. The information is accurate at base map scale but any enlargement would be misleading. Reproduction in whole or in part by any means is prohibited without the prior permission of MAFF.

Surveyed and drawn by FRCA, Wolverhampton.

Based on the 1990 Ordnance Survey 1:10000 map with the permission of the Controller of Her Majesty's Stationery Office. Unauthorised reproduction infringes Crown Copyright and may lead to prosecution or civil proceedings.

MAFF Licence No: GD272361

Source map(s) : SJ36NF.

Job reference no: 032/97

© Crown Copyright Reserved 1997