



## **Agricultural Land Classification** Hill and Moor Landfill Pershore Airfield

	L	egend	
		Quality	Area (ha)
Grade 1		Excellent	nil
Grade 2	*	Very Good	nil
Grade 3a	EV NE	Good	50.1
Grade 3b		Moderate	28.8
Grade 4	*	Poor	nil
Grade 5	442	Very Poor	nil
		Agricultural land not surveyed	nil
		Other land	50.1
		Boundary of survey area	
	Total agr	ricultural land area	78.9
	* Not prese	Total survey area	129.0

0 100 200 200 400 500 600 700	0	100	200	300	400	500	600	700	800
-------------------------------	---	-----	-----	-----	-----	-----	-----	-----	-----

Further details contained in MAFF (1988) Agricultural Land Classification of England and Wales - Revised guidelines and criteria for grading the quality of agricultural land. MAFF(Publications), London SE99 7TP.

The information is accurate at the base map scale but any enlargement would be

Reproduction in whole or in part by any means is prohibited without the prior

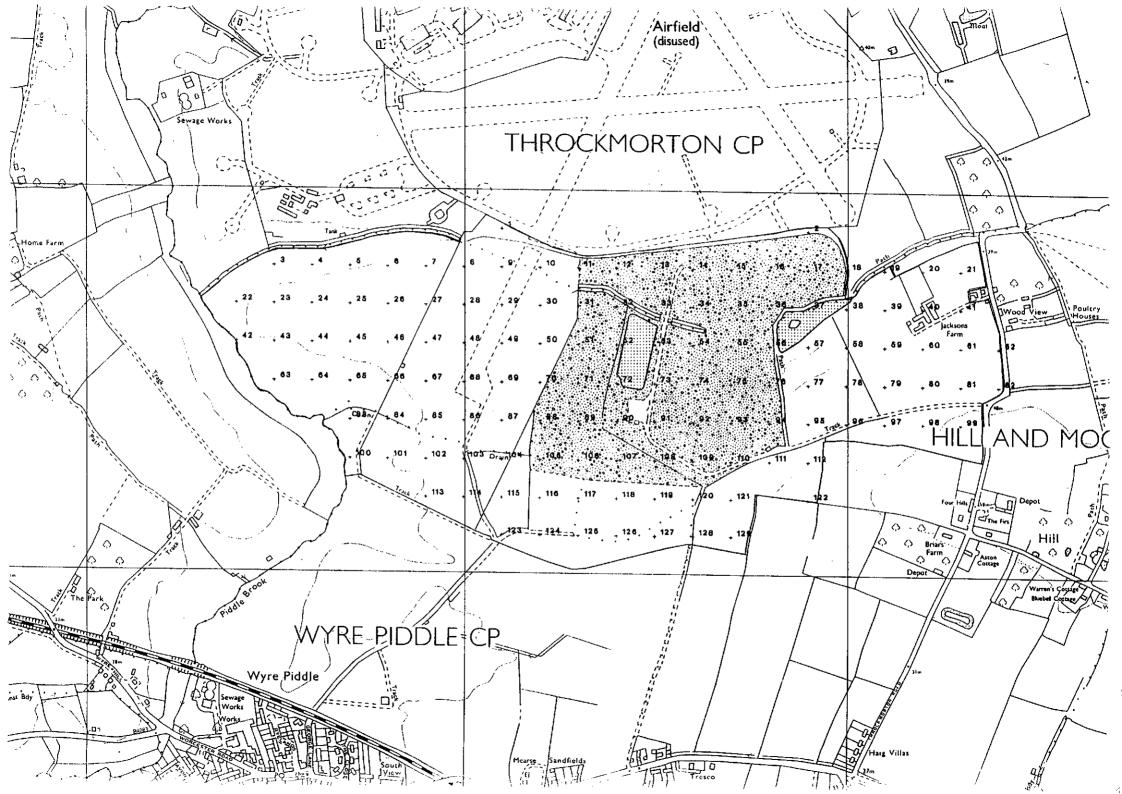
Surveyed and drawn by the Resource Planning Team, ADAS Statutory Unit,

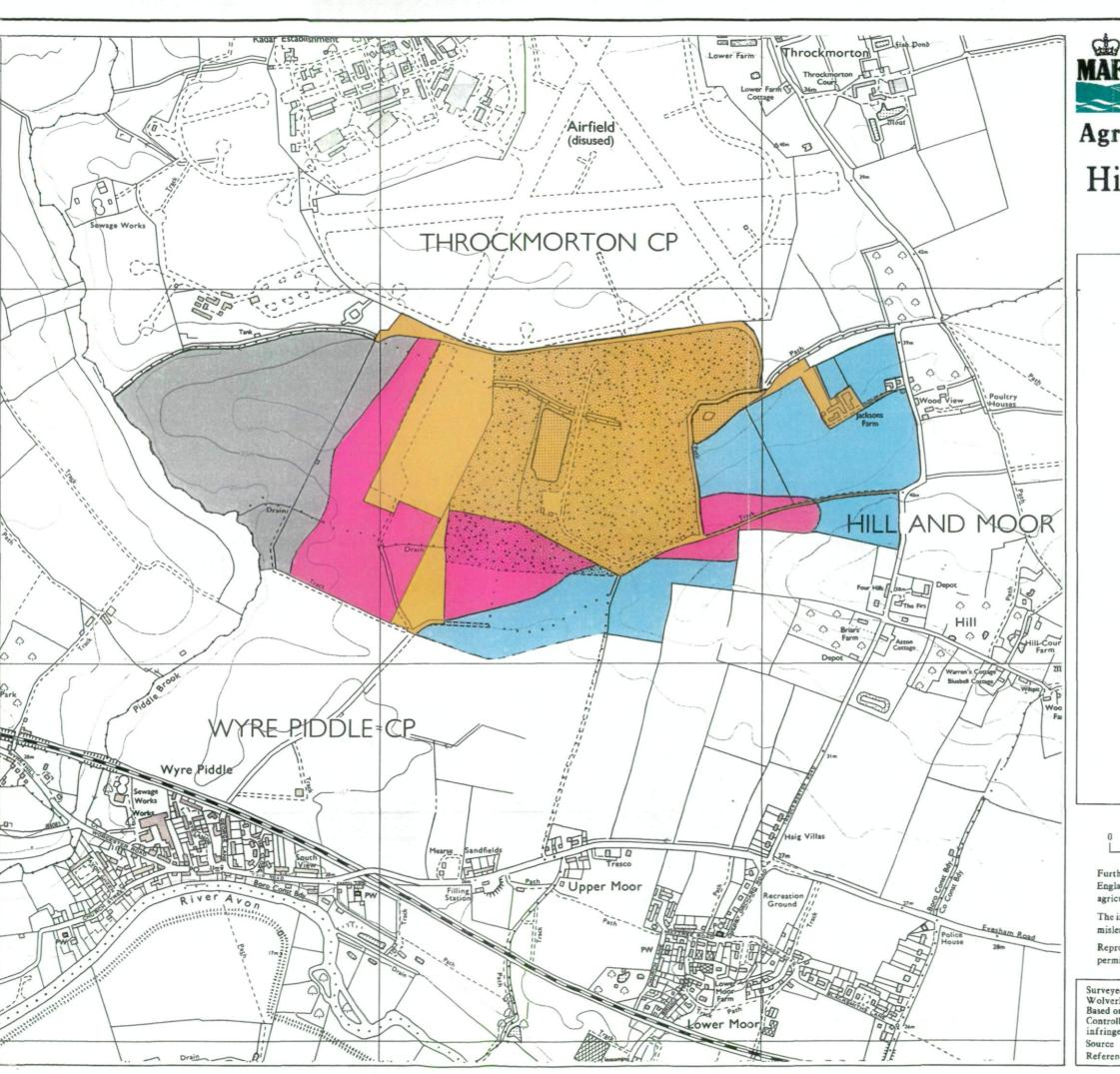
Wolverhampton.

Based on the 1992 Ordnance Survey 1:10.000 map with the permission of the Controller of Her Majesty's Stationery Office. Unauthorised reproduction infringes Crown copyright and may lead to prosecution or civil proceedings.

Source Map(s): SO94NE MAFF Licence No: GD272361

© Crown Copyright Reserved 1995





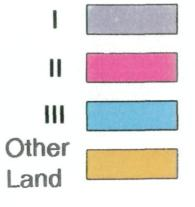



## **Agricultural Land Classification** Hill and Moor Landfill

# Pershore Airfield

### **SOIL RESOURCE MAP**

#### **SOIL UNITS**





Further details contained in MAFF (1988) Agricultural Land Classification of England and Wales - Revised guidelines and criteria for grading the quality of agricultural land. MAFF (Publications), London SE99 7TP.

The information is accurate at the base map scale but any enlargement would be

Reproduction in whole or in part by any means is prohibited without the prior permission of MAFF.

Surveyed and drawn by the Resource Planning Team, ADAS Statutory Unit, Wolverhampton.

Based on the 1992 Ordnance Survey 1:10,000 map with the permission of the Controller of Her Majesty's Stationery Office. Unauthorised reproduction infringes Crown copyright and may lead to prosecution or civil proceedings. Source Map(s): SO94NE MAFF Licence No: GD272361

Reference no: 091/95

© Crown Copyright Reserved 1995