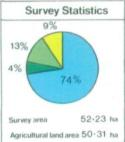


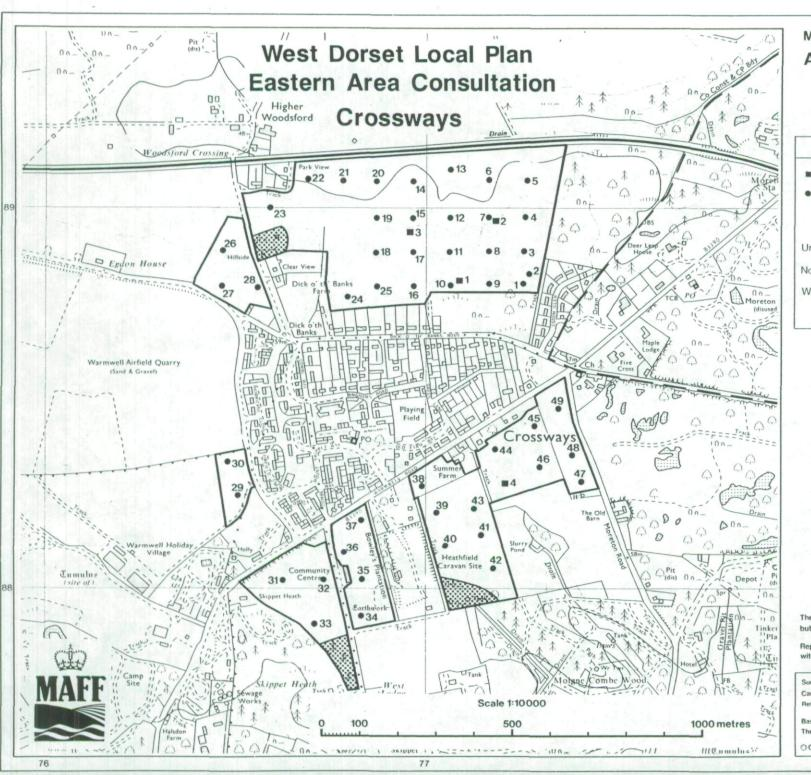
Ministry of Agriculture, Fisheries and Food **Agricultural Land Classification**






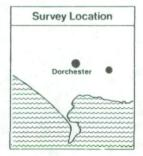
Cartographic Unit, Farm and Countryside Service. M.A.F.F., Bristol.

Based upon the 1983 Ordnance Survey 1:10 000 map with the permission of The Controller of Her Majesty's Stationery Office, Crown Copyright Reserved.



Ministry of Agriculture, Fisheries and Food Agricultural Land Classification





The information is accurate at the base map scale but any enlargement would be misleading.

Reproduction in whole or in part by any means is prohibited without the prior permission of M.A.F.F.

Surveyed by the Resource Planning Group Oct 1989. Map produced by the Cartographic Unit, Farm and Countryside Service. M.A.F.F. Bristol. Ref.no. 112/89

Based upon the 1983 Ordnance Survey 1:10 000 map with the permission of The Controller of Her Majesty's Stationery Office. Crown Copyright Reserved.

O Crown Copyright Reserved 1990