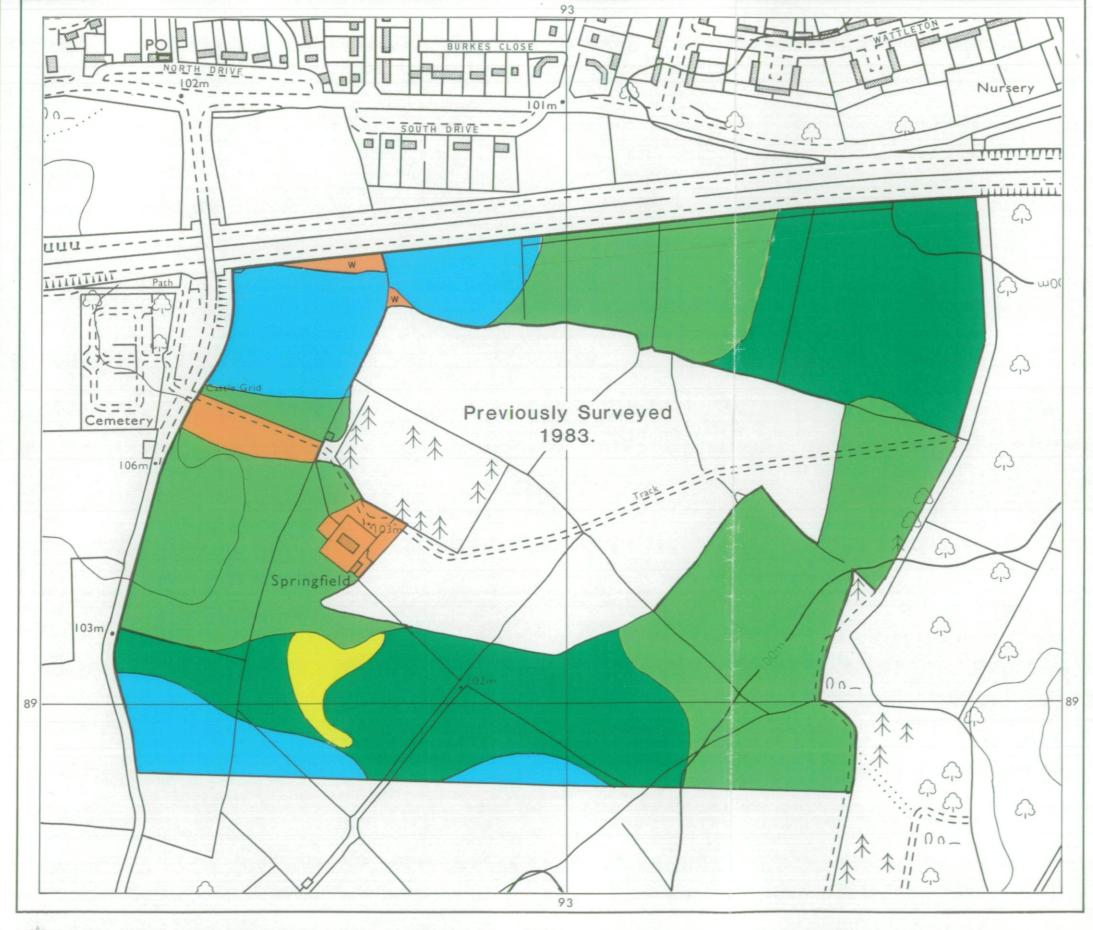

Springfield Farm, Beaconsfield, Bucks.



Agricultural Land Classification



Total area of agricultural land surveyed 48.3 ha

Agricultural buildings Woodland Not surveyed

NON-AGRICULTURAL LAND

Not present

W

Not present

Not present

Land predominantly in urban use Land in non-agricultural use

Total area of site 50.2ha

For further information consult "Agricultural Land Classification of England and Wales (Revised guidelines and criteria for grading the quality of agricultural land)", M.A.F.F., 1988.

SOURCE MAPS **SU 98 NW**

SCALE 1:5000

300

400

100



© Crown Copyright reserved 1991

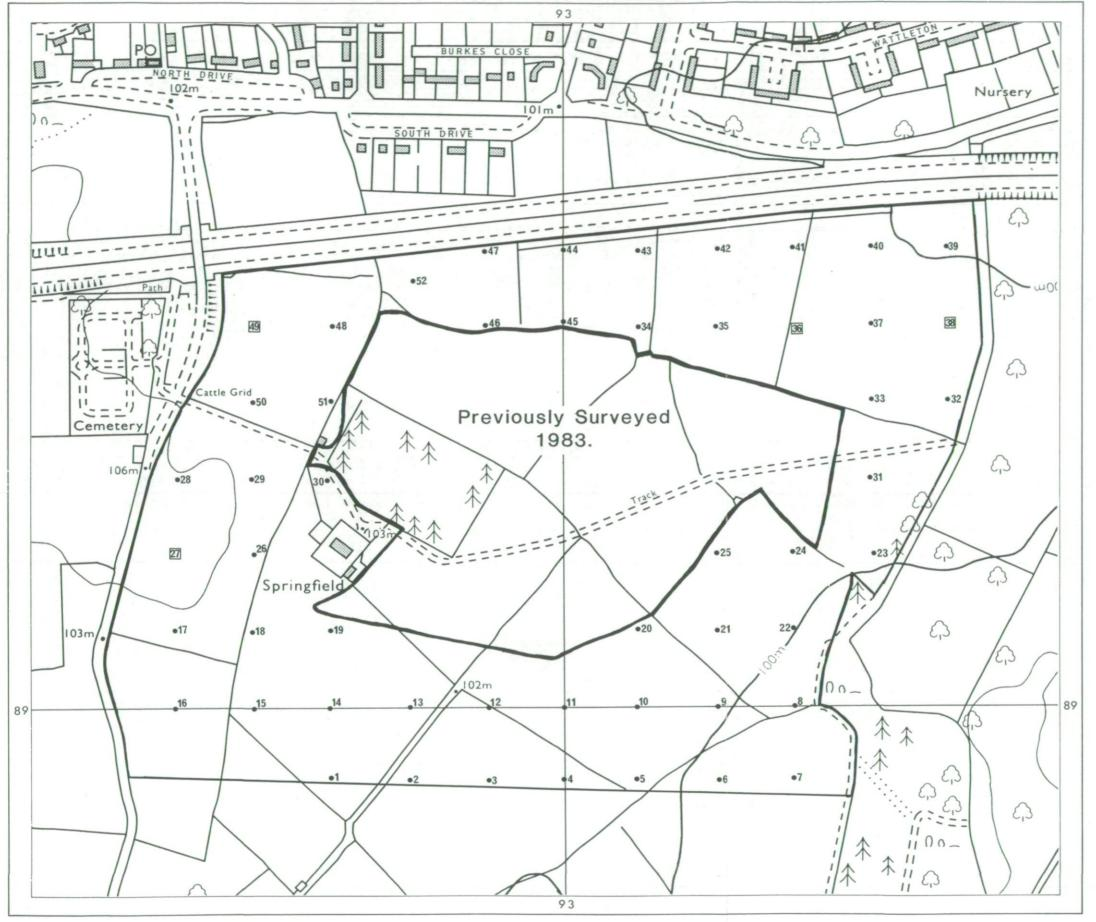
Surveyed by the Resource Planning Group 10/90 Map compiled and produced by the Cartographic Unit, Farm and Countryside Service, South East Region, Reading. Reference no. 0302/029/90

Ordnance Survey information reproduced with the sanction of the Controller, H.M.S.O.

Reproduction of this map in whole or in part is prohibited without the prior permission of M.A.F.F.

This map is accurate only at the scale shown.

Springfield Farm, Beaconsfield, Bucks.



Location of Auger Borings

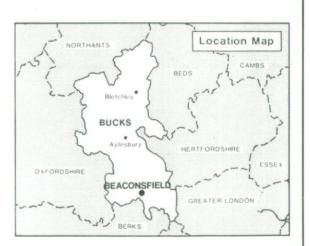
S Auger boring

2 Profile pit

Surveyed by the Resource Planning Group 10/90
Map compiled and produced by the Cartographic Unit,
Farm and Countryside Service, South East Region, Reading.

Reference no. 0302/029/90

SU 98 NW



Ordnance Survey information reproduced with the sanction of the Controller, H.M.S.O.

Reproduction of this map in whole or in part is prohibited without the prior permission of M.A.F.F.

This map is accurate only at the scale shown.



SCALE 1 5 000
100 0 100 200 300 400 500
Metres