

Ministry of Agriculture, Fisheries and Food Agricultural Land Classification

| Agricultural Land | | | | | |
|-----------------------|---|---------------------------|-------------------------|--|--|
| ALC grade | | Agricultural land quality | Degree of limitation | | |
| Grade 1 | * | Excellent | None or very minor | | |
| Grade 2 | * | Very good | Minor | | |
| Grade 3a | | Good | Moderate | | |
| Grade 3b | | Moderate | Moderate to severe | | |
| Grade 4 | * | Poor | Severe | | |
| Grade 5 | * | Very poor | Very severe | | |
| Other Land Categories | | | | | |

Other Land Categories

Urban Agricultural buildings

Non - agricultural Open water

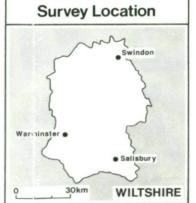
*W Not surveyed

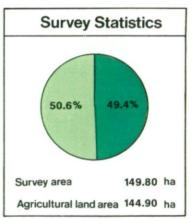
* Grade/Category not present within survey area

Further details contained in revised Agricultural Land Classification, M.A.F.F. 1988.

■ 1-7 Location of soil pits

Woodland





*

*

*

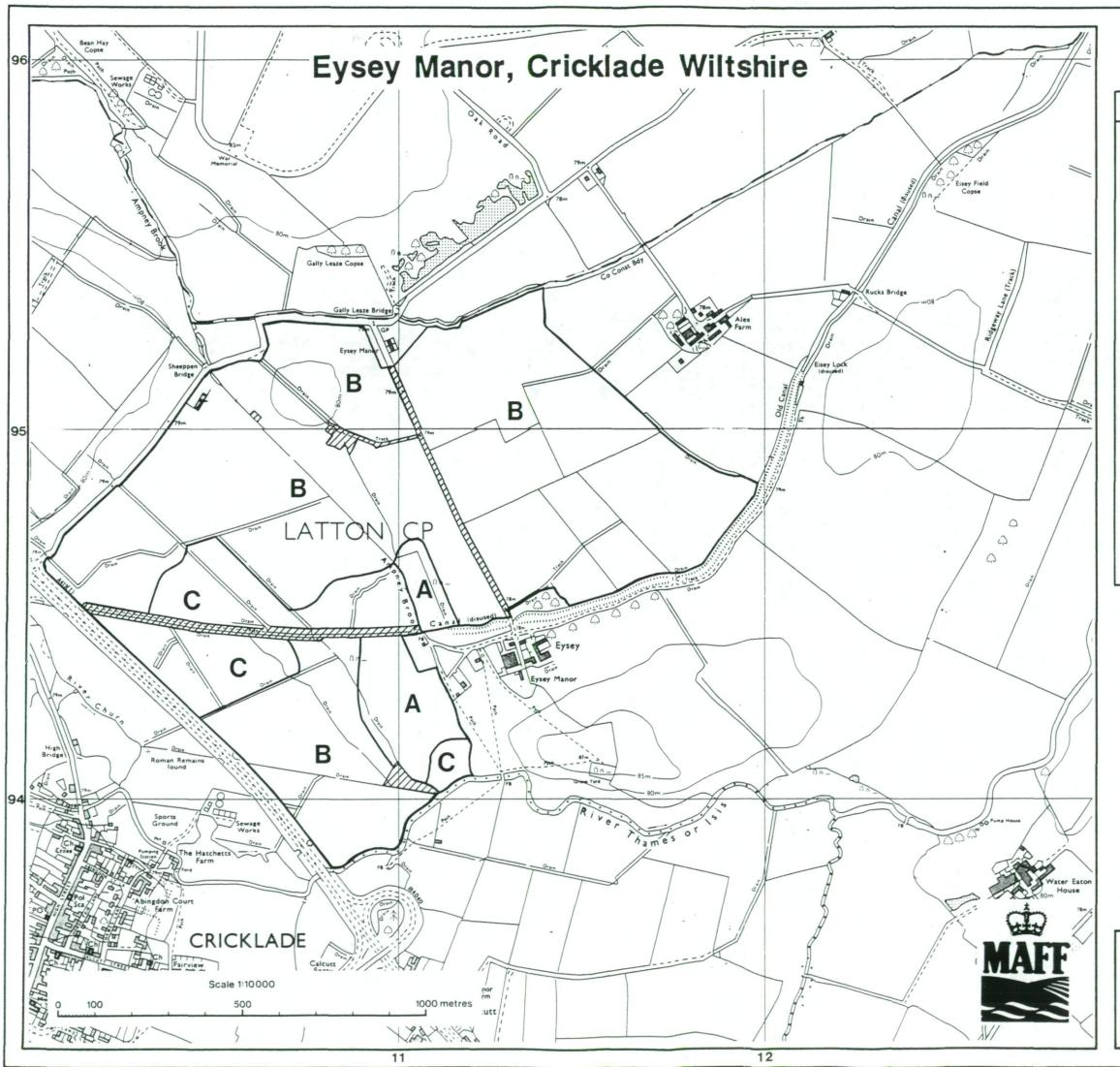
The information is accurate at the base map scale but any enlargement would be misleading.

Reproduction in whole or in part by any means is prohibited without the prior permission of M.A.F.F.

Surveyed by the Resource Planning Group March 1992 Map produced by the Cartographic Unit, Farm and Countryside Service, M.A.F.F, Bristol. Ref. III. 22/92

Based upon the 1979 Ordnance Survey 1:10 000 map with the permission of The Controller of Her Majesty's Stationery Office, Crown Copyright Reserved.

© Crown Copyright Reserved 1992



Ministry of Agriculture, Fisheries and Food Soil Resources - Topsoil

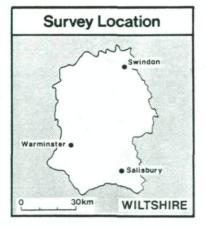
| Materials and Volumes | | | | |
|-----------------------|--------------------------|--------------|----------------|--|
| Map Unit | Average Depth (cm) | Area (ha) | Volume (m³) | |
| Α | 22 | 9.39 | 20658 | |
| В | 30 | 117.15 | 351450 | |
| С | 22 | 18.46 | 40612 | |
| Total | | 145.00 | 412720 | |
| The te | xture at A | is MCL | | |
| | | | | |



Urban/Non Agricultural

The texture at B is HCL

The texture at C is C



The information is accurate at the base map scale but any enlargement would be misleading.

Reproduction in whole or in part by any means is prohibited without the prior permission of M.A.F.F.

Surveyed by the Resource Planning Group March 1992 Map produced by the Cartographic Unit, Farm and Countryside Service, M.A.F.F, Bristol. Ref.no. 22/92

Based upon the 1979 Ordnance Survey 1:10 000 map with the permission of The Controller of Her Majesty's Stationery Office, Crown Copyright Reserved.

© Crown Copyright Reserved 1992

