





Agricultural Land Classification

Backwell

Legend			
		Quality	Area (ha)
Grade 1		Excellent	14.8
Grade 2		Very Good	83.3
Grade 3a		Good	115.6
Grade 3b		Moderate	35.3
Grade 4	*	Poor	0.0
Grade 5		Very Poor	1.7
		Agricultural land not surveyed	68.7
		Other land	106.9
		Boundary of survey area	
	Total agricultural land are		319.4
	* Not pre	Total survey area	426.3

Further details contained in MAFF (1988) Agricultural Land Classification of England and Wales - Revised guidelines and criteria for grading the quality of agricultural land. MAFF (Publications), London SE99 7TP.

The information is accurate at the base map scale but any enlargement would be

Reproduction in whole or in part by any means is prohibited without the prior permission of MAFF.

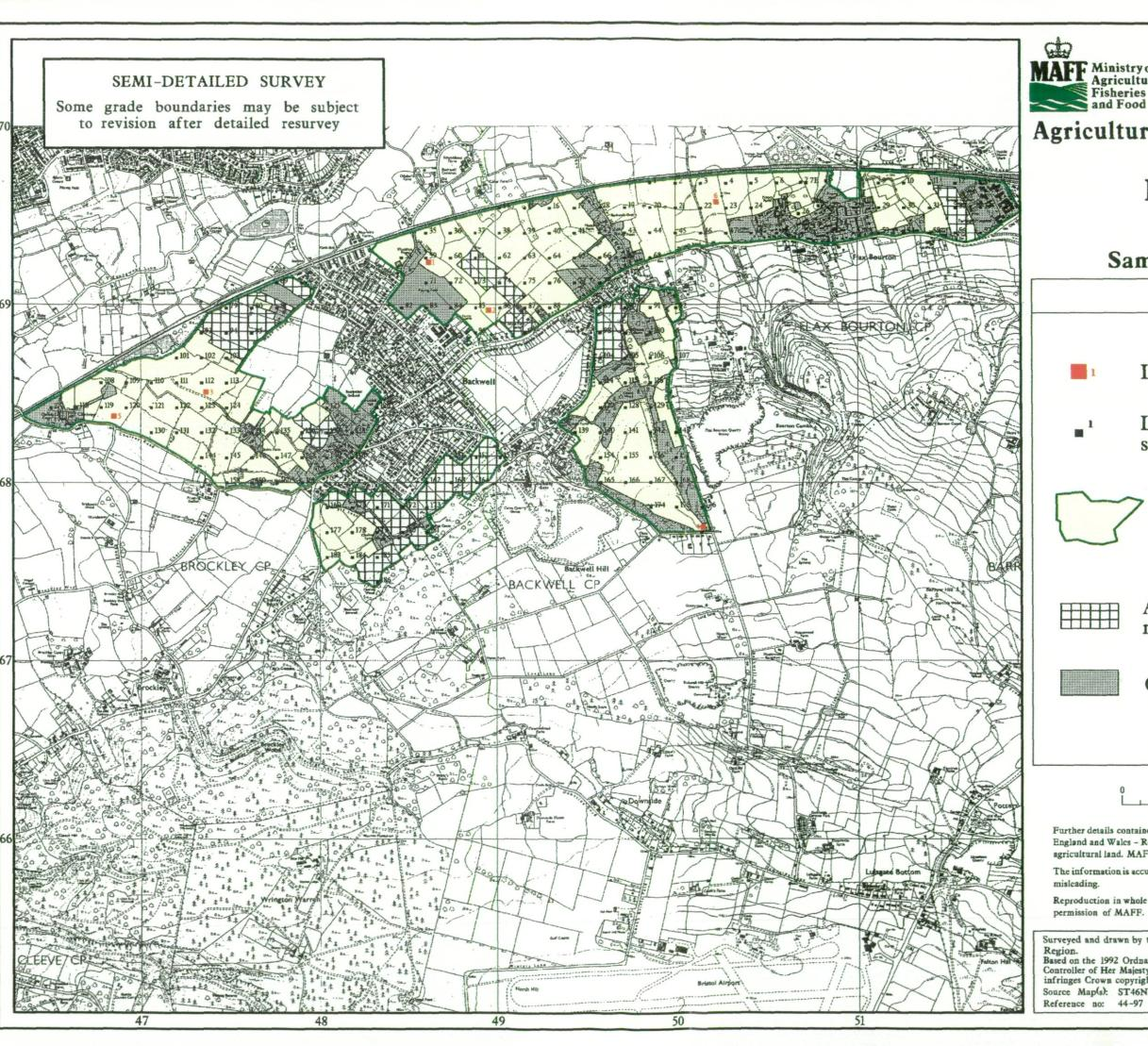
Surveyed and drawn by the Resource Planning Team, FRCA Western

Region.

Based on the 1992 Ordnance Survey 1:10,000 map with the permission of the Controller of Her Majesty's Stationery Office. Unauthorised reproduction infringes Crown copyright and may lead to prosecution or civil proceedings. Source Map(s): ST46NE,ST56NW MAFF Licence No: GD272 MAFF Licence No: GD272361

Reference no: 44-97

© Crown Copyright Reserved 1997







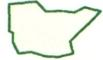
Agricultural Land Classification

Backwell

Sample Point Map

Legend


- Location of soil pit
- Location of auger sample point



Boundary of survey area

Agricultural land not surveyed





Further details contained in MAFF (1988) Agricultural Land Classification of England and Wales - Revised guidelines and criteria for grading the quality of agricultural land. MAFF (Publications), London SE99 7TP.

The information is accurate at the base map scale but any enlargement would be

Reproduction in whole or in part by any means is prohibited without the prior

Surveyed and drawn by the Resource Planning Team, FRCA Western

Based on the 1992 Ordnance Survey 1:10,000 map with the permission of the Controller of Her Majesty's Stationery Office. Unauthorised reproduction infringes Crown copyright and may lead to prosecution or civil proceedings. Source Map(s): ST46NE,ST56NW MAFF Licence No: GD272

MAFF Licence No: GD272361 © Crown Copyright Reserved 1997