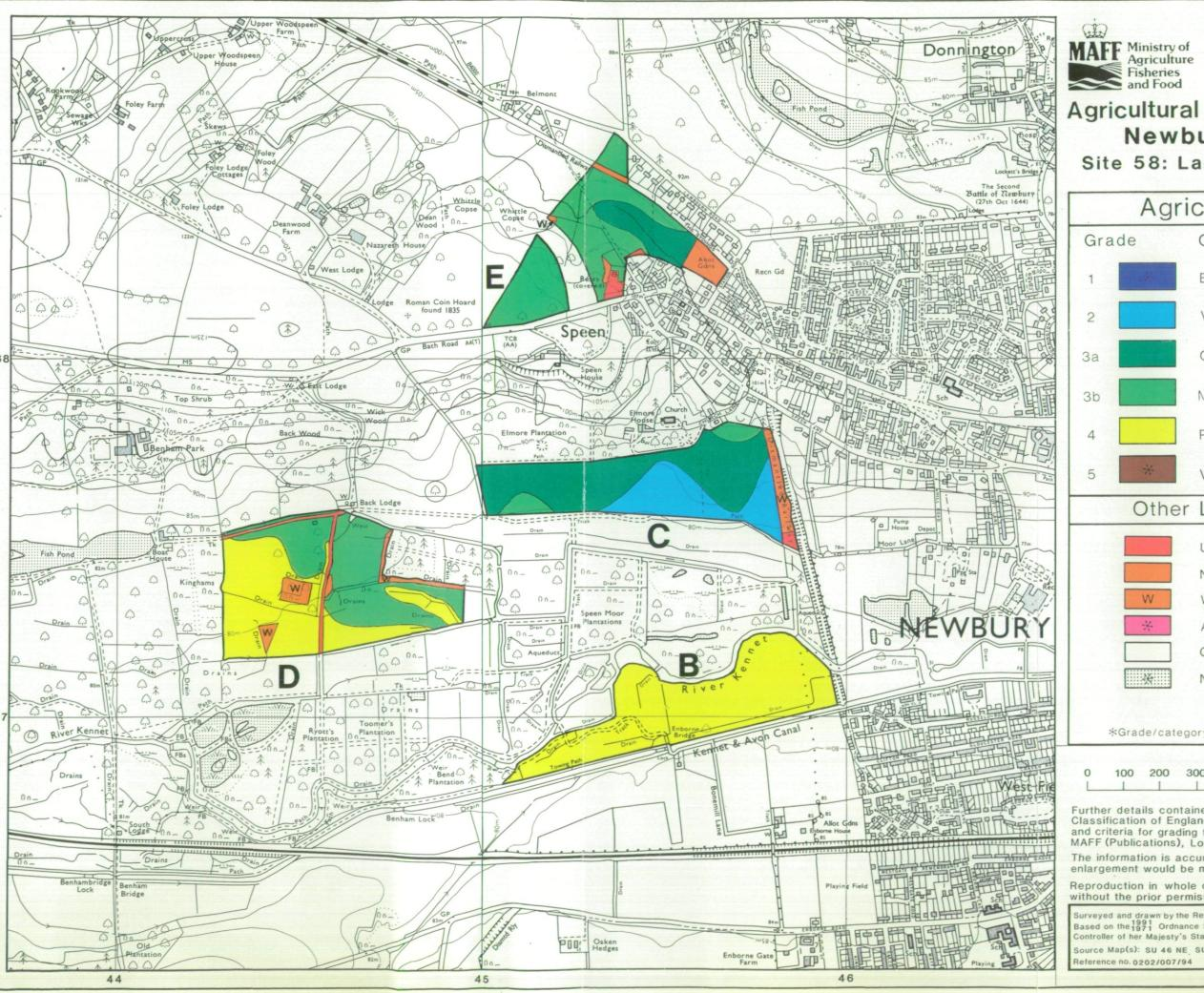




Agricultural Land Classification

Newbury Local Plan Site 58: Land West of Newbury Map 1

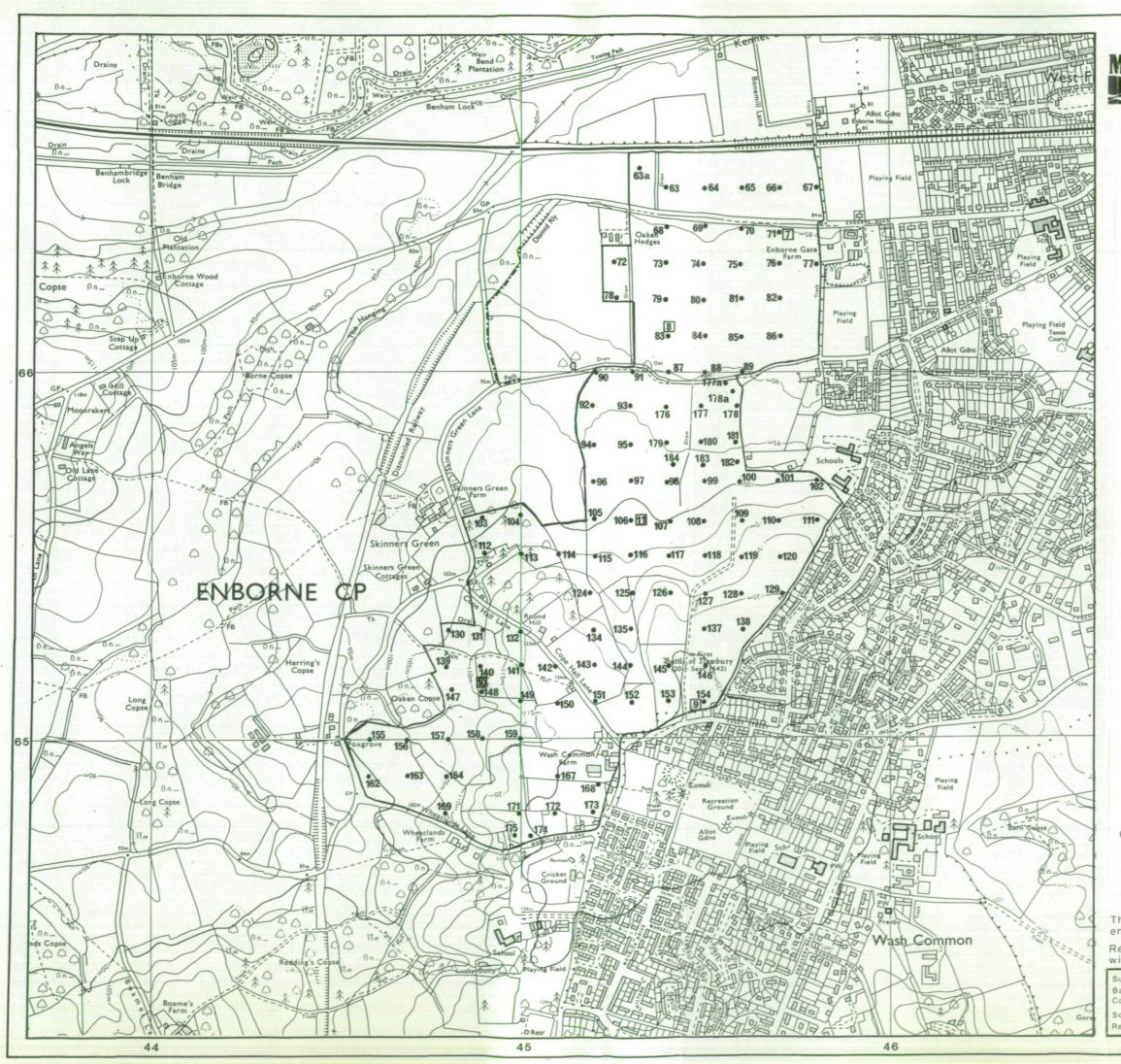
Δ		
Agri	cultural La	nd
Grade	Quality	Area(ha)
1 *	Excellent	nil
2	Very Good	21.4
За	Good	20.4
3b	Moderate	68.4
4	Poor	3.5
5 *	Very Poor	nil
Other	Land Catego	ories
	Urban	Area (ha) 3.3
	Non-Agricultural	1.4
W	Woodland	0.9
	Agricultural Buildin	gs 0.6
*	Open Water	nil
*	Not Surveyed	nil
*Grade/cateo	Total agricultural Total su ory not present within s	rvey area 119.9
	Scale 1:10,000	
0 100 200 30 	00 400 500 600 	700 800 900
assification of Engla d criteria for grading AFF (Publications), L	ned in MAFF (1988) Ag and and Wales - Revise g the quality of agricultu ondon SE99 7TP. curate at the base map	d guidelines ral land.
largement would be production in whole	misleading. e or part by any means	
	Resource Planning Team, ADAS e Survey 10,000 map with the	
urce Map(s): SU 46 NW ference no. 0202/007/94	SU 46 NE SU 46 SW SU 46 SI EL/00297 & Crown Co	E opyright Reserved 1994



Agricultural Land Classification Newbury Local Plan

Site 58: Land West of Newbury Map 2

Agri	cultural La	nd
Grade	Quality	Area(ha)
1 *	Excellent	riil
2	Very Good	4.9
a	Good	11.6
3b	Moderate	18.3
4	Poor	24.8
5 *	Very Poor	nil
Other	Land Catego	ories
	Urban	Area (ha) 1.1
	Non-Agricultural	1.1
W	Woodland	2.3
*	Agricultural Buildin	gs nil
	Open Water	
	Not Surveyed	nil
*Grade/categ	Total agricultural Total su ory not present within s	rvey area 64.1
	Scale 1:10,000	
0 100 200 3 		700 800 900
ssification of Engl criteria for gradin FF (Publications),	ined in MAFF (1988) Ag and and Wales - Revise g the quality of agricultu London SE99 7TP. curate at the base map	d guidelines ral land.
argement would be	e misleading. e or part by any means	
veyed and drawn by the	Resource Planning Team, ADAS ce Survey 10,000 map with the	Statutory Unit, Guildford. permission of the
urce Map(s): SU 46 NE erence no. 0202/007/94		opyright Reserved 1994





Location of Auger Borings

Newbury Local Plan Site 58: Land West of Newbury Map 1

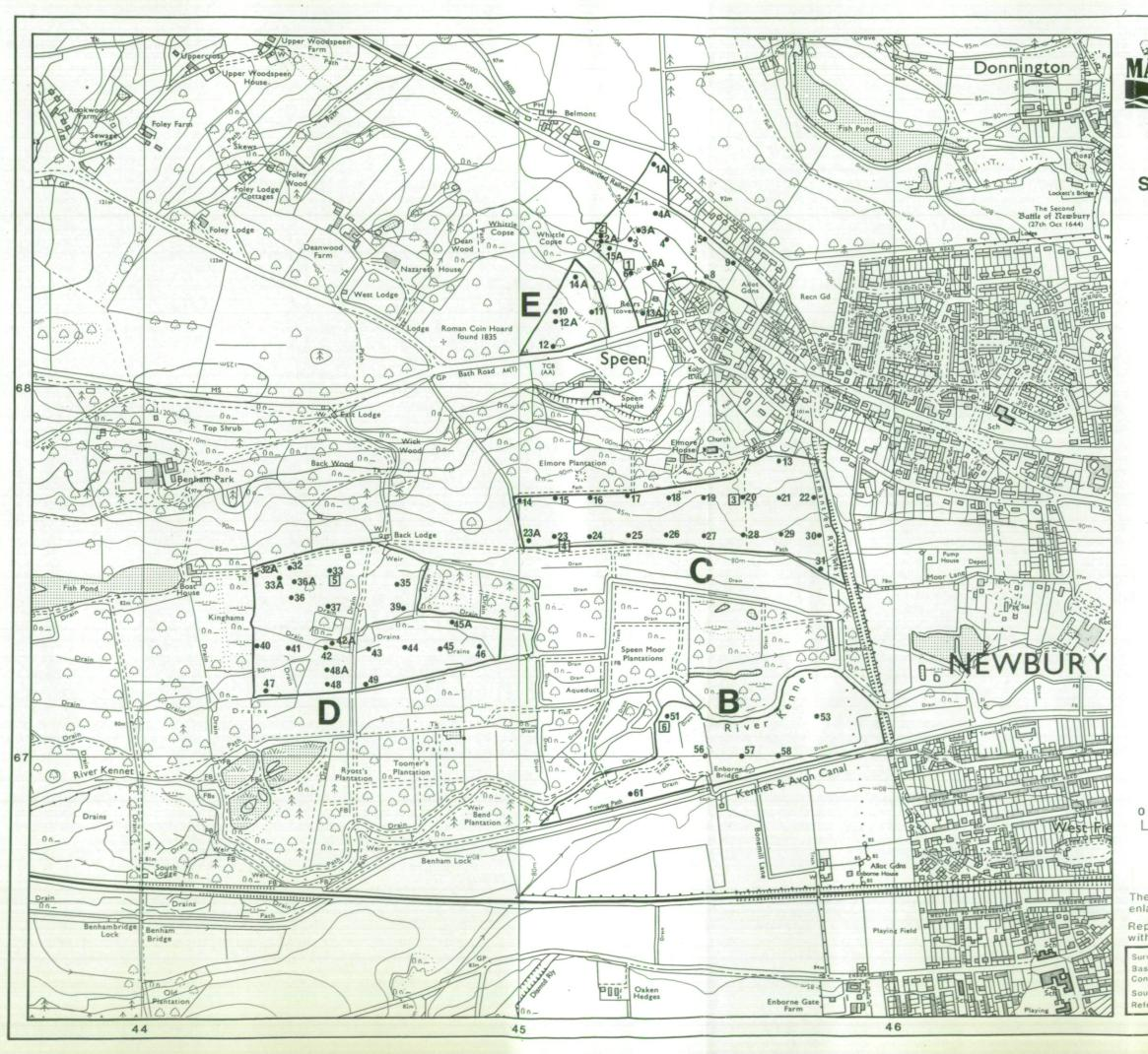
Auger boring

Profile pit

2

•5

	Scale 1:10,000								
0	100 	200	300	400	500 	600	700	800	900
									Metres
he i	informat	tion is	accurat	e at	the bas	se map	scale	but an	IV
			be misl				Sec. 1		.,
			hole or p ermissio				s is pro	phibited	I
ased	on the 19	971 Ord	the Resource nance Surv y's Station	vey 1	0.000 ma				
ourc	e Map(s)	SU 46 M	W SU 46	NE S	SU 46 SW	SU 46	SE		
efere	ence no. 0	202/007	/94 EL/00	297	(Crown	Copyright	Reserve	d 1994





Location of Auger Borings Newbury Local Plan Site 58: Land West of Newbury Map 2

Auger boring

2

• 5

Profile pit

				Scale 1	:10,000				
	100 	200 	300	400 	500	600 	700 	800	900
									Metre
	ibrmai	tion in		to at 1	the here				
				sleadir	the bas	se map	scale	but a	ny
					MAFF.		s is pro	phibite	d
ed	on the 19	991 071 Ord	nance Si		inning Te ,000 ma fice.				
rce	Map(s)	SU 46	NE SU 4	6 NW					
ere	nce no. O	202/007	7/94	EL 02/0	297 0	Crown	Copyrigh	t Reserv	ed 1994