



Agricultural Land Classification Knotwood Farm & Furtho Pit,

Old Stratford, Northants.

Legend					
		Quality	Area (ha)		
Grade 1	*	Excellent	Nil		
Grade 2		Very Good	5.5		
Grade 3a		Good	9.6		
Grade 3b		Moderate	32.2		
Grade 4		Poor	7.8		
Grade 5	*	Very Poor	Nil		
		Agricultural land not surveyed	Nil		
		Other land	3.1		
		Boundary of survey area			
Total agricultural land area			58.2		
	* Not pres	Total survey area	55.1		

		Scal	le - 1:10,000			
0	100	200	300	400 L	500	600
						Metres

Further details contained in MAFF (1988) Agricultural Land Classification of England and Wales - Revised guidelines and criteria for grading the quality of agricultural land. Maff (publications), London SE99 7TP. The information is accurate at base map scale but any enlargement would be misleading.

Reproduction in whole or in part by any means is prohibited without the prior permission of MAFF.

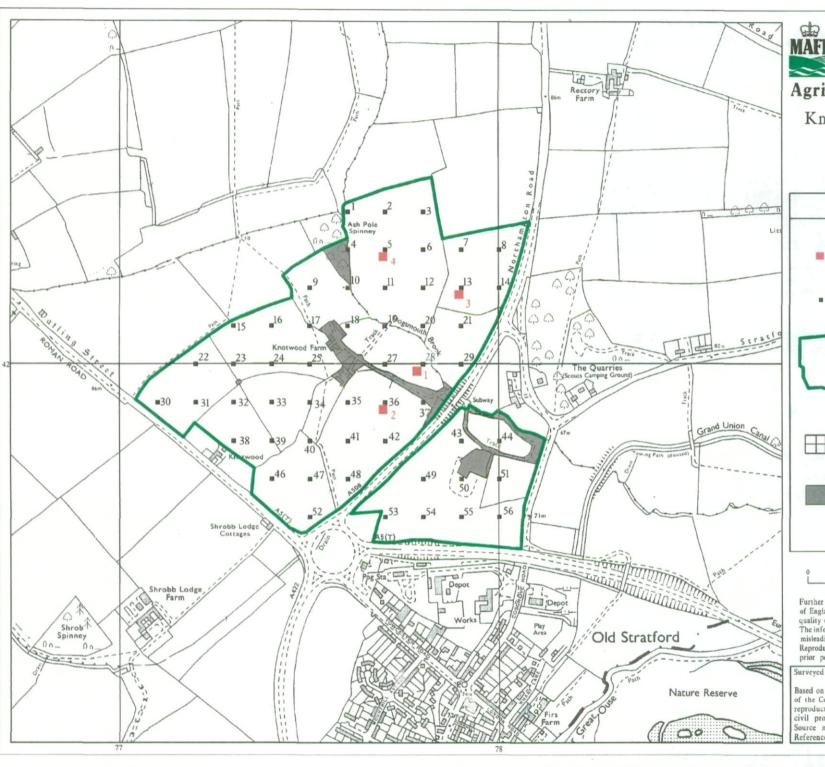
Surveyed and drawn by the Resource Planning Team, FRCA, Cambridge

Based on the 1995 Ordnance Survey 1:10 000 map with the permission of the Controller of Her Majesty's Stationery Office. Unauthorised reproduction infringes Crown copyright and may lead to prosecution or civil proceedings.

MAFF Licence No: GD272361

Source map(s): SP74SE Reference no: 074/98

© Crown Copyright Reserved 1998

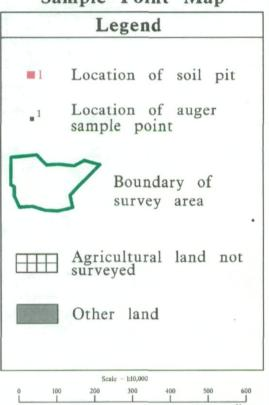




Agricultural Land Classification

Knottwood Farm & Furtho Pit, Old Stratford, Northants.

Sample Point Map



Further details contained in MAFF (1988) Agricultural Land Classification of England and Wales - Revised guidelines and criteria for grading the quality of agricultural land. Maff (publications), London SE99 7TP. The information is accurate at base map scale but any enlargement would be misleading.

Reproduction in whole or in part by any means is prohibited without the prior permission of MAFF.

Surveyed and drawn by the Resource Planning Team, FRCA, Cambridge.

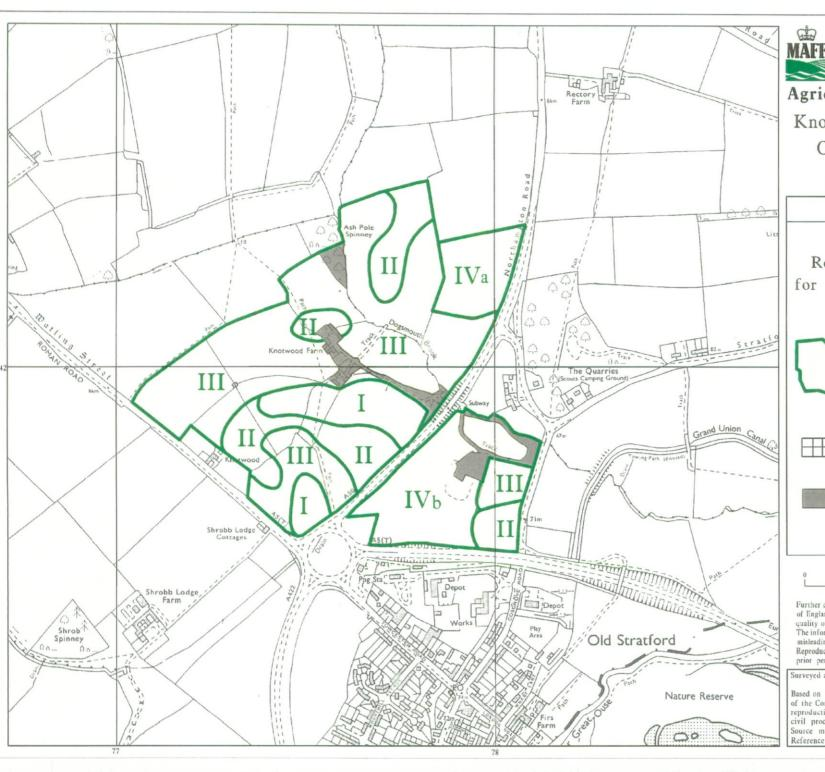
Based on the 1995 Ordnance Survey Ltl0 000 map with the permission of the Controller of Her Majesty's Stationery Office. Unauthorised reproduction infringes Crown copyright and may lead to prosecution or civil proceedings.

MAFF Licence No: GD272361

Source map(s): SP74SE

Reference no: 074 /98

© Crown Copyright Reserved 1997.





Agricultural Land Classification Knotwood Farm & Furtho Pit, Old Stratford, Northants.

Soil Resources Map

Legend

Refer to separate schedule for details of soil map units



Boundary of survey area





		Scale	- 1:10,000			
0	100	200	300	400	500	600
						Metre

Further details contained in MAFF (1988) Agricultural Land Classification of England and Wales - Revised guidelines and criteria for grading the quality of agricultural land. Malf (publications), London SE99 7TP. The information is accurate at base map scale but any enlargement would be misleading.

Reproduction in whole or in part by any means is prohibited without the prior permission of MAFF.

Surveyed and drawn by the Resource Planning Team, FRCA, Cambridge.

Based on the 1995 Ordnance Survey 1:10 000 map with the permission of the Controller of Her Majesty's Stationery Office. Unauthorised reproduction infringes Crown copyright and may lead to prosecution or civil proceedings.

MAFF Licence No: GD272361
Source map(s): SP74SE

Source map(s): SP/4SE Reference no: 074/98

© Crown Copyright Reserved 1997