





## St Austell Local Plan Southern Distributor Road

Agricultural Land Classification Grades - Post 1988

Grade 1

Grade 2

Grade 3a

Grade 3b

Grade 5
Not Surveyed
Other

Grade 4

Government Offices (c) Ordnance Survey



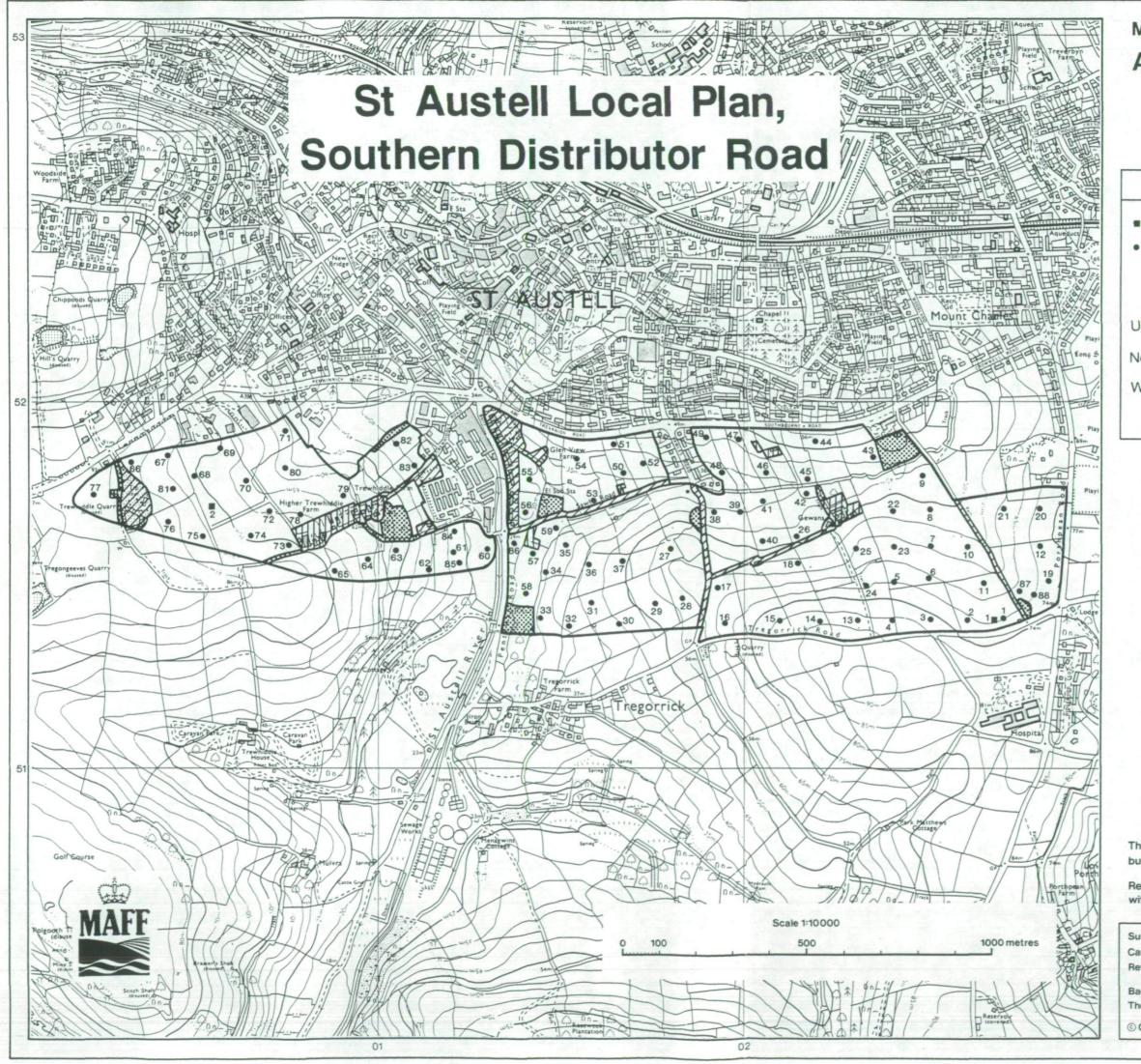
The information is accurate at the base map scale but any enlargement would be misleading

Dof no 179/90


Reproduced from the Ordnance Survey 1:10,000 scale mapping with the permission of the Controller of Her Majesty's Stationery Office (c) Crown Copyright.

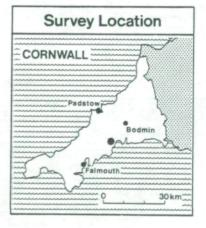
Unauthorised reproduction infringes Crown Copyright and may lead to prosecution or civil proceedings. DEFRA Licence No: GD272361

Map Produced on 03 April 2003 from GEN-i, DEFRA RDS Generic Information System



## Ministry of Agriculture, Fisheries and Food Agricultural Land Classification





The information is accurate at the base map scale but any enlargement would be misleading.

Reproduction in whole or in part by any means is prohibited without the prior permission of M.A.F.F.

Surveyed by the Resource Planning Group Mar 1990. Map produced by the Cartographic Unit, Farm and Countryside Service, M.A.F.F., Bristol.

Based upon the 1977 Ordnance Survey 1:10 000 map with the permission of The Controller of Her Majesty's Stationery Office, Crown Copyright Reserved.

© Crown Copyright Reserved 1990.