



LAND EAST OF BURRINGHAM

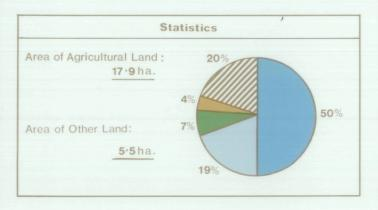
Burringham Informal Residential Consultation

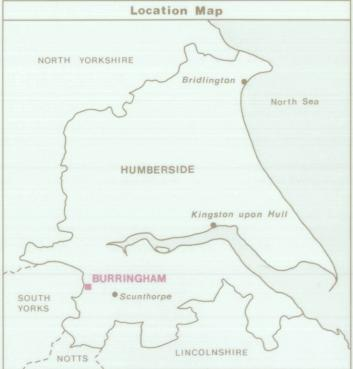
Agricultural Land Classification





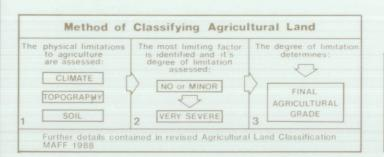




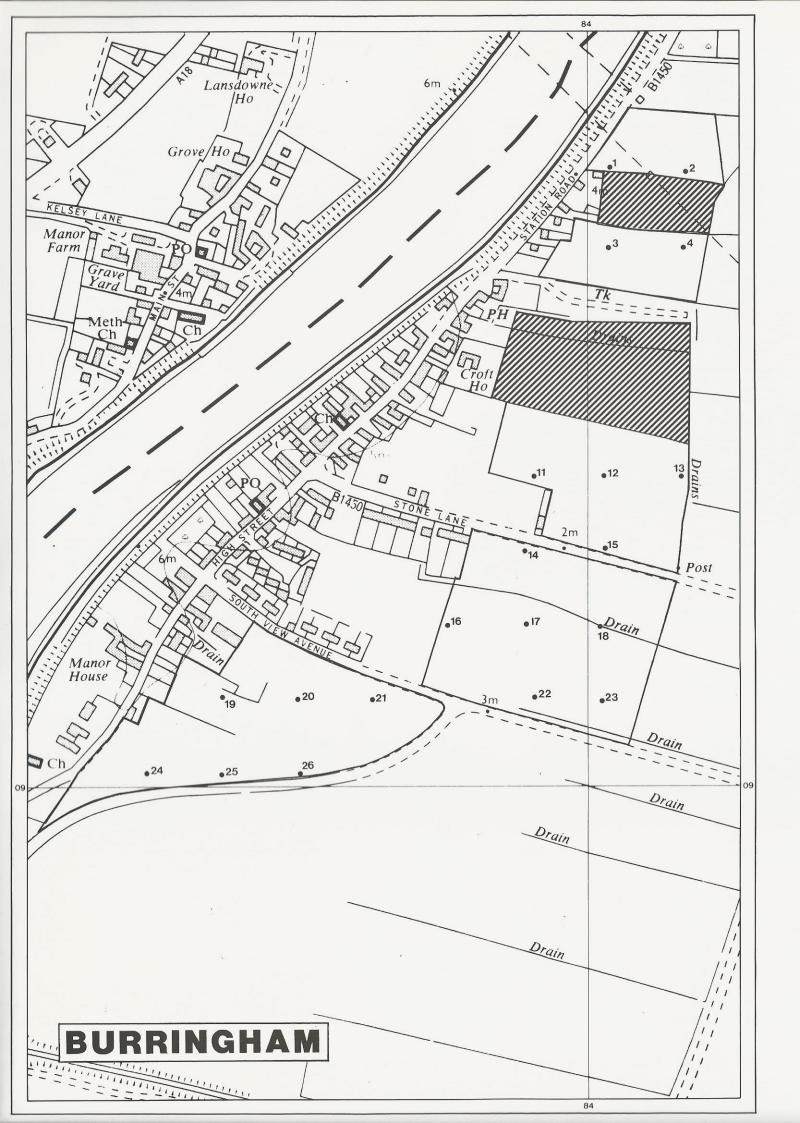




Ministry of Agriculture, Fisheries and Food.



Information compiled by Resource Planning Group,	SOURCE MAPS
Farm and Countryside Service, Leeds R.O. Map produced by Resource Planning Cartographic Unit. Project Number 51/89	1:10,000
Ordnance Survey maps reproduced with the permission of the Controller, H.M.S.O.	SE 80 NW
© Crown Copyright Reserved 1989	



LAND EAST OF BURRINGHAM

Burringham Informal Residential Consultation

Agricultural Land Classification

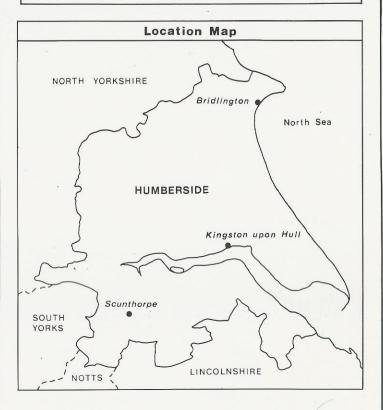
Location of Soil Auger Borings

Soil Auger Borings

SCALE - 1:5,000 100 200

Land not surveyed







Ministry of Agriculture, Fisheries and Food.

Information compiled by Resource Planning Group, Farm and Countryside Service, Leeds R.O. Map produced by Resource Planning Cartographic Unit Project Number 51/89

Ordnance Survey maps reproduced with the permission of the Controller, H.M.S.O.

1:10,000 **SE 80 NW**

SOURCE MAPS

© Crown Copyright Reserved 1989