

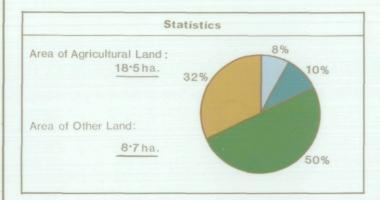
WATER LANE, CLIFTON.

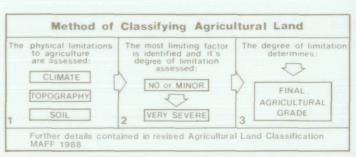
Proposed Residential Development

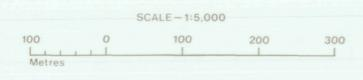
Agricultural Land Classification

Agricultural Land		
Agricultural Grade	Agricultural Land Quality	Area within the site (ha.)
Grade 1	Excellent	Nil
Grade 2	Very Good	2.3
Grade 3 Sub-Grad	Good de 3a	2.7
Sub-Grad	Moderate de 3b	13.5
Grade 4	Poor	Nil
Grade 5	Very Poor	Nil

	Area within the site (ha.)
Urban Including housing industry commerce, derelict land, sports facilities, transport.	Nil
Non-agricultural Including golf courses, parks. sports fields, allotments, airfields.	8*7
Woodland Farm woodland	Nil
Commercial woodland	Nil
Agricultural buildings Including glasshouses	Nil
Open water	Nil
Land not surveyed	Nil





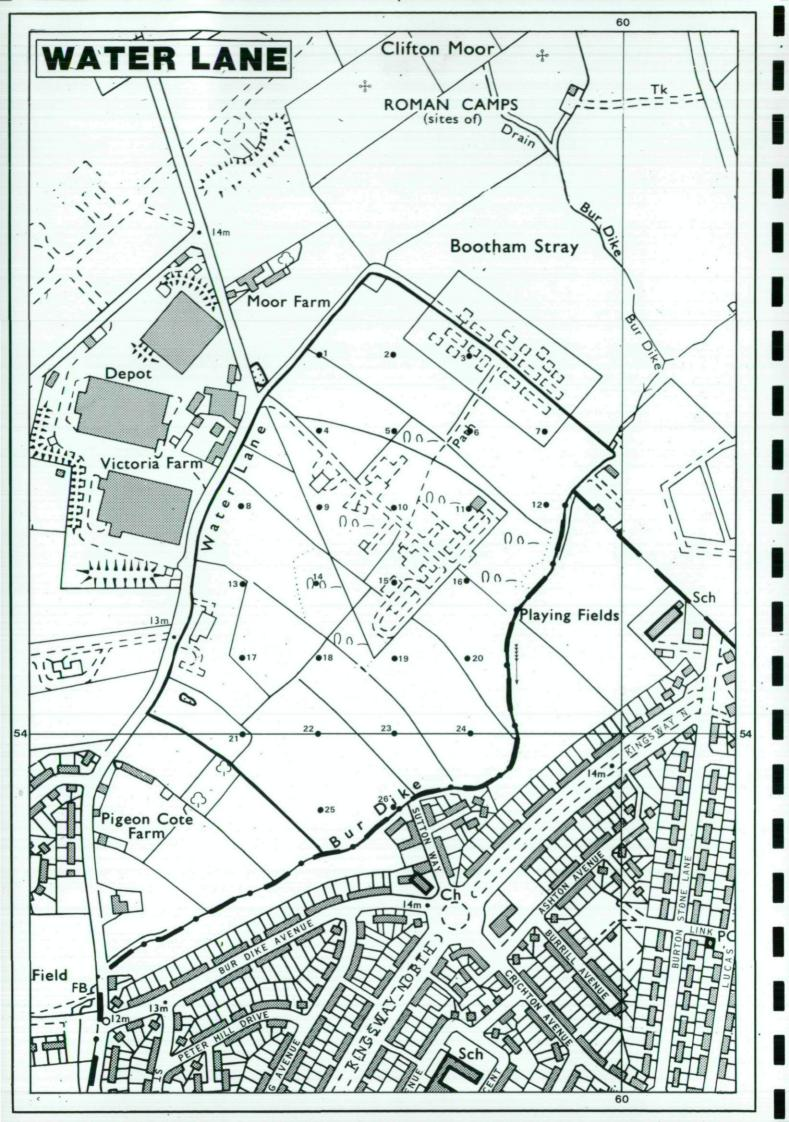


A D A S

Information compiled by Resource Planning Group.
Farm and Countryside Service, Leeds R.O.
Map produced by Resource Planning Cartographic Unit.
Project Number 59/89
Ordnance Survey maps reproduced with the permission of the Controller, H.M.S.O.

© Crown Copyright Reserved 1989
SOURCE MAPS
1:10,000
SE55 SE
SE65 SW






WATER LANE, CLIFTON.

Proposed Residential Development

Agricultural Land Classification

Location of Soil Auger Borings

Soil Auger Borings



ADAS

