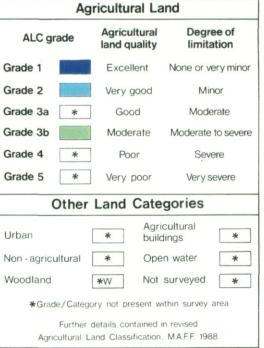
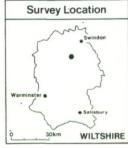
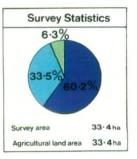


Ministry of Agriculture, Fisheries and Food Agricultural Land Classification







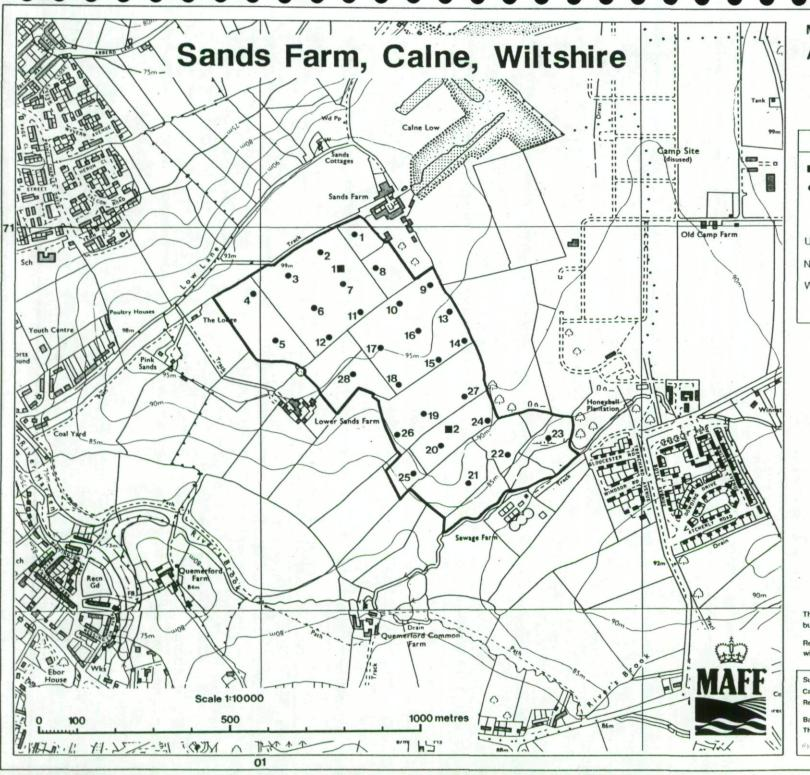
The information is accurate at the base map scale but any enlargement would be misleading.

Reproduction in whole or in part by any means is prohibited without the prior permission of M.A.F.F.


Surveyed by the Resource Planning Group Sept 1990. Map produced by the Cartographic Unit, Farm and Countryside Service. M.A.F.F. Bristol. Ref.no. 80/90

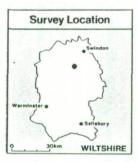
Based upon the 1980 Ordnance Survey £10 000 map with the permission of The Controller of Her Majesty's Stationery Office. Crown Copyright Reserved.

Crown Copyright Reserved 1990.



Ministry of Agriculture, Fisheries and Food Agricultural Land Classification





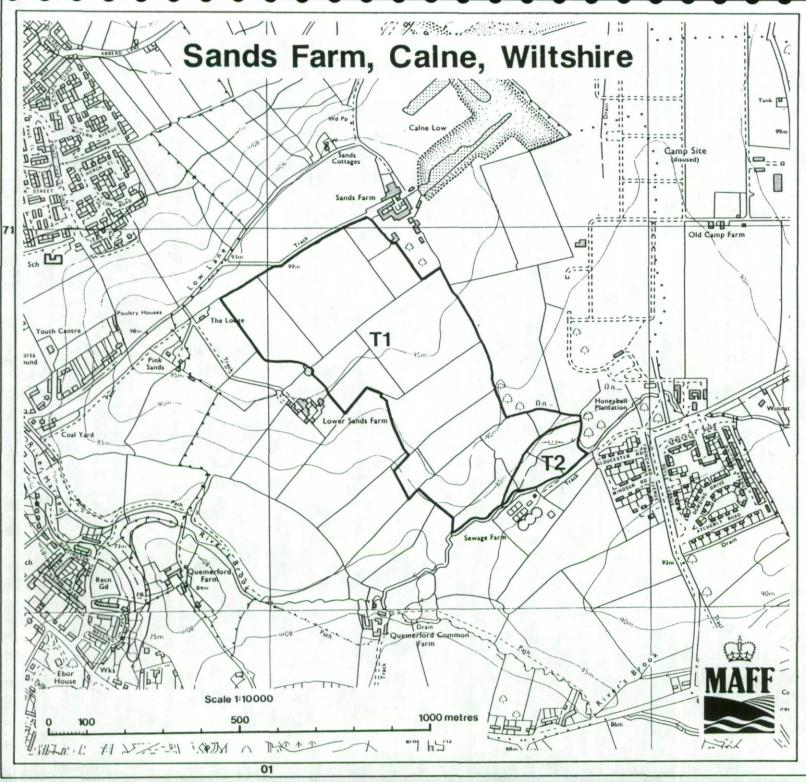
The information is accurate at the base map scale but any enlargement would be misleading.

Reproduction in whole or in part by any means is prohibited without the prior permission of M.A.F.F.

Surveyed by the Resource Planning Group Sept 1990. Map produced by the Cartographic Unit, Farm and Countryside Service. M.A.F.F., Bristol.

Based upon the 1980 Ordnance Survey ±10 000 map with the permission of The Controller of Her Majesty's Stationery Office, Crown Copyright Reserved.

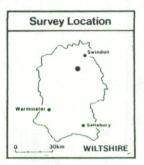
Crown Copyright Reserved 1990.



Ministry of Agriculture, Fisheries and Food Soil Resources - Topsoil

Materials and Volumes

Map Unit	Texture	Thickness (cm)	Area (ha)	Volume (m³)
T1	SL	20	31.6	63,200
T2	HCL	30	2.1	6,300



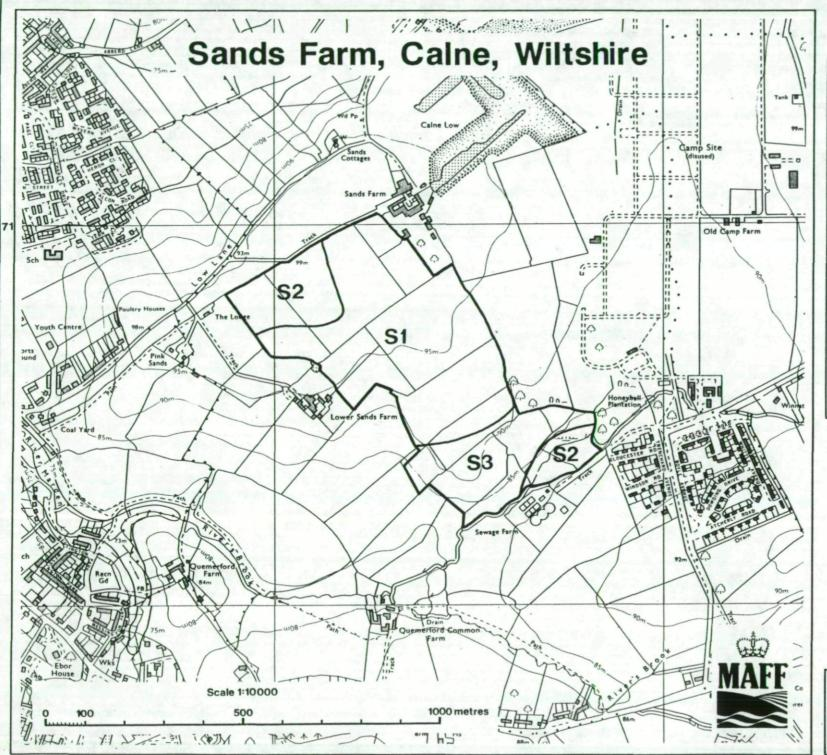
The information is accurate at the base map scale but any enlargement would be misleading.

Reproduction in whole or in part by any means is prohibited without the prior permission of M.A.F.F.

Surveyed by the Resource Planning Group Sept 1990. Map produced by the Cartographic Unit, Farm and Countryside Service. M.A.F.F., Bristol. Ref. no. 80/90

Based upon the 1980 Ordnance Survey 1:10 000 map with the permission of The Controller of Her Majesty's Stationery Office, Crown Copyright Reserved.

© Crown Copyright Reserved 1990



Ministry of Agriculture, Fisheries and Food Soil Resources - Subsoil

Materials and Volumes

Map Unit	Depth (cm)	Texture	Thickness (cm)	Area (ha)
S1	20-60	SL	40	20.1
	60-110	SCL	50	20.1
S2	20-70	SL	50	11.2
	70-100	S/LS	30	11.2
S3	30-80	С	50	2.1
	Volume (m³)			
S1	80,400			
	100,500			
S2	56,000			
	33,600			
53	10,500			



The information is accurate at the base map scale but any enlargement would be misleading.

Reproduction in whole or in part by any means is prohibited without the prior permission of M.A.F.F.

Surveyed by the Resource Planning Group Sept 1990. Map produced by the Cartographic Unit, Farm and Countryside Service, M.A.F.F., Bristol. Ref. no. 80/90

Based upon the 1980 Ordnance Survey 1:10 000 map with the permission of The Controller of Her Majesty's Stationery Office, Crown Copyright Reserved.

© Crown Copyright Reserved 1990