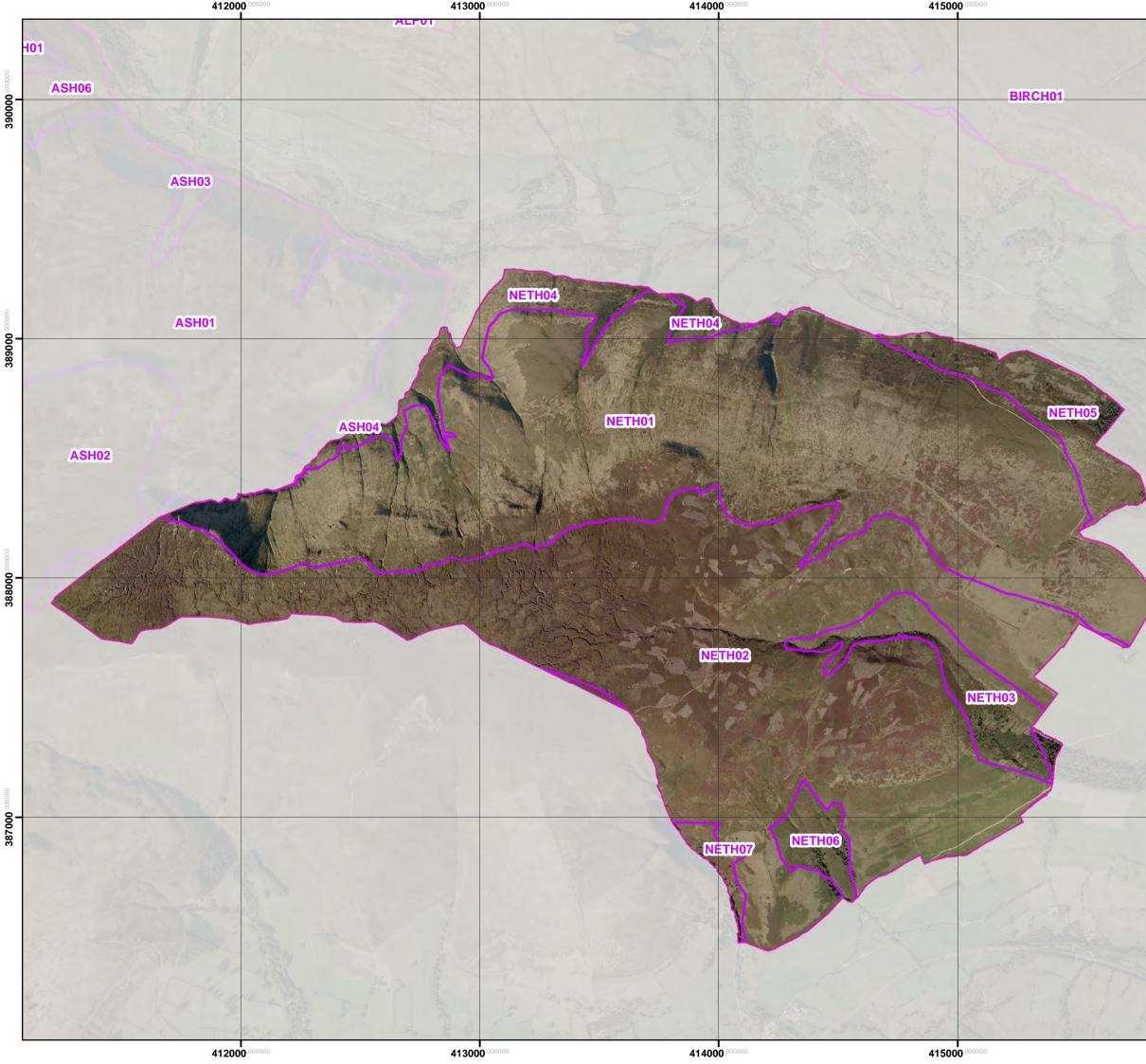
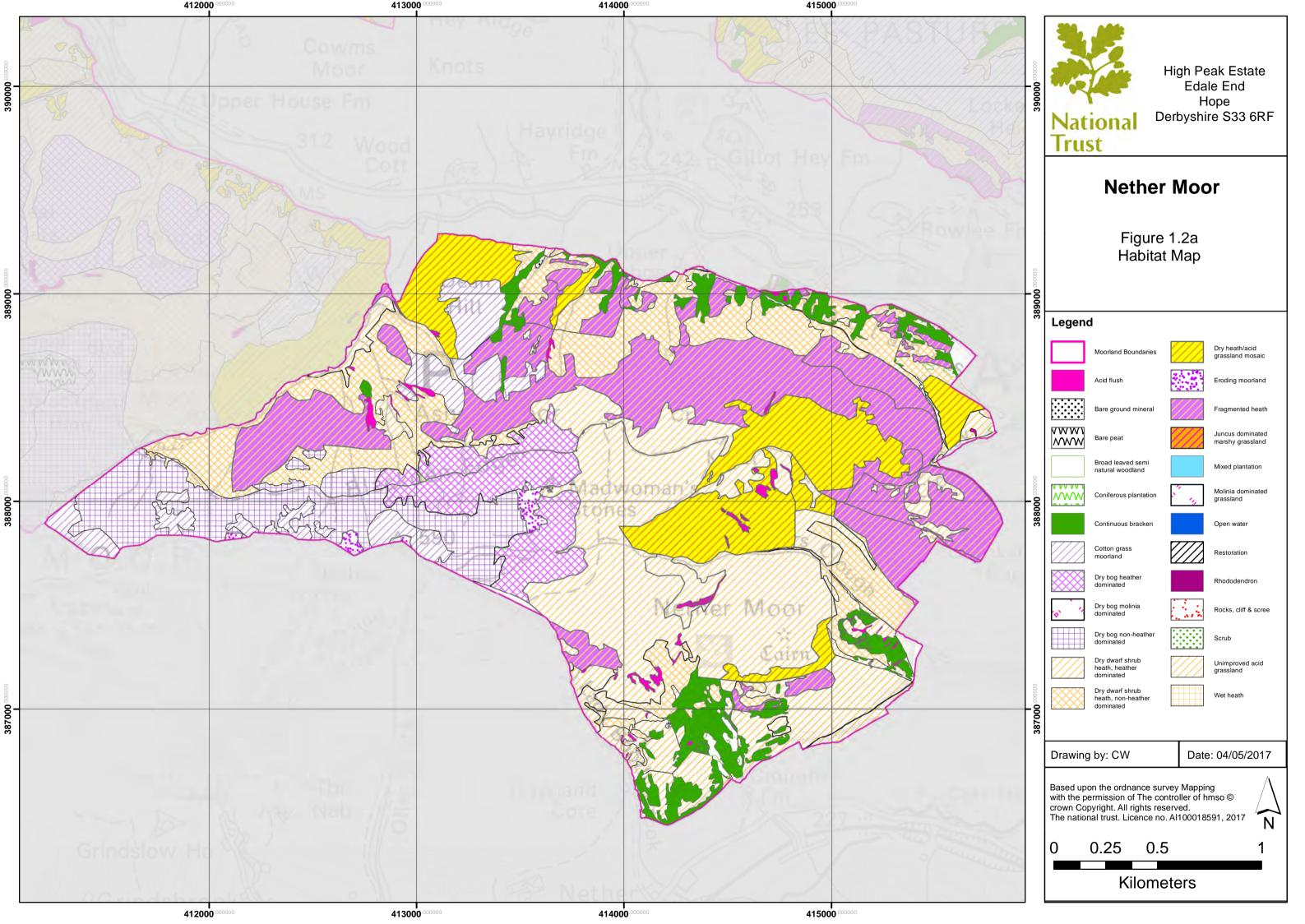
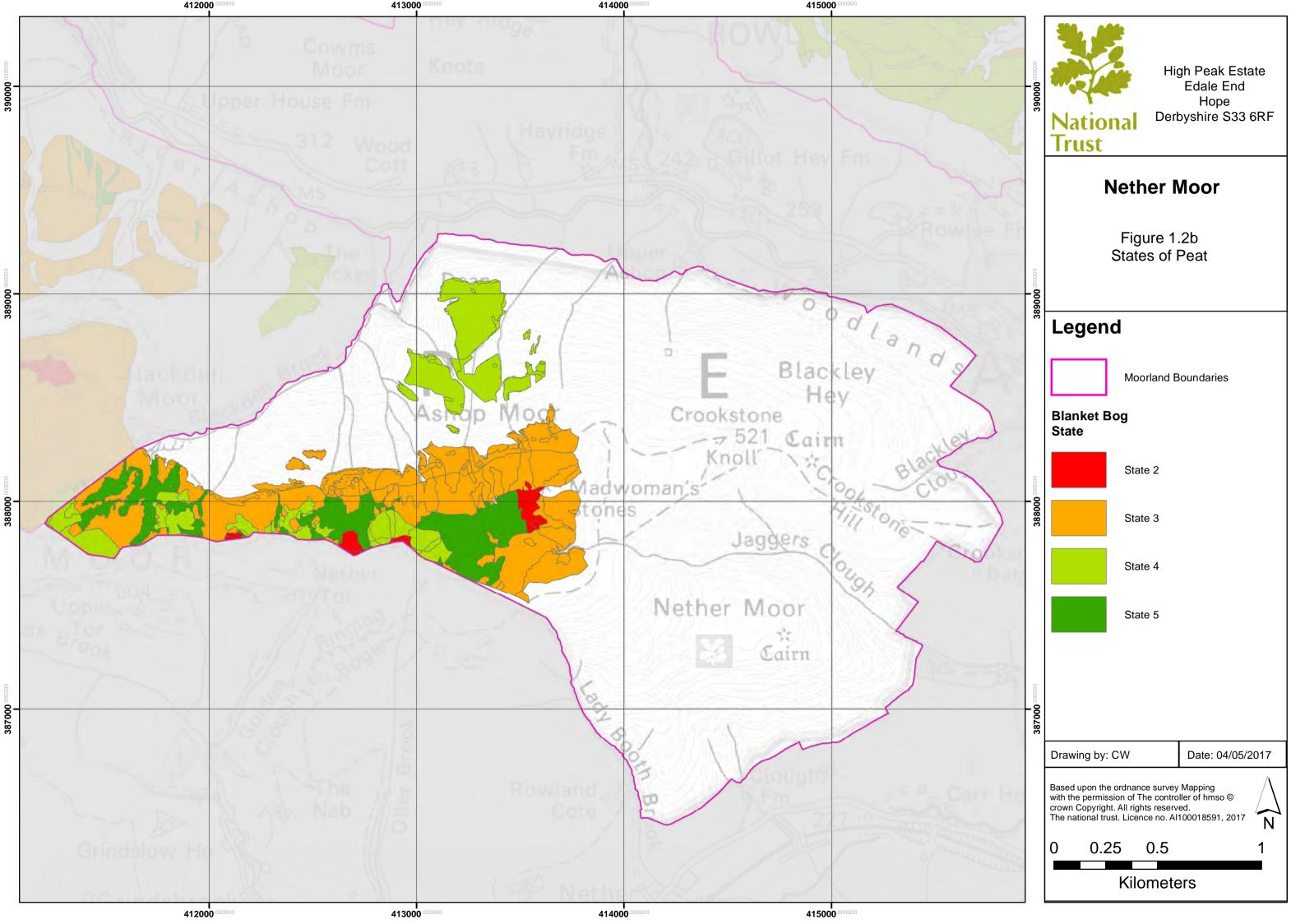


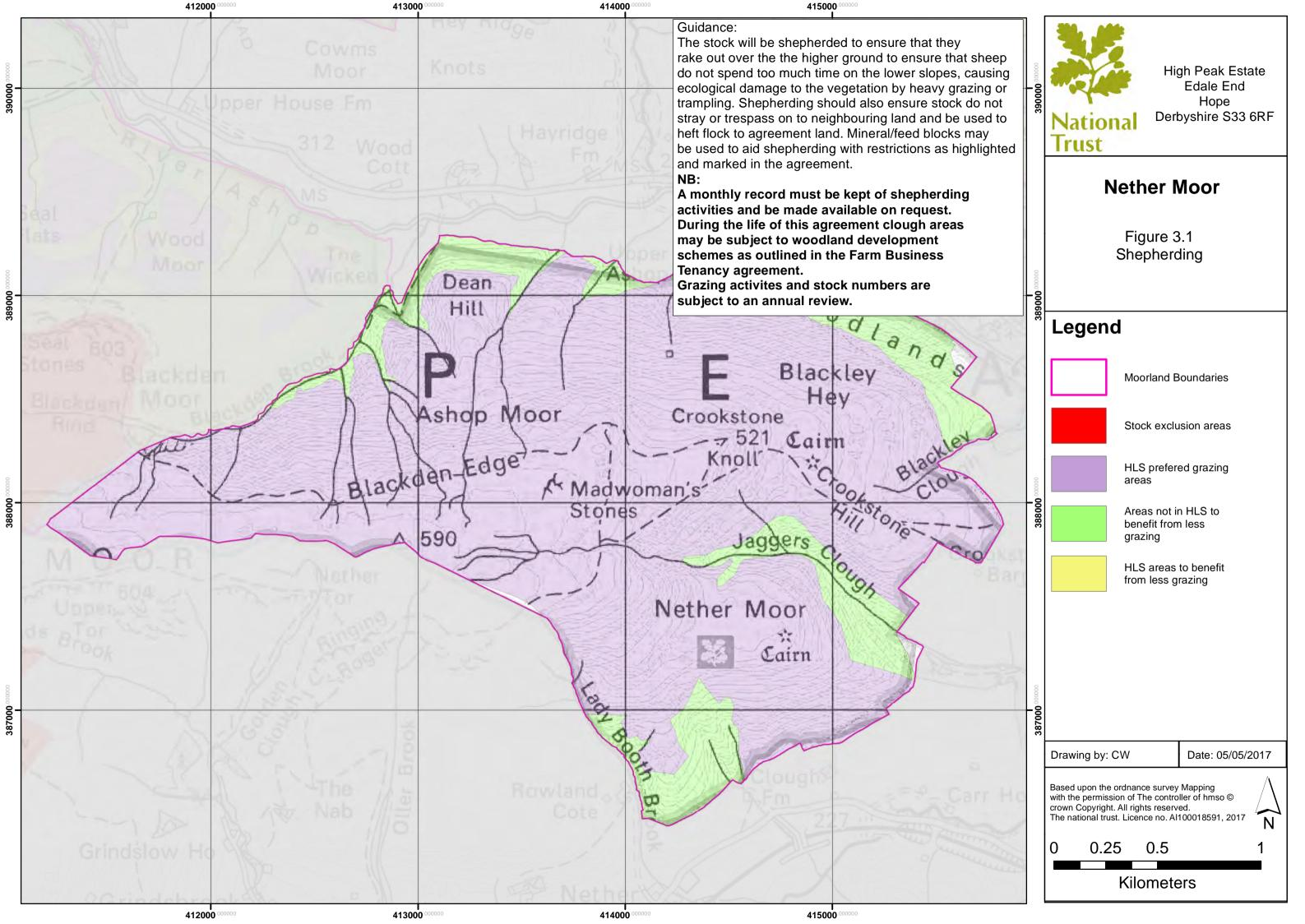
ocke	<b>390000</b> .000000	High Peak Estate Edale End Hope Derbyshire S33 6RF
R		Nether Moor
e Fh	<b>389000</b> .000000	Figure 1.1a Site Plan and Infrastructure
	38	Legend
		HLS Consented access tracks
4		Category
		<b>4</b> x4
2		Low Ground Pressure Only
	00000	$\times - \times - \times -$ Fences
	388000-00	
7	38	Moorland Boundaries
		Shooting Butts
10.011		
39	0000	
	387000 <sup>.00000</sup>	
	36	Drawing by: CW Date: 22/12/2017
1		Based upon the ordnance survey Mapping
		with the permission of The controller of hmso © crown Copyright. All rights reserved. The national trust. Licence no. Al100018591, 2017
mark 1		0 0.25 0.5 1
and and		Kilometers

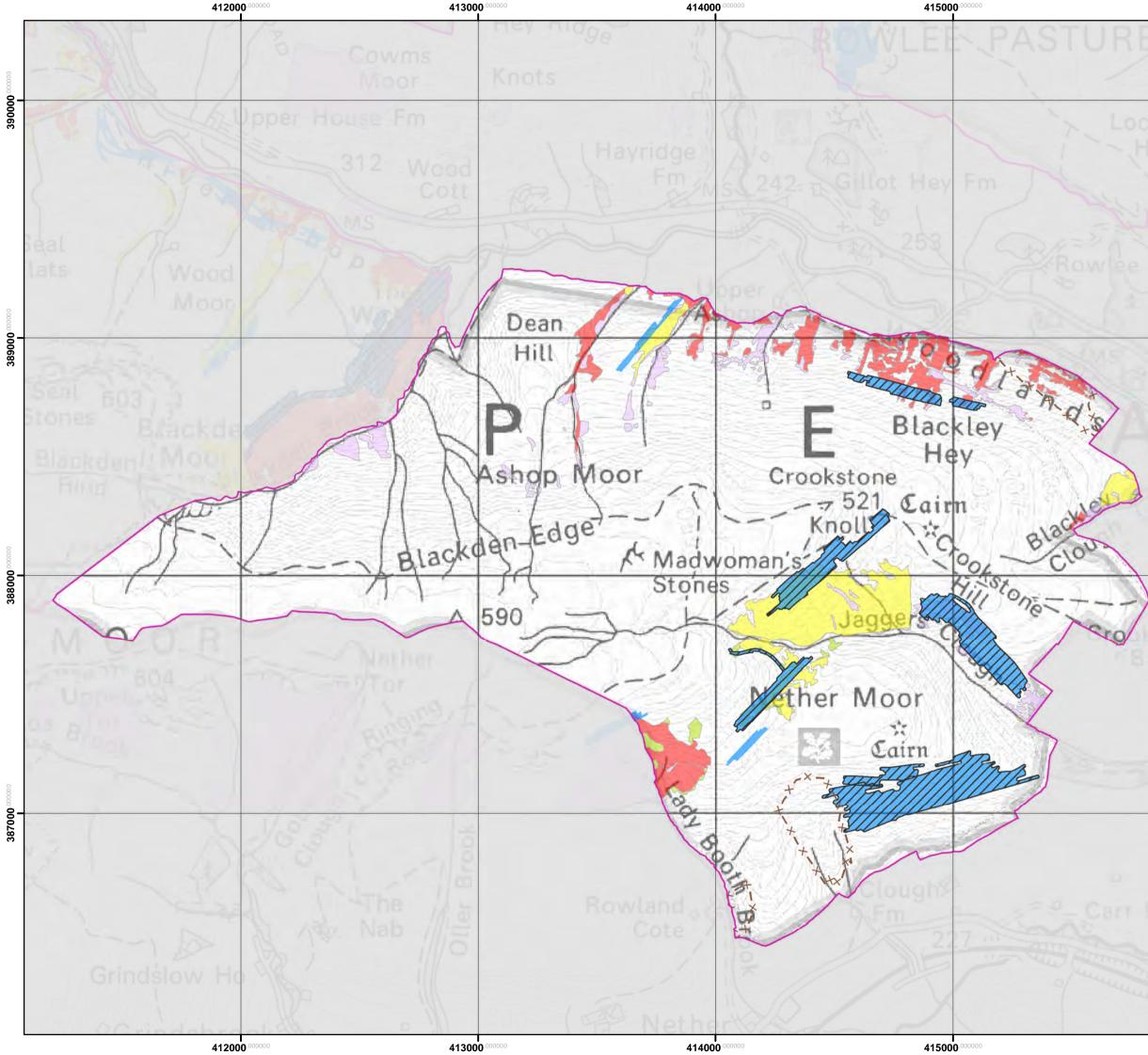


and the second	390000.000000	National       High Peak Estate         Derbyshire S33 6RF
C		Nether Moor
ENR I	<b>389000</b> ,000000	Figure 1.1b Aerial Image (2009) and Management Units
	38	Legend
No. and		Moorland Boundaries
		Moorland Management Units
	0000	
	388000.000000	
	3	
1		
Service of	0000	
1911 - 19	<b>387000</b> .00000	
1		Drawing by: CW Date: 22/12/2017
1		Based upon the ordnance survey Mapping with the permission of The controller of hmso © crown Copyright. All rights reserved. The national trust. Licence no. Al100018591, 2017
11-1		0 0.25 0.5 1
		Kilometers
-		

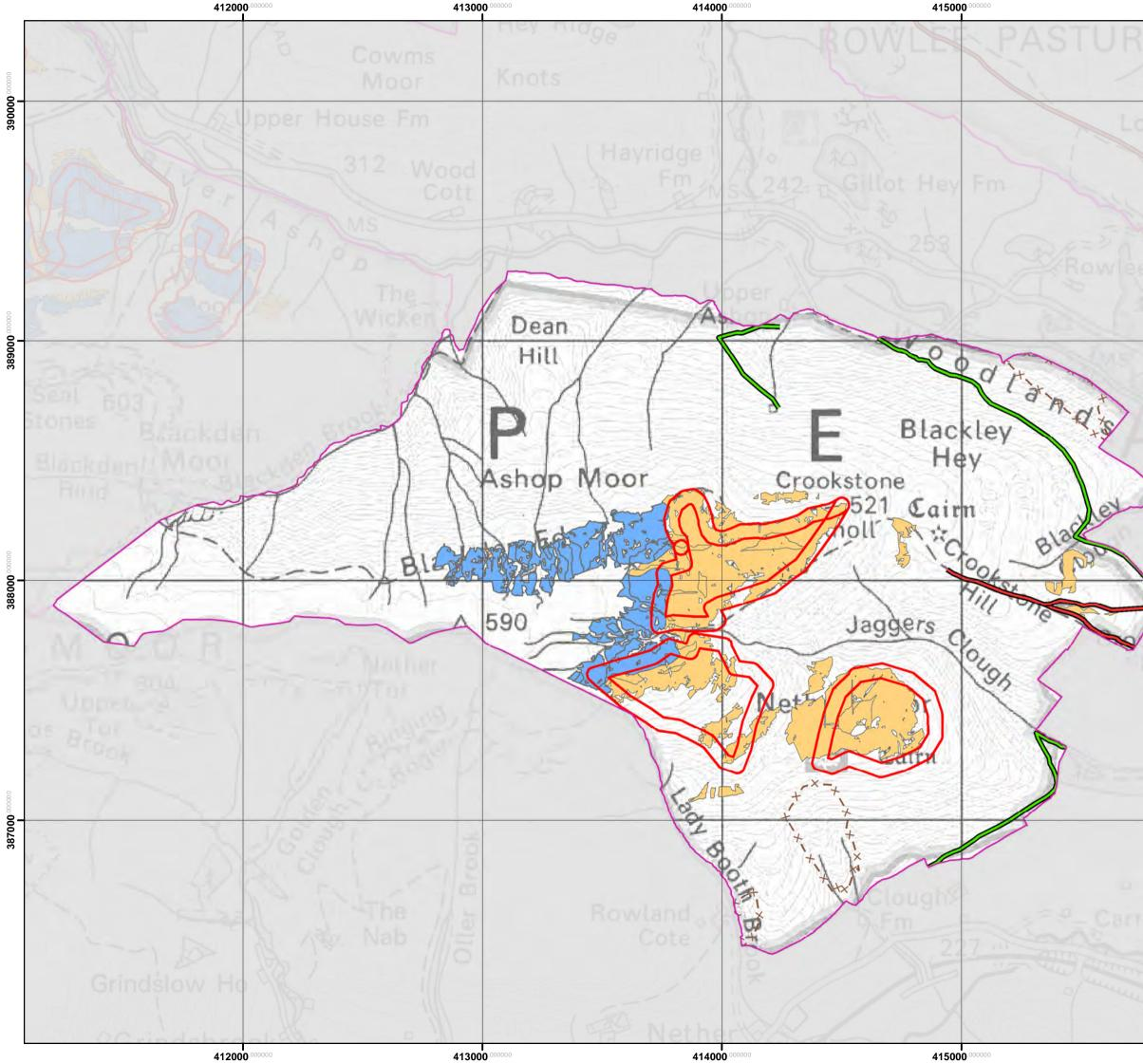




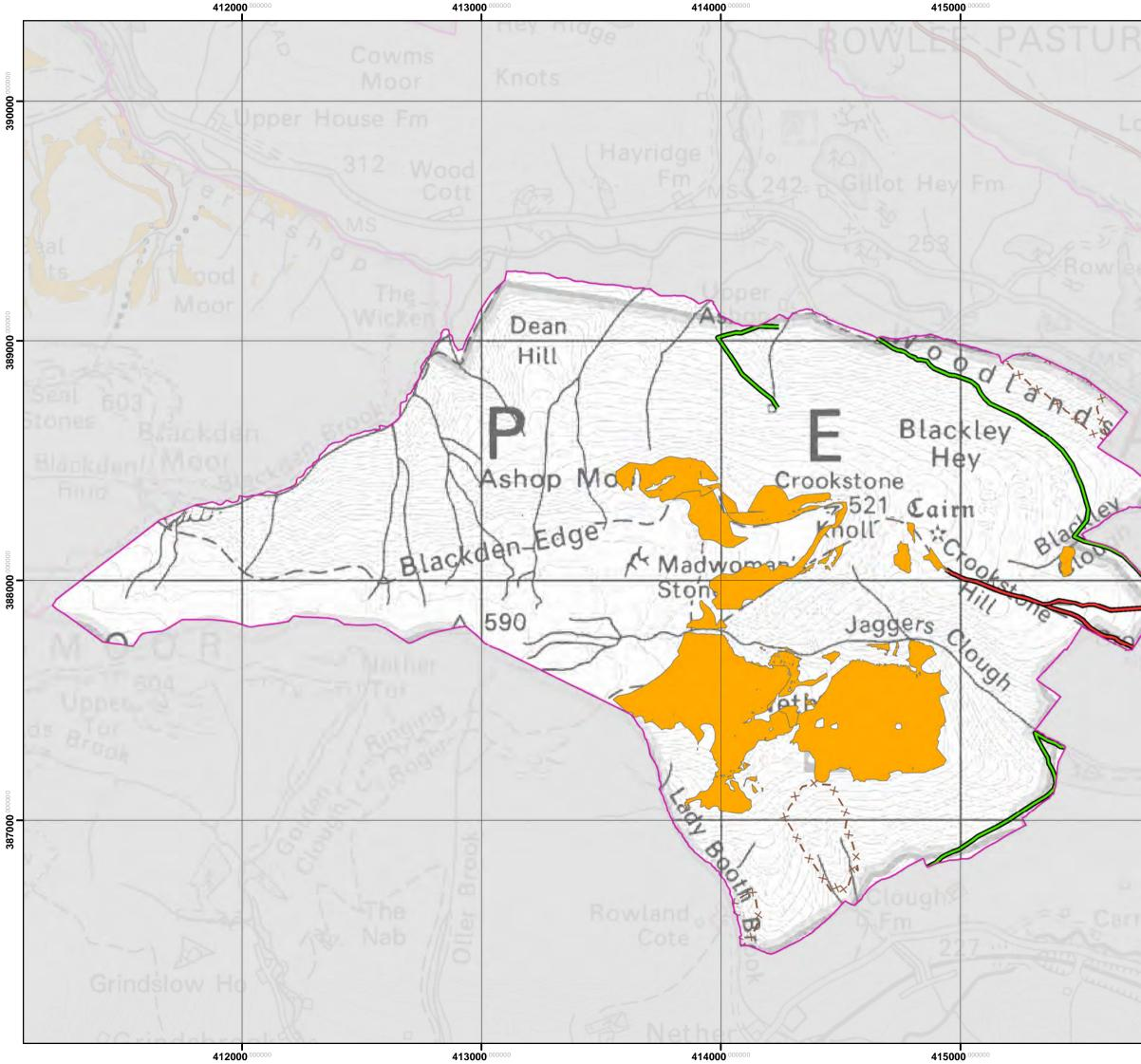




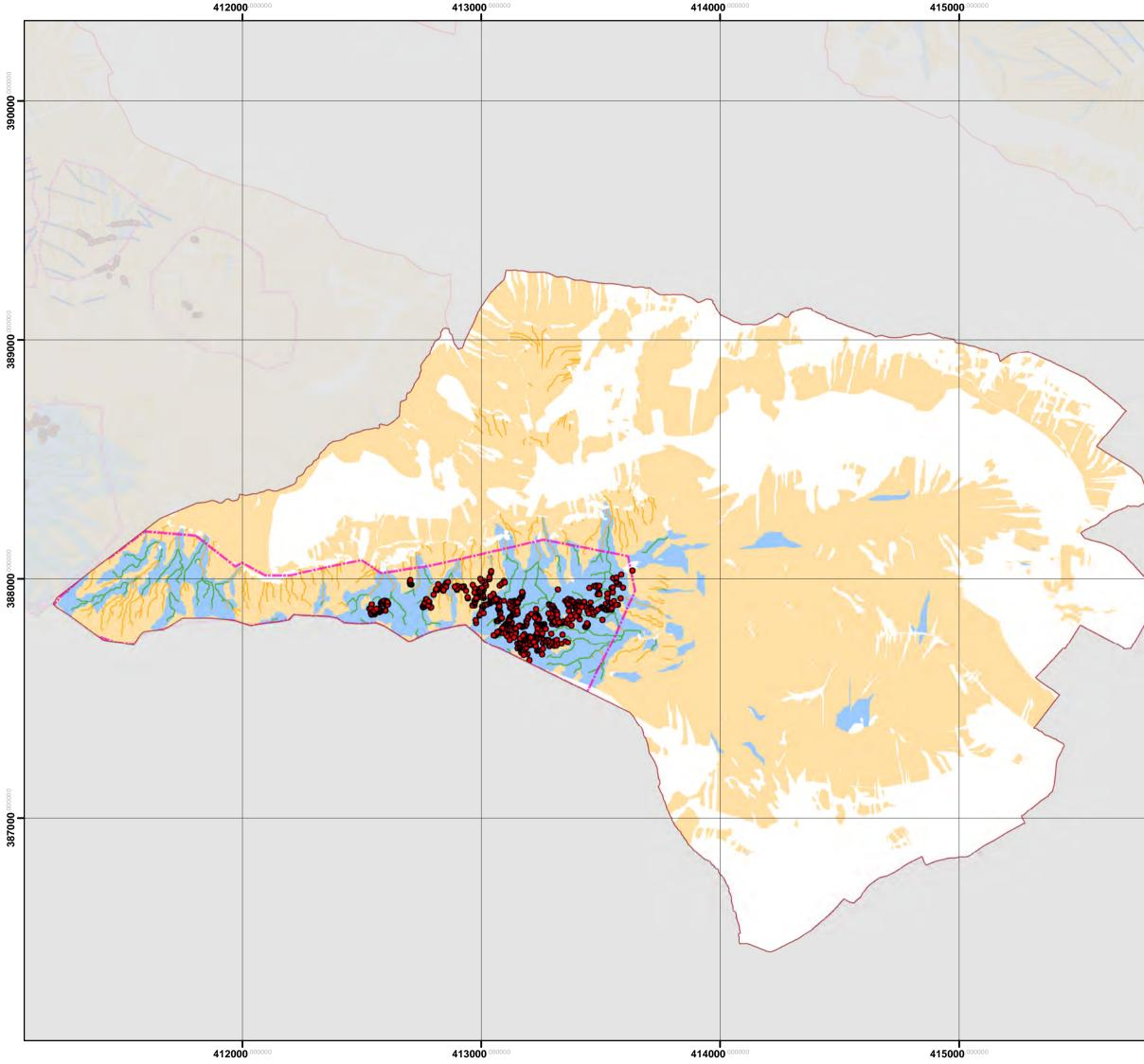
E cke	390000 000000	Nation Trust		gh Peak Estate Edale End Hope byshire S33 6RF
K		Ne	ether N	loor
Fr	<b>389000</b> .000000	Brack	Figure 3 en Mana	
	389	Legend		
1			Moorland B	oundaries
1		$\times - \times - \times -$	Exclusion fe	ences
			Planned Bra 2023	acken management to
	00		Aerially spra	ayed bracken 2013-15
	0000.00000	Bracken areas	(to be asse	ssed)
>	38800	Density		
I AL			Not classifie	
aari			A: full canpo understory	by cover, no
			B: open can understory	ipoy, viable
			C: present b habitat	out no detriment to
	00000			
N	387000.000000			
		Drawing by: C	N	Date: 04/01/2018
Ho		Based upon the or with the permission crown Copyright. A The national trust.	n of The contro	ller of hmso © ed.
NAN AN		0 0.25	0.5	1
- ALLA			Kilomete	ers



E cke	<b>390000</b> 000000	National Der Trust	gh Peak Estate Edale End Hope byshire S33 6RF
E - 6	<b>389000</b> .000000	<b>Nether N</b> Figure 3 Heather Domina Area (1 ir	.3a ant Cutting
100	3	Legend Moorland	Boundaries
2		× - × - × - Exclusion	
	<b>388000</b> ,000000		al use only (LGP) Firebreak Zone
1		Heather dominan area Habitat	t cutting
IT-	<b>387000</b> .000000	Bog Heath	
Ho		Drawing by: CW Based upon the ordnance survey with the permission of The contro crown Copyright. All rights reserv The national trust. Licence no. All	ller of hmso © ed.
C BAN		0 0.25 0.5 Kilomete	1 ers



E cke	<b>390000</b> ,000000	High Peak Estate Edale End Hope Derbyshire S33 6RF Trust
N.		Nether Moor
Fin	<b>389000</b> .000000	Figure 3.3b Area of Heath (to 1 in 2) in the 12 year burning rotation
22	38	Legend
X		Moorland Boundaries
		$\times - \times - \times -$ Exclusion fence
2		HLS2013 burn consent for heath
	0.00000	HLS2013 Consented Access Tracks
	388000	Category
		4x4
Sau		Low Ground Pressure (Occasional Use Only)
		<ul> <li>ShootingButts</li> </ul>
1		
27	387000 <sup>.00000</sup>	
	38700	
		Drawing by: CW Date: 16/01/2018
Ho		Based upon the ordnance survey Mapping with the permission of The controller of hmso © crown Copyright. All rights reserved. The national trust. Licence no. Al100018591, 2018
NA NA		0 0.25 0.5 1
- E		Kilometers
	, '	



	<b>390000</b> .000000	High Peak Estate Edale End Hope Derbyshire S33 6RF
5		Nether Moor
	389000.000000	Figure 3.4a Re-Wetting (Gully & Grip Blocking) NB: Not all existing gully blocks shown. Gully blocking will favour high wettness potential areas
	3890	Legend
		<ul> <li>Moorland Boundaries</li> <li>Existing Gully Blocks (May 2017)</li> </ul>
7	<b>)0</b> .000000	ML2020 MFF Gully Blocking Areas ML2020 MFF Gully Blocking ML2020 NT Gully Blocking Areas (Confirmed) Stream Network (Blanket Bog)
$\rangle$	_ 388000 <sup>₀</sup>	Wetness Potential Gullies (High) Gullies (Low)
		Grips Topographic Wetness Potential
	0 00 0 00.	High Low
	387000 000000	
		Drawing by: CW Date: 16/01/2018 Based upon the ordnance survey Mapping with the permission of The controller of hmso © crown Copyright. All rights reserved. The national trust. Licence no. Al100018591, 2018 N
		0 0.25 0.5 1
		Kilometers

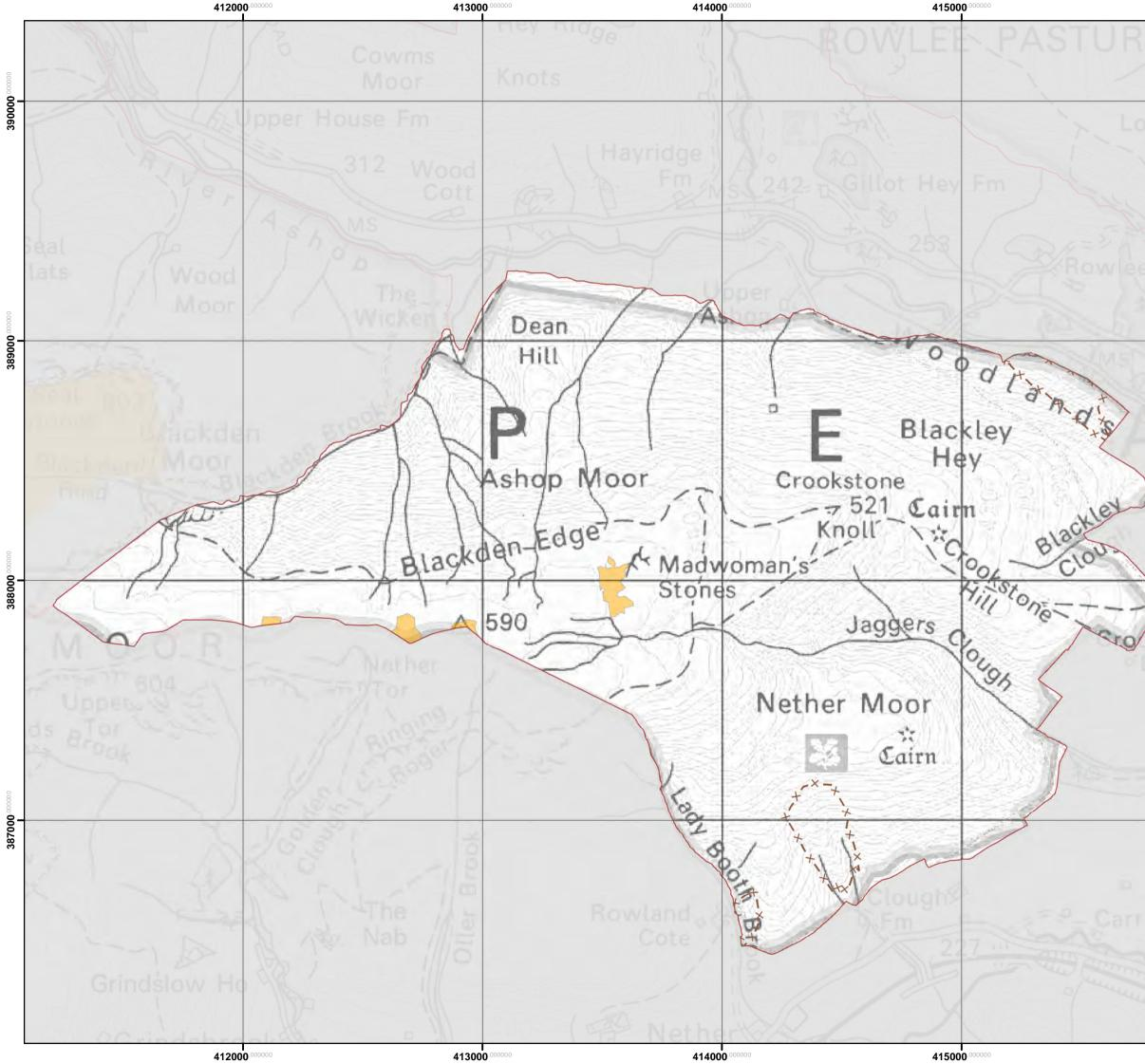
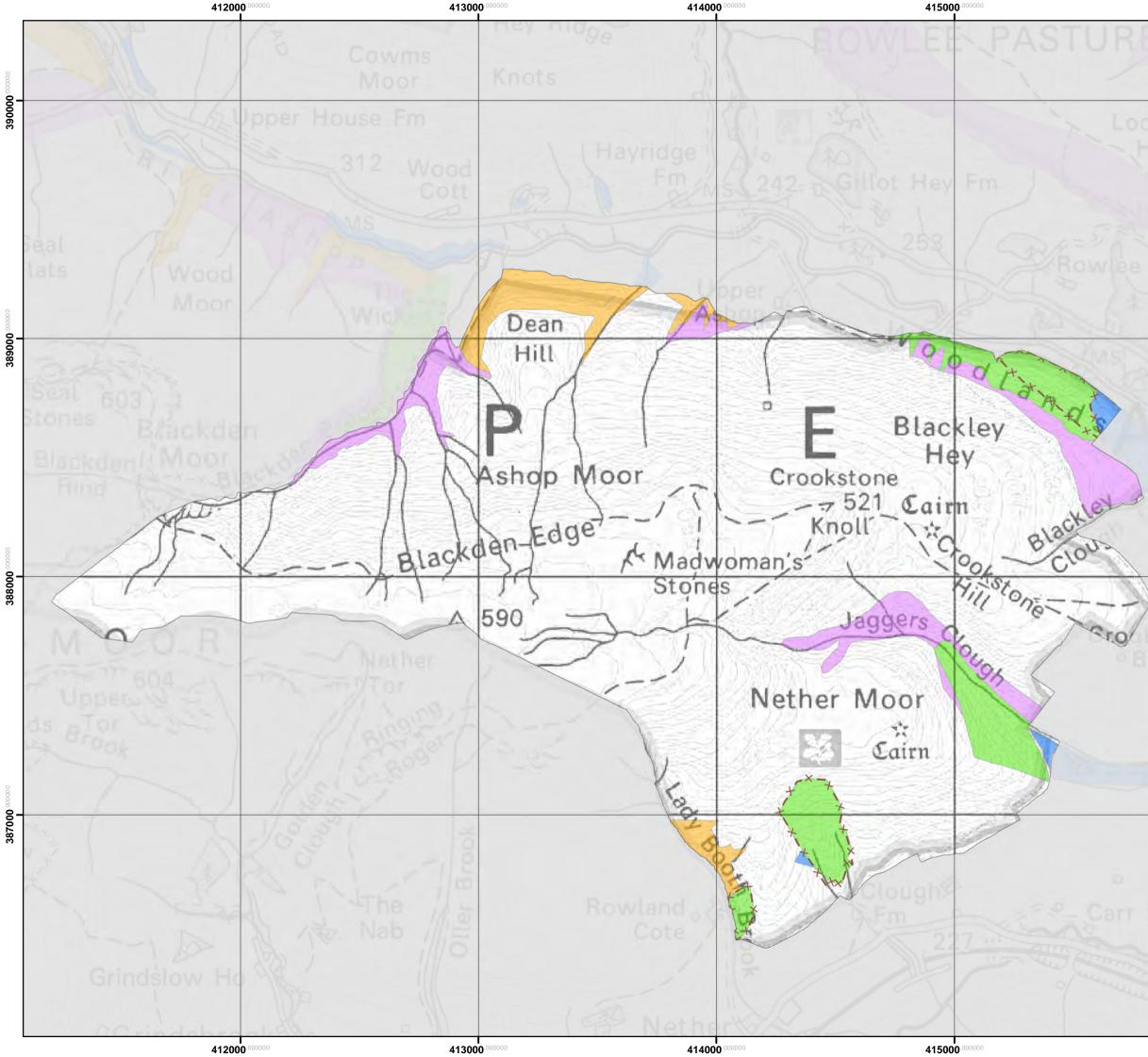
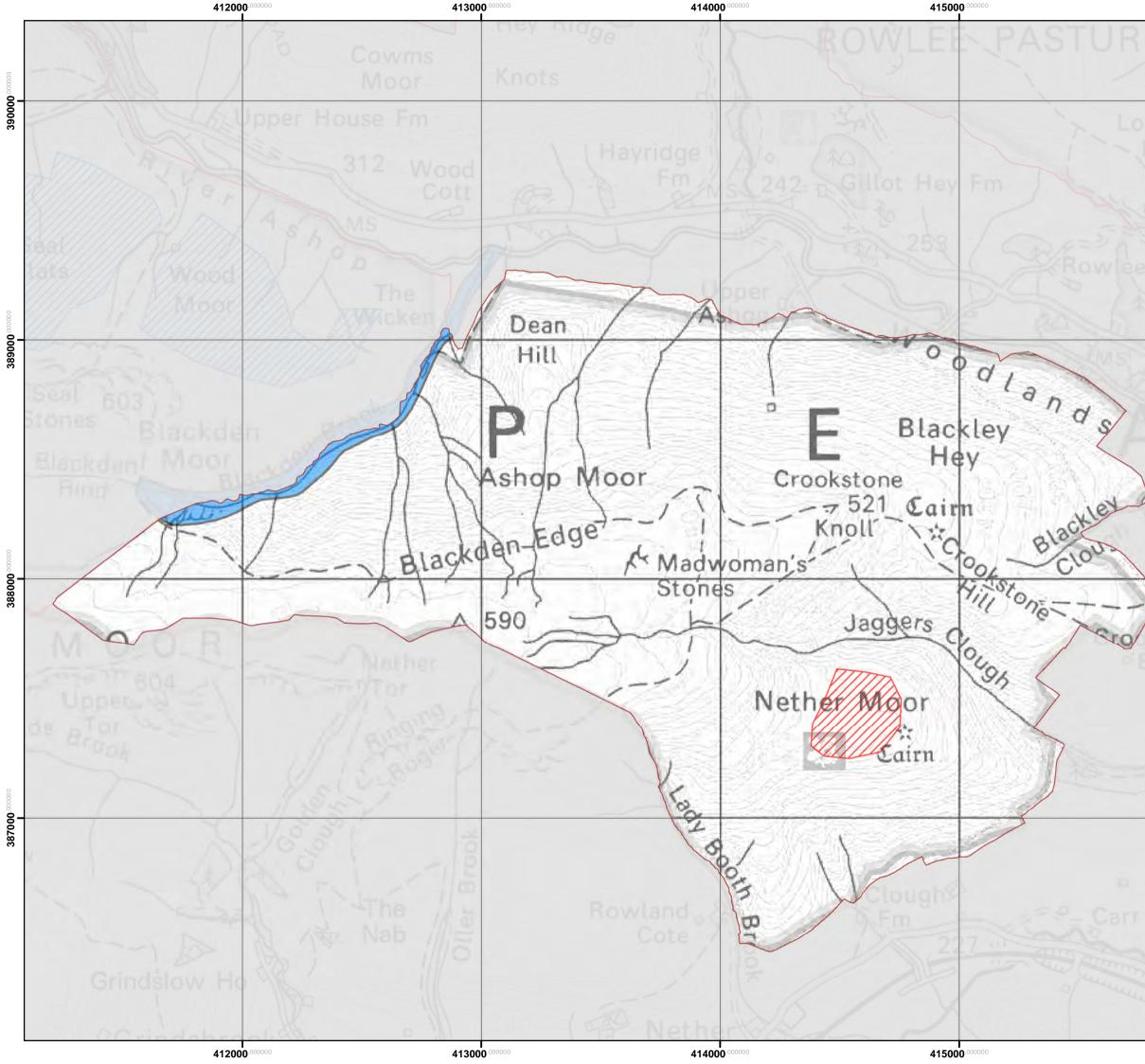


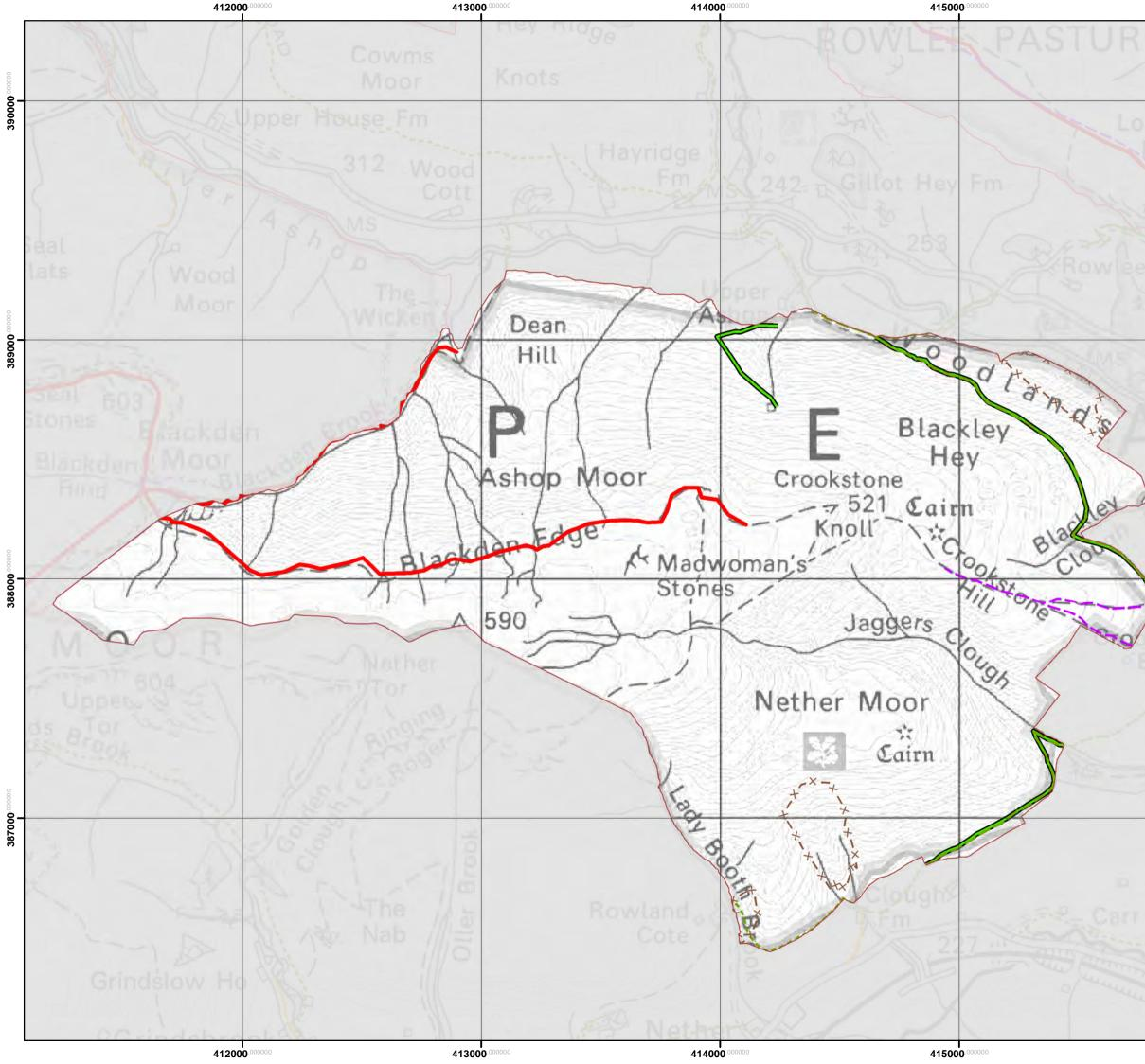
Image: Second system       Date: 16/01/2018         Based upon the ordnance survey Mapping with the permission of The controller of hmso © crown Copyright. All rights reserved. The national trust. Licence no. Al100018591, 2018       Image: Comparison of the controller of the control trust. Licence no. Al100018591, 2018         0       0.25       0.5       1	Ē		
National Derbyshire S33 6RF         Nether Moor         Figure 3.4b         Revegetation Areas         Image: State of the second s		00000.00000	Edale End
Market State   Figure 3.4b Revegetation Areas   Image: State   Herein State   Image: State   Moriand Boundaries   Image: Moriand Bou	Hei	39(	National Derbyshire S33 6RF
Provegetation Areas     Revegetation Areas     Legend     X = X =   Fences   Moorland Boundaries   ML2020 Bare peat restoration 2017-20   Bare Peat Restoration Areas 2010-     MB: Bare peat resotation Areas 2010-     Proving by: CW   Drawing by: CW   Drawing by: CW   Date: 16/01/2018   Based upon the ordnance survey Mapping with the permission of The controller of Inmso @ come copyright. All rights reserved. The national trust. Licence no. Al100018591, 2018     N	The seal		Nether Moor
Image: Provide the prov	Fn	000.00000	-
Moorland Boundaries ML2020 Bare peat restoration 2017-20 Bare Peat Restoration Areas 2010- Bare Peat Restoration Areas 2010- NB: Bare peat resotation areas are indicative Drawing by: CW Date: 16/01/2018 Based upon the ordnance survey Mapping with the permission of The controller of hmso @ crown Copyright. All rights reserved. The national trust. Licence no. Al100018591, 2018 0 0.25 0.5 1	24	389(	Legend
ML2020 Bare peat restoration 2017-20 Bare Peat Restoration Areas 2010- NB: Bare peat resotation areas are indicative Drawing by: CW Date: 16/01/2018 Based upon the ordnance survey Mapping with the permission of The controller of hmso © crown Copyright. All rights reserved. The national trust. Licence no. Al100018591, 2018 N	1		× – × – Fences
MB: Bare Peat Restoration Areas 2010-         MB: Bare peat resotation areas are indicative         Drawing by: CW         Date: 16/01/2018         Based upon the ordnance survey Mapping with the permission of The controller of hmso © crown Copyright. All rights reserved. The national trust. Licence no. Al100018591, 2018         0       0.25       0.5       1	1		Moorland Boundaries
Market in the permission of The controller of hmso @ crown Copyright. All rights reserved.         Drawing by: CW         Date: 16/01/2018         Based upon the ordnance survey Mapping with the permission of The controller of hmso @ crown Copyright. All rights reserved.         The national trust. Licence no. Al100018591, 2018         0       0.25       0.5       1	2		
MB: Bare peat resotation areas are indicative         Drawing by: CW         Date: 16/01/2018         Based upon the ordnance survey Mapping with the permission of The controller of hmso © crown Copyright. All rights reserved. The national trust. Licence no. Al100018591, 2018         0       0.25       0.5       1	-		Bare Peat Restoration Areas 2010-
NB: Bare peat resotation areas are indicative Drawing by: CW Date: 16/01/2018 Based upon the ordnance survey Mapping with the permission of The controller of hmso © crown Copyright. All rights reserved. The national trust. Licence no. Al100018591, 2018 N	>	9	
Drawing by: CWDate: 16/01/2018Based upon the ordnance survey Mapping with the permission of The controller of hmso © crown Copyright. All rights reserved. The national trust. Licence no. Al100018591, 2018Image: Comparison of the controller of hmso © N00.250.51	$\rangle$	38800	
Drawing by: CWDate: 16/01/2018Based upon the ordnance survey Mapping with the permission of The controller of hmso © crown Copyright. All rights reserved. The national trust. Licence no. Al100018591, 2018Image: Comparison of the controller of hmso © N00.250.51	inst		
Drawing by: CWDate: 16/01/2018Based upon the ordnance survey Mapping with the permission of The controller of hmso © crown Copyright. All rights reserved. The national trust. Licence no. Al100018591, 2018Image: Comparison of the controller of hmso © N00.250.51	Ban		
Drawing by: CWDate: 16/01/2018Based upon the ordnance survey Mapping with the permission of The controller of hmso © crown Copyright. All rights reserved. The national trust. Licence no. Al100018591, 2018Image: Comparison of the controller of hmso © N00.250.51			
Drawing by: CWDate: 16/01/2018Based upon the ordnance survey Mapping with the permission of The controller of hmso © crown Copyright. All rights reserved. The national trust. Licence no. Al100018591, 2018Image: Comparison of the controller of hmso © N00.250.51			
Drawing by: CWDate: 16/01/2018Based upon the ordnance survey Mapping with the permission of The controller of hmso © crown Copyright. All rights reserved. The national trust. Licence no. Al100018591, 2018Image: Comparison of the controller of hmso © N00.250.51	29	0 0 0 0 0	
Based upon the ordnance survey Mapping with the permission of The controller of hmso © crown Copyright. All rights reserved. The national trust. Licence no. Al100018591, 2018 N 0 0.25 0.5 1	Ń	387000 <sup>-</sup>	NB: Bare peat resotation areas are indicative
with the permission of The controller of hmso © crown Copyright. All rights reserved. The national trust. Licence no. Al100018591, 2018 0 0.25 0.5 1			Drawing by: CW Date: 16/01/2018
0 0.25 0.5 1	Ho		with the permission of The controller of hmso © crown Copyright. All rights reserved.
Kilometers	A		
	- F		Kilometers



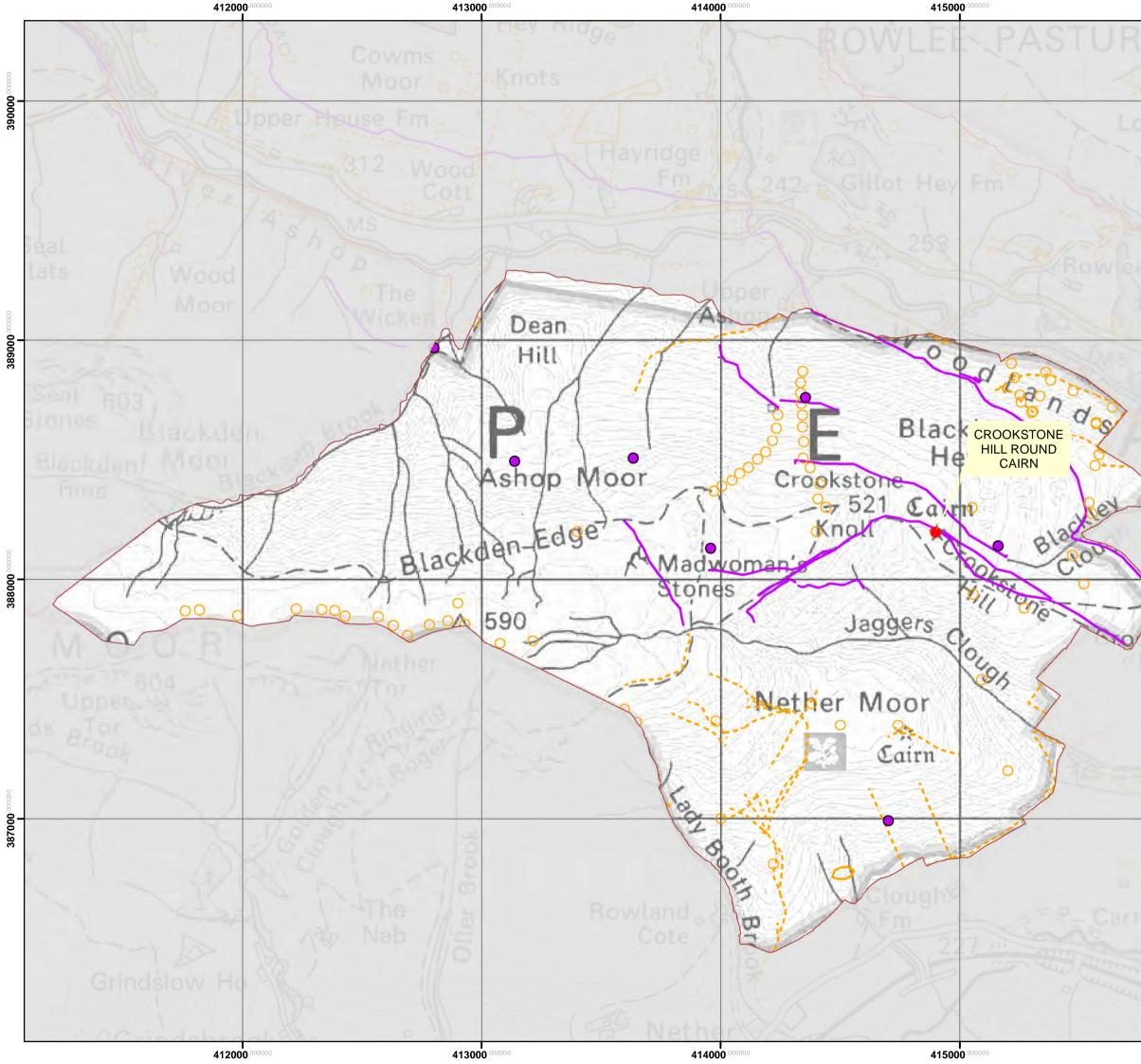
E Cke	<b>390000</b> 000000	High Peak Estate Edale End Hope Derbyshire S33 6RF
THE A	<b>389000</b> .000000	<b>Nether Moor</b> Figure 3.5 Clough Woodland
	38	Legend         Moorland Boundaries         × - × - × -         Exclusion fence         HLS (sparse planting 5% cover)
Rat	<b>38800</b> .000000	EWGS planting HPMV candidate spare planting 5% TBC) Established woodland
	<b>387000</b> .000000	Drawing by: CW Date: 16/01/2018
EN E		Based upon the ordnance survey Mapping with the permission of The controller of hmso © crown Copyright. All rights reserved. The national trust. Licence no. Al100018591, 2018 0 0.25 0.5 1 Kilometers



cke	<b>39000</b> .000000	High Peak Estate Edale End Hope Derbyshire S33 6RF
R		Nether Moor
F A	<b>389000</b> .000000	Figure 3.6 Soils & Geology (Designations & Trial areas)
	38	Legend
X		Moorland Boundaries
		<ul> <li>Regionally Important Geological Sites</li> </ul>
4		Regionally Important Geological Sites
-		Geological Conservation Review Sites
	00.000000	Experimental Control plot (no treatments)
	388000	Peat depth trial areas
kst		Status
Sarg		Pending
		Complete
1		
22	0	
	387000-00000	
	3870	
		Drawing by: CW Date: 16/01/2018
Ho		Based upon the ordnance survey Mapping with the permission of The controller of hmso © crown Copyright. All rights reserved. The national trust. Licence no. Al100018591, 2018
TAR		0 0.25 0.5 1
1		Kilometers



Ckei	<b>390000</b> .000000	National Trust       High Peak Estate Edale End Hope
K		Nether Moor
F -	<b>389000</b> ,0000000	Figure 3.7 Footpaths and Tracks
100	38	Legend
	<b>000</b> 000000	Moorland Boundaries X — X Exclusion fence Public Right of Way Type + + + Byway Open to All Traffic Bridleway Concessionary OR Defacto Footpaths & Bridleway National Cycle Route
7	38800	Road Used as a Public
/		Consented access
lar		tracks Category, Repairs needed, Priority repair
1		4x4, No repair
2		4x4, Repair needed, (planned)
1		4x4, Repair needed, (not planned)
3200		Occasional Use, No repair, (not planned)
29	0 00 0 0	Occasional Use, Repair needed, (not
X	387000 <sup>.000000</sup>	Footpath repairs needed (not planned)
		Drawing by: CW Date: 16/01/2018
Ho		Based upon the ordnance survey Mapping with the permission of The controller of hmso © crown Copyright. All rights reserved. The national trust. Licence no. Al100018591, 2018
No the		0 0.25 0.5 1
The second		Kilometers



Cke He	<b>39000</b> .000000	High Peak Estate Edale End Hope Derbyshire S33 6RF
The seal		Nether Moor
E	<b>389000</b> ,000000	Figure 3.8 Archeaology and Scheduled Ancient Monuments
2	38	Legend
1		Moorland Boundaries
		Scheduled Ancient Monuments
9		Archaeology feature (HBSMR) Feature type
	00000	UELS feature
	000888000 °00	HLS (UD13) feature
7	3	
Ban		
1		
TA	0.00	
	387000 <sup>.00000</sup> 0	
	3	Drawing by: CW Date: 19/01/2018
Ho		Based upon the ordnance survey Mapping with the permission of The controller of hmso © crown Copyright. All rights reserved. The national trust. Licence no. Al100018591, 2018
NAR A		0 0.25 0.5 1
aug -		Kilometers