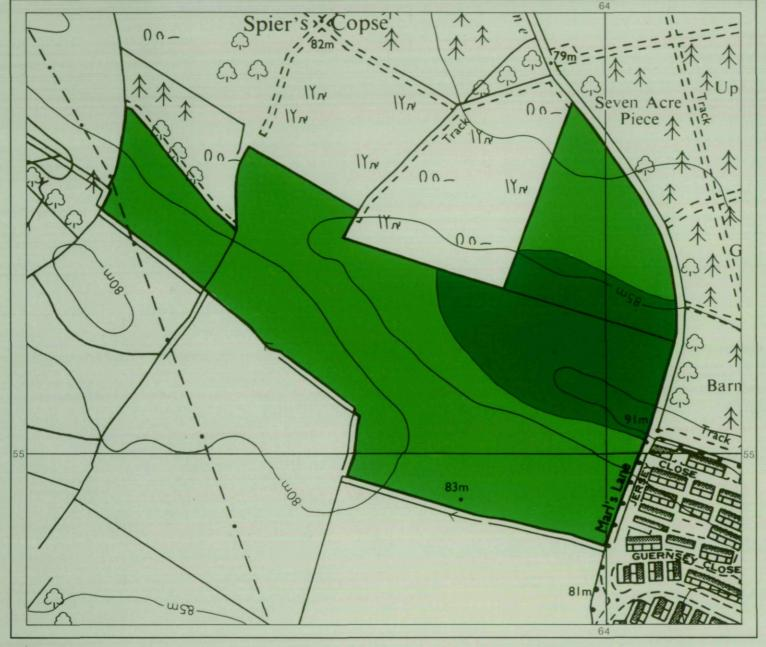
Basingstoke and Deane Local Plan Site 4: Land East of Popley Fields



Agricultural Land Classification

AGRICULTURAL LAND

Grade	Quality	Area	% of Total
Grade 1 Not present	excellent	ha	%
Grade 2 Not present	very good	ha	%
Grade 3a	good	5.2 ha	23.8%
Grade 3b	moderate	16.6 ha	76.2%
Grade 4 Not present	poor	ha	%
Grade 5 Not present	very poor	ha	%

Total area of agricultural land surveyed 21.8 ha

Agricultural buildings	ha
Woodland	ha
Not surveyed	ha

NON-AGRICULTURAL LAND

Not present

Not present

and	predominantly in urban use	ha
and	in non-agricultural use	ha

Total area of site 21.8 ha

For further information consult "Agricultural Land Classification of England and Wales (Revised guidelines and criteria for grading the quality of agricultural land)", M.A.F.F., 1988.

SOURCE MAPS

SU 65 NW SU 65 SW



Surveyed by the Resource Planning Team 8/93
Map compiled and produced by the Cartographic Unit,
Resource Planning Team, Guildford Statutory Group,
Agricultural Development and Advisory Service.
Reference no. 1501/148/93 MAFF Reference no.EL 15/144

Ordnance Survey information reproduced with the sanction of the Controller, H.M.S.O.

Reproduction of this map in whole or in part is prohibited without the prior permission of M.A.F.F.

This map is accurate only at the scale shown.

0

100

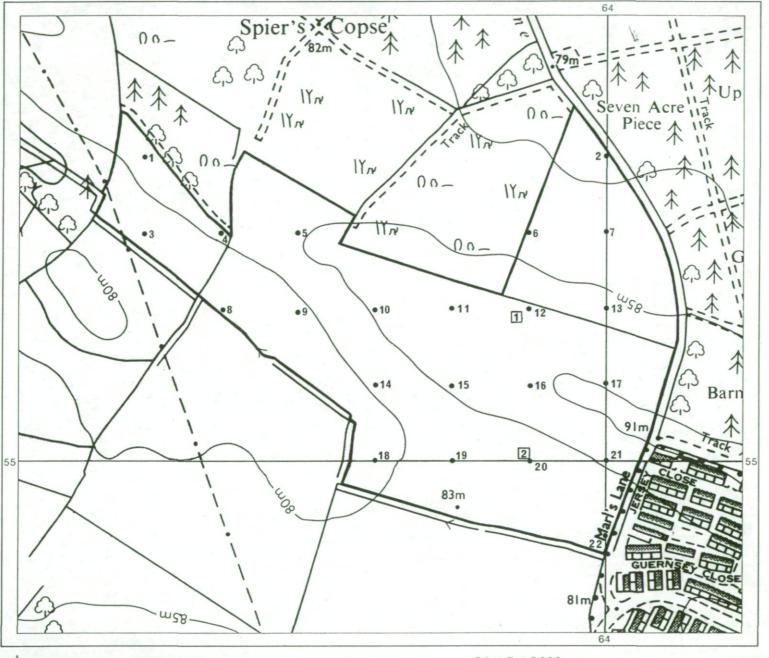
SCALE 15000 200

300

400

500 This map is

Basingstoke and Deane Local Plan Site 4: Land East of Popley Fields



Location of Auger Borings

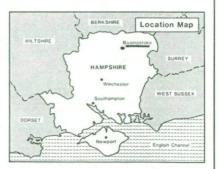
Auger boring

Profile pit

Surveyed by the Resource Planning Team 8/93
Map compiled and produced by the Cartographic Unit,
Resource Planning Team, Guildford Statutory Group,
Agricultural Development and Advisory Service.
Reference no. 1501/148/93 MAFF Reference no.EL 15/144

SOURCE MAPS

SU 65 NW SU 65 SW



Ordnance Survey information reproduced with the sanction of the Controller, H.M.S.O.

Reproduction of this map in whole or in part is prohibited without the prior permission of M.A.F.F.

This map is accurate only at the scale shown.



SCALE 1:5.000 00 0 100 200 300 400 500 Metres