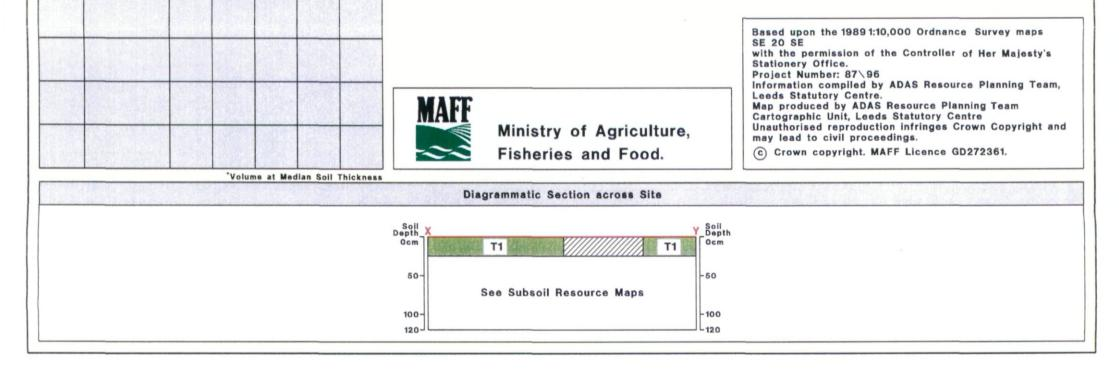
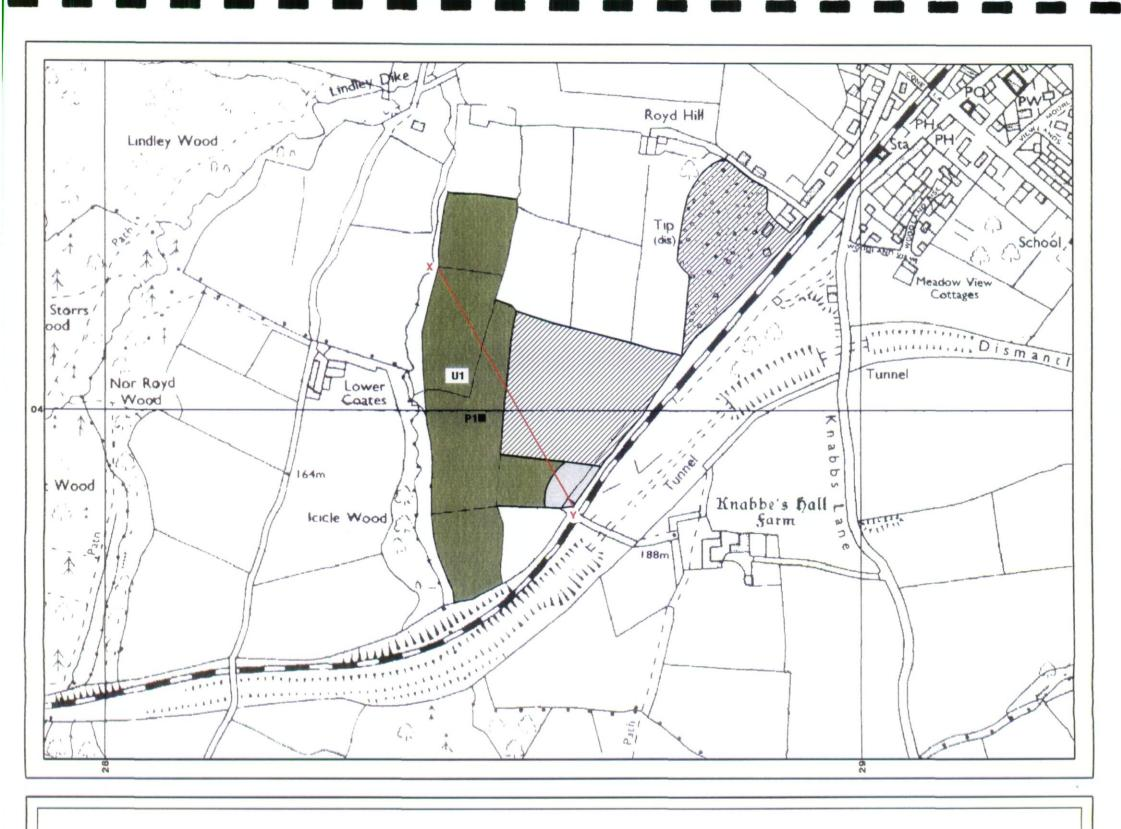


FORMER	WEST	SILKSTONE	COLLIERY	0.C.C.S.
--------	------	-----------	----------	----------

**Topsoil Resource Map** 

Unit	Soli Texture	Soll Min	Thickness Median	STREET, STREET	Area (ha)	Volume' (000m3)	No Soil Resources (Spoil Heap)		100	0	Scale - 1:5,000 100	200	300
T1	Medium ∖Heavy	19	25	40	5.8	14.5	Soil Pits	■ P1	Metres		· · · · · · · · · · · · · · · · · · ·		

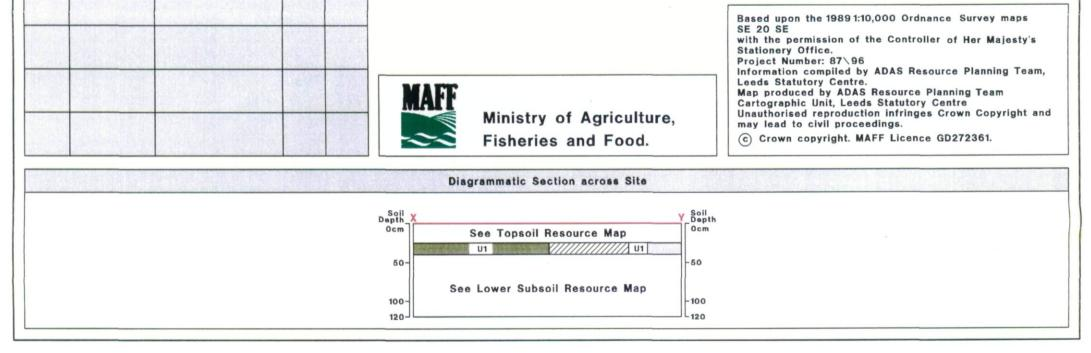


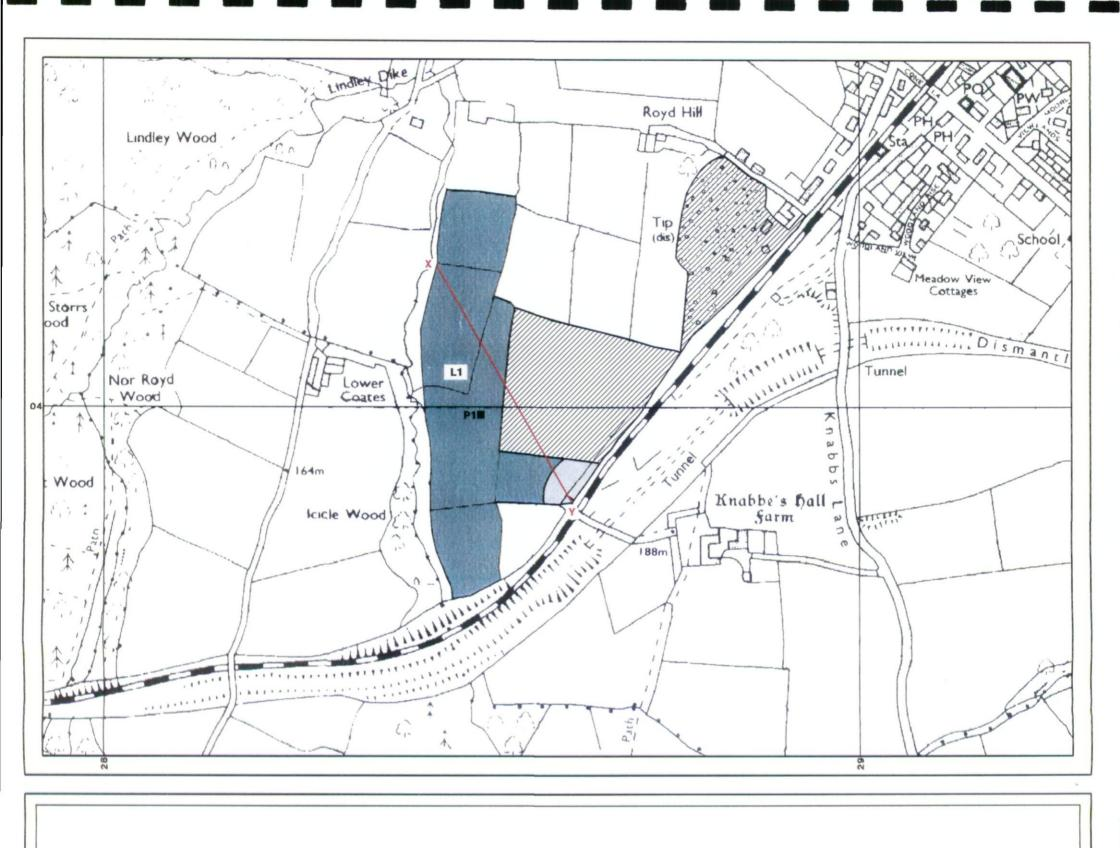


## FORMER WEST SILKSTONE COLLIERY O.C.C.S.

Upper Subsoil Resource Map

Unit	Soil Texture	Mean Soil Thickness(cm.)	Area (ha)	Volume' (000m3)	No Soil Resources (Spoil Heap)		100 0	Scale - 1:5,000 100	200 300
<b>U1</b>	Heavy	15	5.5	8.3	Weathering Sandstone		Metres	-	
					Soil Pits	■ P1			
STR.				100					





## Lower Subsoil Resource Map

Unit	Soll Texture	Mean Soil Thickness(cm.)	Area (ha)	Volume' (000m3)	No Soil Resources (Spoil Heap)		Scale - 1:5,000 100 0 100 200 300
L1	Heavy	80	5.5	44	Weathering Sandstone		Metres
	Pl sal				Soil Pits	■ P1	
		1 7 A. C. C. C. S.					-

