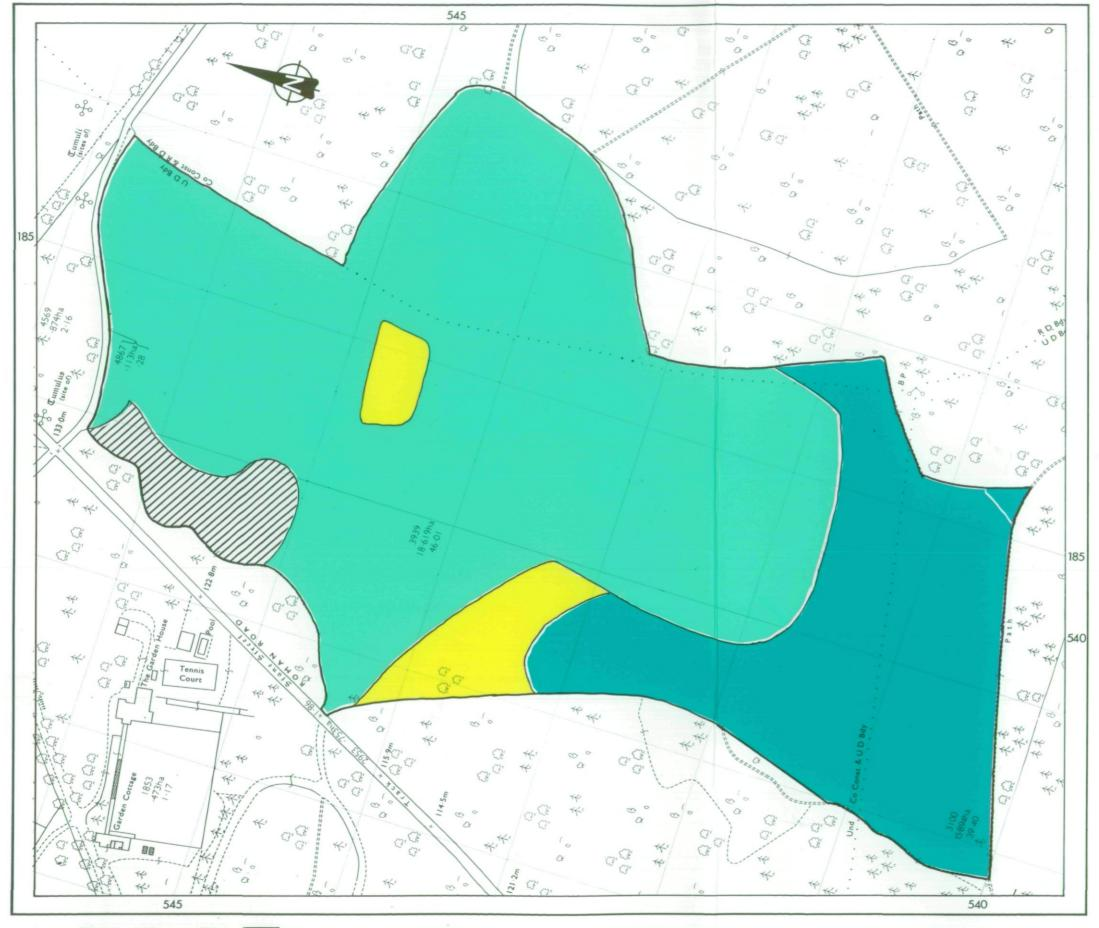
## The Ruins, Cherkley Estate, Leatherhead



A D A S

Ministry of Agriculture, Fisheries and Food.

Agricultural Development and Advisory Service.

SCALE 1:2.500 100 50 0 100 Metres

### Agricultural Land Classification

#### AGRICULTURAL LAND

Grade		Quality	Area	% of	Total
Grade 1	Not present	excellent		ha	%
Grade 2	Not present	very good		ha	%
Grade 3a		good	4.37	ha	67 %
Grade 3b		moderate	0.91	ha	6 %
Grade 4		poor	10.82	ha	27 %
Grade 5	Not present	very poor		ha	%
Total area o	of agricultu	ral land		ha	

Woodland Not present

NON-AGRICULTURAL LAND

Land predominantly in urban use

Land in non-agricultural use

Agricultural buildings

Not surveyed

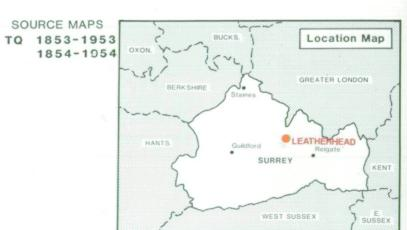
Total area of site

16.74 ha

Not present

Not present

For further information consult "Agricultural Land Classification of England and Wales (Revised guidelines and criteria for grading the quality of agricultural land)", M.A.F.F., 1988.



Surveyed by the Resource Planning Group 4/89
Map compiled and produced by the Cartographic Unit,
Farm and Countryside Service, South East Region, Reading.
Reference no. 07/89

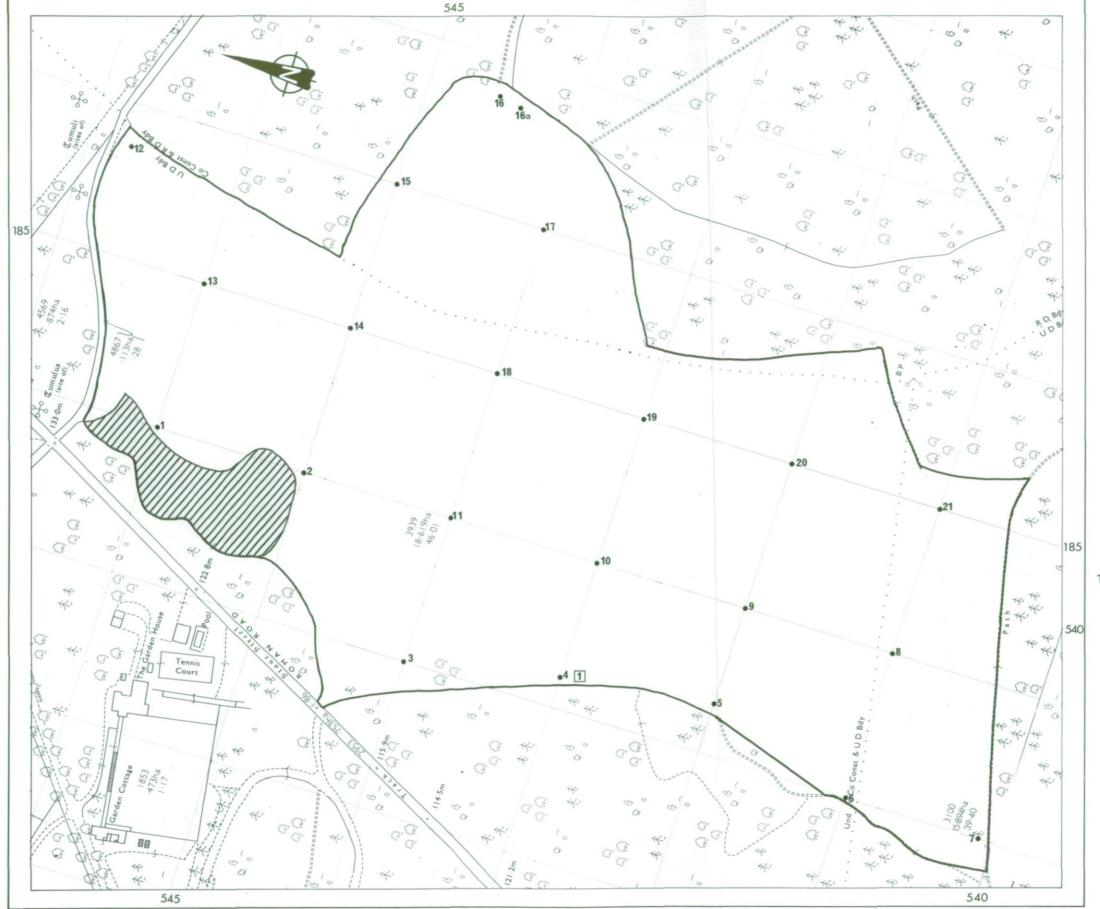
Ordnance Survey information reproduced with the sanction of the Controller, H.M.S.O.

Reproduction of this map in whole or in part is prohibited without the prior permission of M.A.F.F.

This map is accurate only at the scale shown.

© Crown Copyright reserved 1989.

# The Ruins, Cherkley Estate, Leatherhead



## **Location of Auger Borings**

•5 Auger boring

2 Profile pit

Not surveyed

Surveyed by the Resource Planning Group 4/89
Map compiled and produced by the Cartographic Unit,
Farm and Countryside Service, South East Region, Reading.

Reference no. 07/89

SOURCE MAPS TQ 1853-1953 1854-1954



Ordnance Survey information reproduced with the sanction of the Controller, H.M.S.O.

Reproduction of this map in whole or in part is prohibited without the prior permission of M.A.F.F.

This map is accurate only at the scale shown.

A D A S

Agricultural Development and Advisory Service.

