




Agricultural Land Classification

Hampshire Minerals Plan Site 8: The Triangle, Ridge



Scale 1:10,000

100 200 300 400 500 600 700 800 900

Further details contained in MAFF (1988) Agricultural Land Classification of England and Wales - Revised guidelines and criteria for grading the quality of agricultural land. MAFF (Publications), London SE99 7TP.

The information is accurate at the base map scale but any enlargement would be misleading.

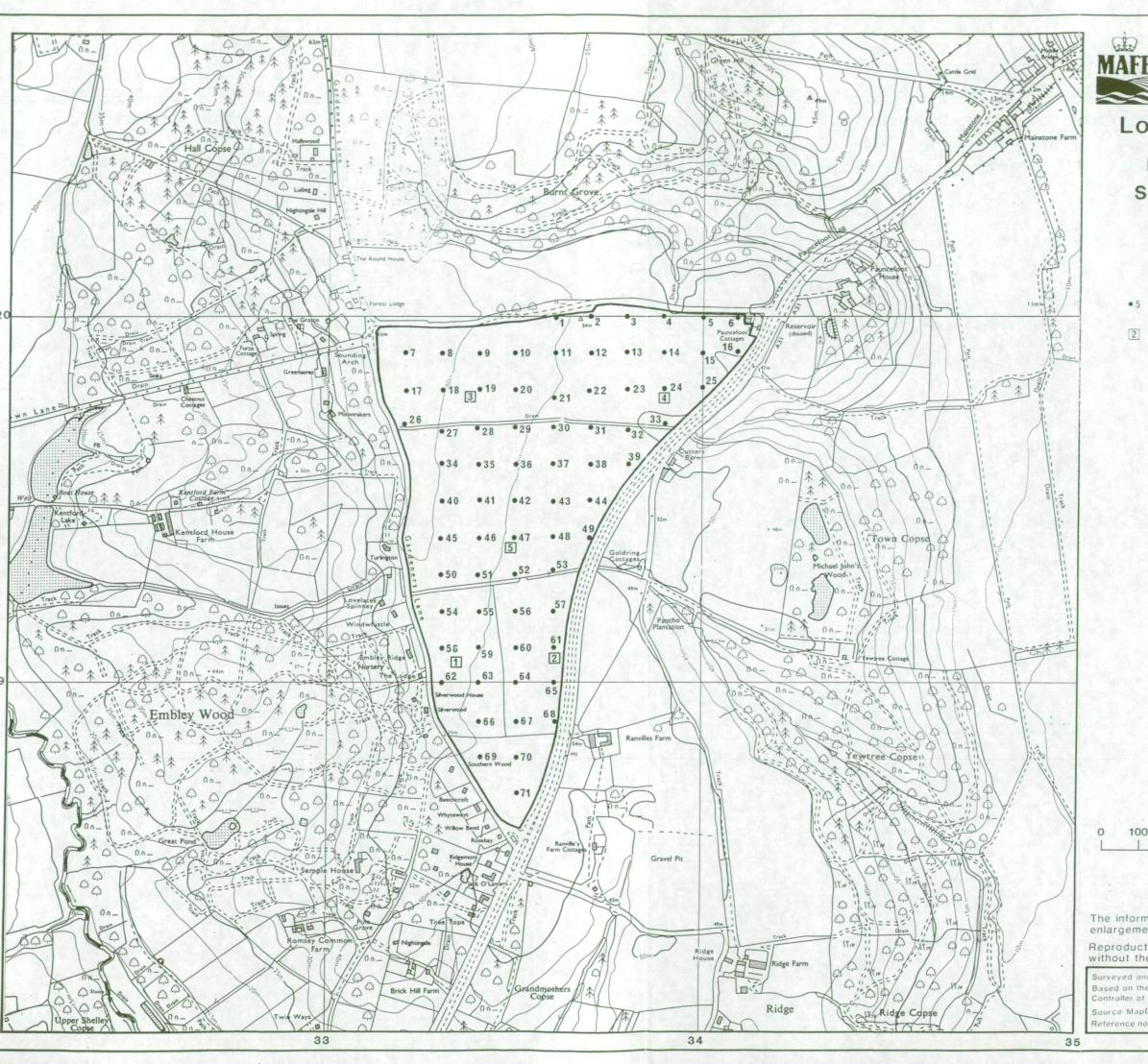
Reproduction in whole or part by any means is prohibited without the prior permission of MAFF.

Based on the 89/92 Ordnance Survey 10,000 map with the permission of the Controller of her Majesty's Stationery Office.

Source Map(s): SU 32 SW, SU 31 NW

Reference no. 1512/212/93

EL 15/107 © Crown Copyright Reserved 1993






Location of Auger Borings

Hampshire Minerals Plan Site 8: The Triangle, Ridge

Auger boring

Profile pit



The information is accurate at the base map scale but any enlargement would be misleading.

Reproduction in whole or part by any means is prohibited without the prior permission of MAFF.

Surveyed and drawn by the Resource Planning Team, ADAS Statutory Unit, Guildford.

Based on the 89/92 Ordnance Survey 10,000 map with the permission of the

Controller of her Majesty's Stationery Office.

Source Map(s): SU 32 SW, SU 31 NW

eference no. 1512/212/93 EL 15/10

EL 15/107 Crown Copyright Reserved 1993