





## **Agricultural Land Classification**

## Hardwick, Plymouth

	Le		
Area (ha)			
0.0		1	Grade 1
0.0		2	Grade 2
, 0.0		3a	Grade 3a
54.2		3b	Grade 3b
5.0		4	Grade 4
9.1		5	Grade 5
nd 13.0			
53.4			
	_	_	
ea 81.3	Total agricultural land area		
ea 134.7	Not prese		
T			

Further details contained in MAFF (1988) Agricultural Land Classification of England and Wales - Revised guidelines and criteria for grading the quality of agricultural land. MAFF (Publications), London SE99 7TP.

The information is accurate at the base map scale but any enlargement would be

Reproduction in whole or in part by any means is prohibited without the prior permission of MAFF.

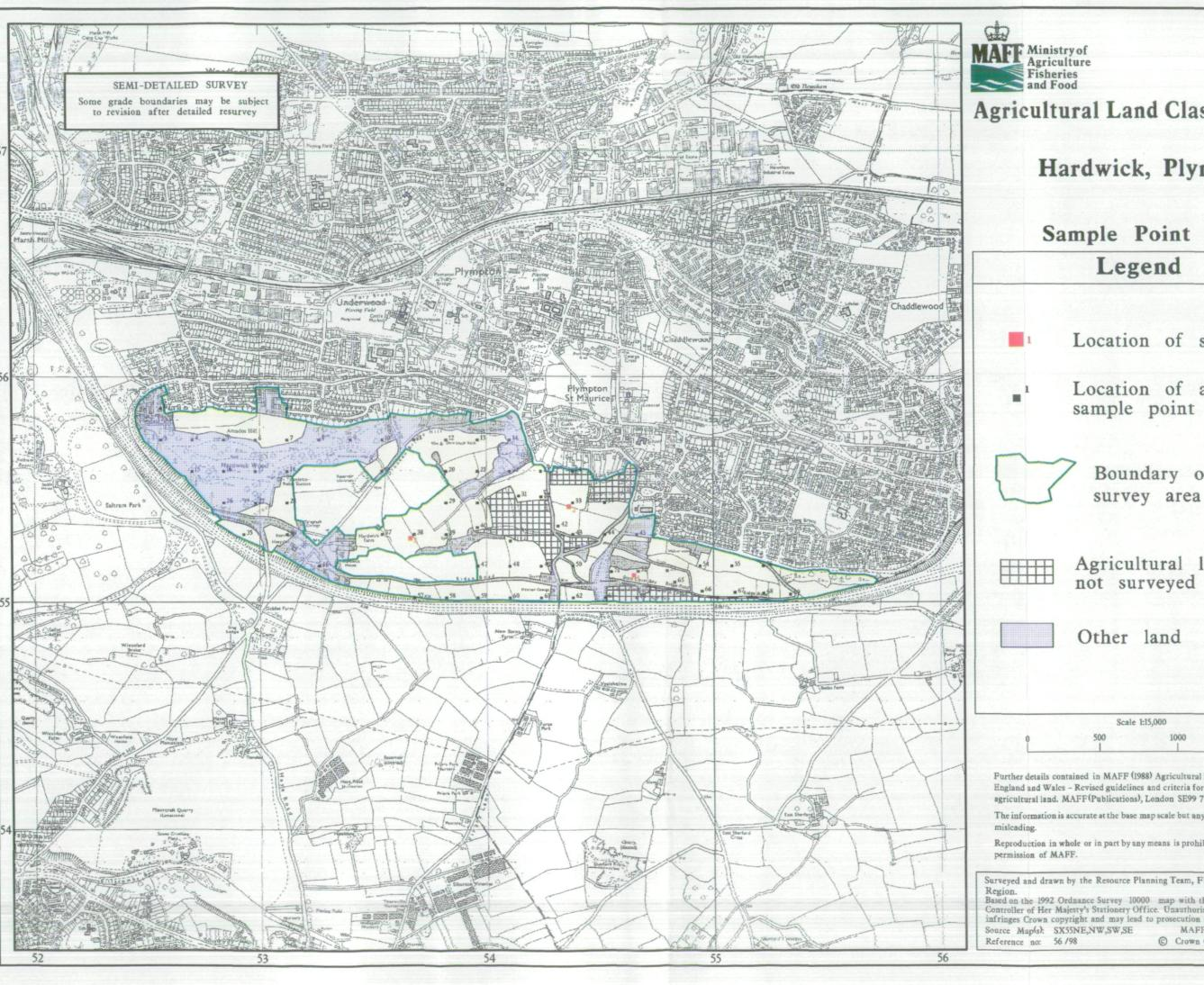
Surveyed and drawn by the Resource Planning Team, FRCA Western

Region.

Based on the 1992 Ordnance Survey 10000 map with the permission of the Controller of Her Majesty's Stationery Office. Unauthorised reproduction infringes Crown copyright and may lead to prosecution or civil proceedings.

Source Map(s): SX55NE,NW,SW,SE MAFF Licence No: GD272: MAFF Licence No: GD272361 Reference no: 56/98

© Crown Copyright Reserved 1998

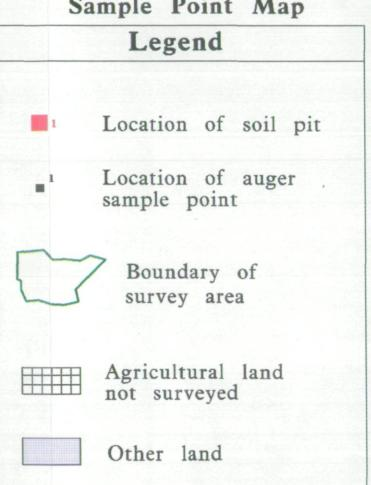





## **Agricultural Land Classification**

Hardwick, Plymouth

Sample Point Map





Further details contained in MAFF (1988) Agricultural Land Classification of England and Wales - Revised guidelines and criteria for grading the quality of agricultural land. MAFF(Publications), London SE99 7TP.

The information is accurate at the base map scale but any enlargement would be

Reproduction in whole or in part by any means is prohibited without the prior

Surveyed and drawn by the Resource Planning Team, FRCA Western

Region.

Reg MAFF Licence No: GD272361

© Crown Copyright Reserved 1998