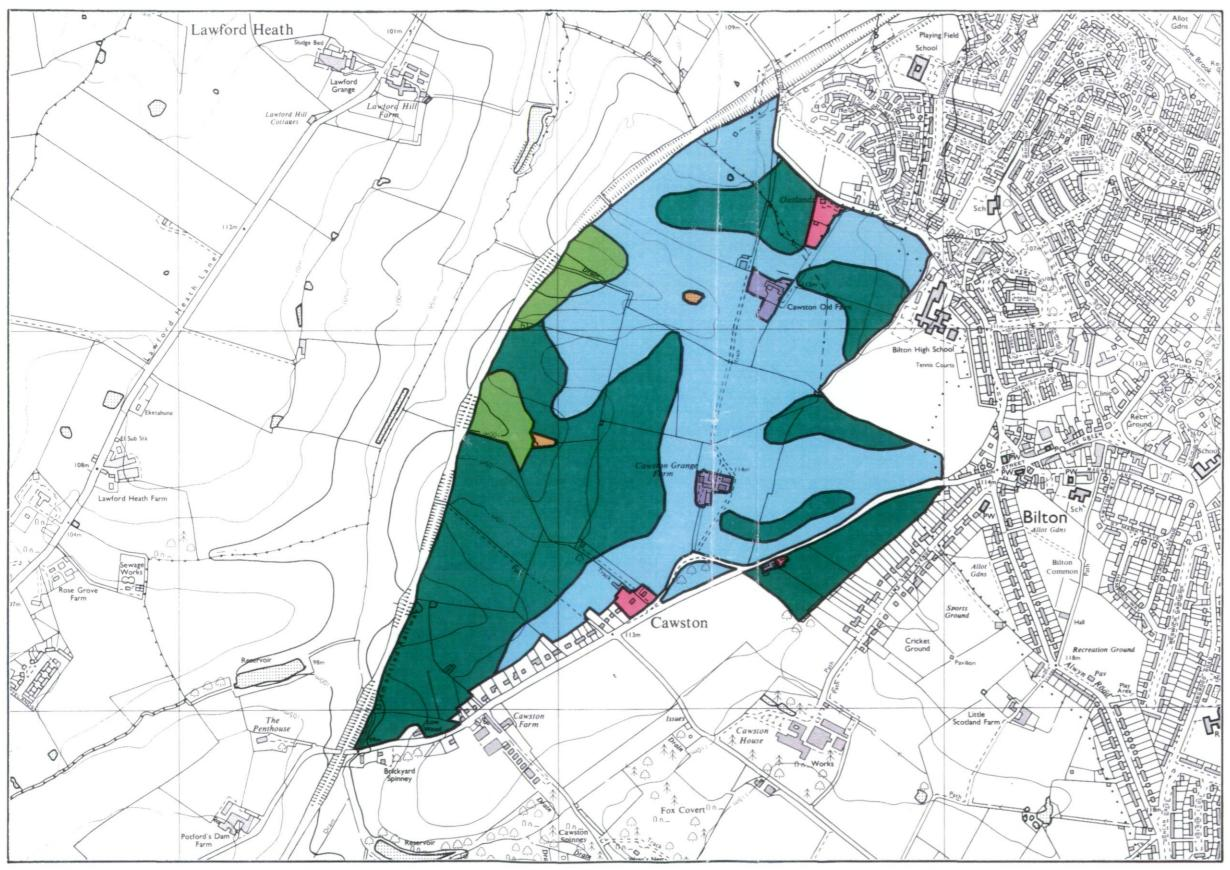
AGRICULTURAL LAND CLASSIFICATION CAWSTON

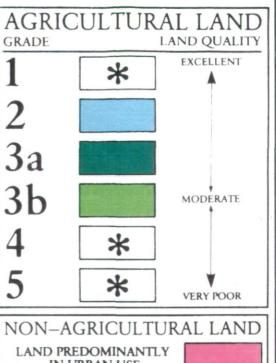


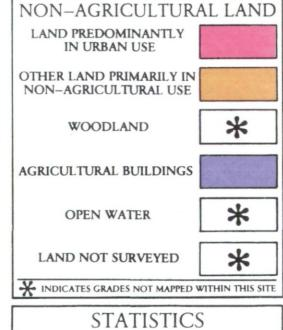
ADAS
FOOD, FARMING, LAND & LEISURE





Ordnance Survey maps reproduced with the permission of the controller, HMSO. © Crown Copyright Reserved 1992

This map is accurate only at base map scale. Any enlargement would be misleading.









SOURCE MAPS SP47NW