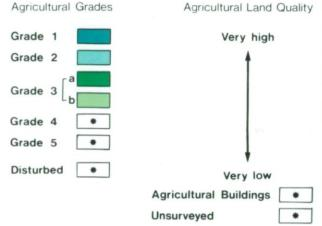


Agricultural Land Classification (Irrigated) Frating Hall, Essex

AGRICULTURAL LAND



NON AGRICULTURAL LAND

Land predominantly in urban use
Other land primarily in non-agricultural use



* Land in this category does not occur on this map

SOURCE MAPS Base maps taken from the O.S. Sheets **TM 02** SE

This map is accurate only at the scale shown. Any enlargement could be misleading

Scale 1:10 000

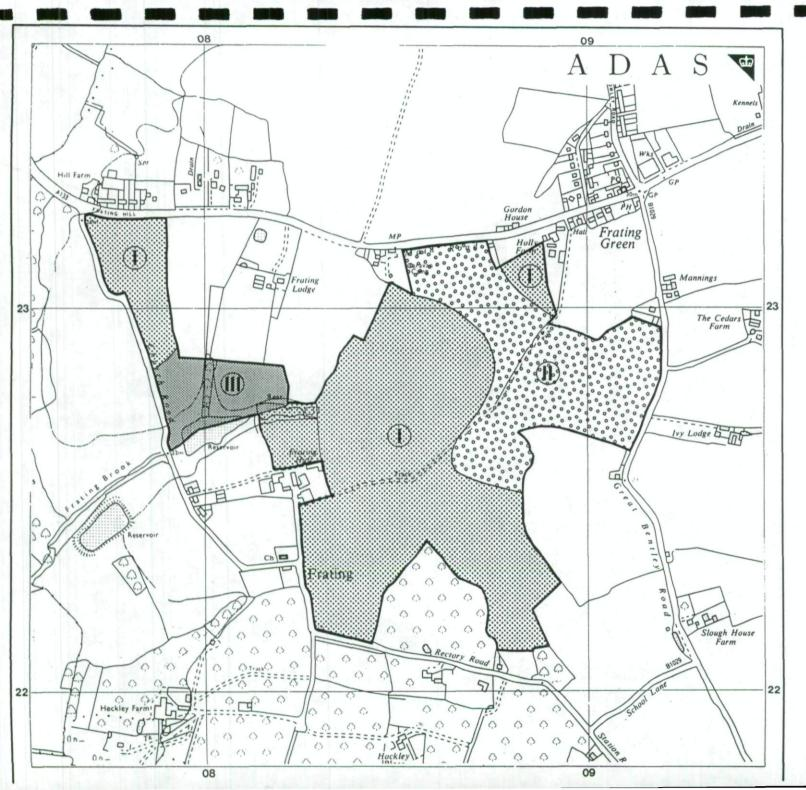
100 0 100 200 300 400 500

Metres

Ordnance Survey maps reproduced with the permission of the Controller H.M.S.O.

6 Crown Copyright reserved 1989

Drawn by the Cartographic Unit, Farm & Countryside Service, M.A.F.F. Cambridge.Ref. C/58/89



DISTRIBUTION OF SOIL TYPES Frating Hall, Essex

SOURCE MAPS Base maps taken from the O.S. Sheets TM 02 SE

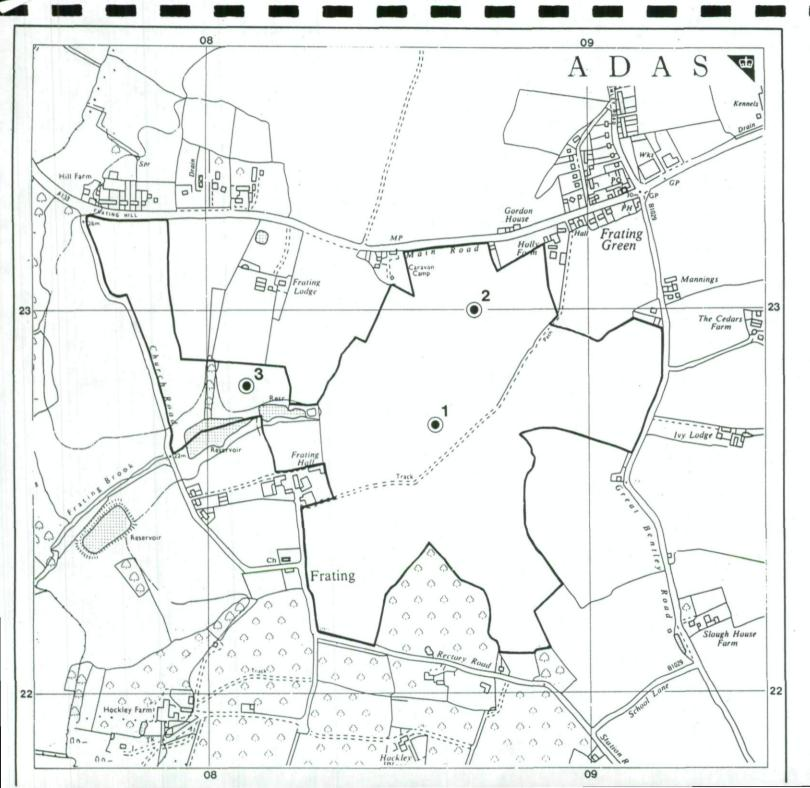
This map is accurate only at the scale shown. Any enlargement could be misleading

Scale 1:10 000 100 0 100 200 300 400 500 Metres

Ordnance Survey maps reproduced with the permission of the Controller, H.M.S.O.

© Crown Convertel reserved 1989

Drawn by the Cartographic Unit. Farm & Countryside Service, M.A.F.F. Cambridge.Ref. C/58/89



Agricultural Land Classification
Frating Hall, Essex

Location of soil pit

SOURCE MAPS Base maps taken from the O.S. Sheets **TM 02 SE**

This map is accurate only at the scale shown. Any enlargement could be misleading

Scale 1:10 000

00 0 100 200 300 400 500

Metres

Ordnance Survey maps reproduced with the permission of the Controller H.M.S.O.

© Crown Copyright reserved 1989

Drawn by the Cartographic Unit. Farm & Countryside Service. M.A.F.F. Cambridge.Ref. C/58/89