



### Agricultural Land Classification

Vale of the White Horse Local Plan Land around Faringdon Semi-detailed survey

Legend			
		Quality	Area (ha)
Grade 1		Excellent	Nil
Grade 2		Very Good	8.4
Grade 3a		Good	21.5
Grade 3b		Moderate	95.7
Grade 4		Poor	2.0
Grade 5	*	Very Poor	Nil
	24	Agricultural land not surveyed	Nil
		Other land	5.2
		Site Boundary	
		Total survey area	127.6
	* Not pres	Total site area	132.8
Scalc 1:15,000 200 0 200 400 600 800			

Further details contained in MAFF (1988) Agricultural Land Classification of England and Wales - Revised guidelines and criteria for grading the quality of agricultural land. MAFF (Publications), London SE99 7TP.

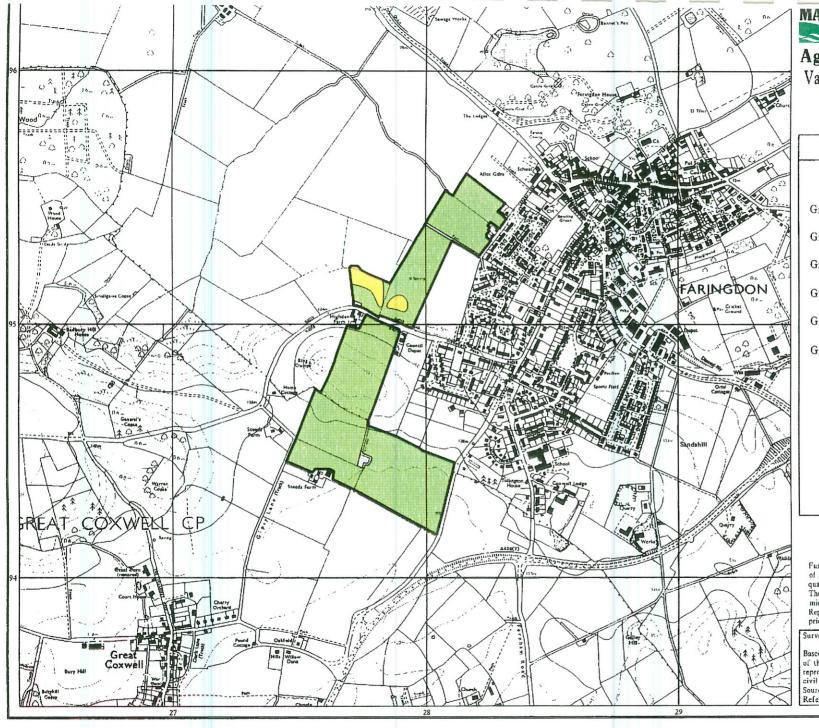
The information is accurate at the base map scale but any enlargement would be misleading.

Reproduction in whole or in part by any means is prohibited without the prior

Surveyed and drawn by the Resource Planning Team, FRCA, Reading.

Based on the 1980 Ordnance Survey 1:10,000 map with the permission of the Controller of Her Majesty's Stationery Office. Unauthorised reproduction infringes Crown copyright and may lead to prosecution or civil proceedings.

Source Map(s): SU29NE, SE, SU39NW, SW MAFF Licence No: GD272361 Reference no: 3304/026/99 © Crown Copyright Reserved 1999





#### Agricultural Land Classification Vale of the White Horse Local Plan Land to the west of Faringdon

Semi-detailed survey

Legend			
		Quality	Area (ha)
Grade 1	*	Excellent	Nil
Grade 2	1121	Very Good	Nil
Grade 3a	*	Good	Nil
Grade 3b		Moderate	36.2
Grade 4		Poor	1.4
Grade 5		Very Poor	Nil
	-	Agricultural land not surveyed	Nil
		Other land	0.5
	-	Site Boundary	
		Total survey area	37.6
	* Not pres	Total site area	38.1
Scale - 1:15,000			

Further details contained in MAFF (1988) Agricultural Land Classification of England and Wales - Revised guidelines and criteria for grading the quality of agricultural land. Maff (publications), London SE99 7TP. The information is accurate at base map scale but any enlargement would be

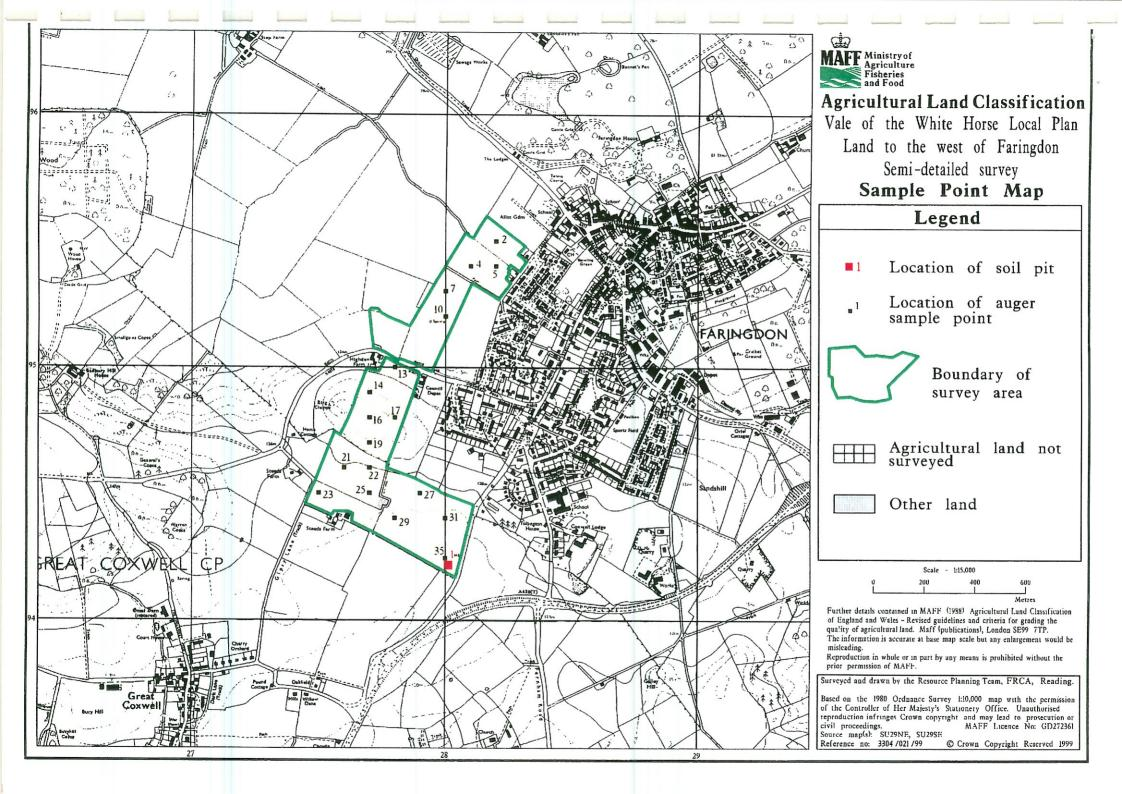
Reproduction in whole or in part by any means is prohibited without the prior permission of MAFF.

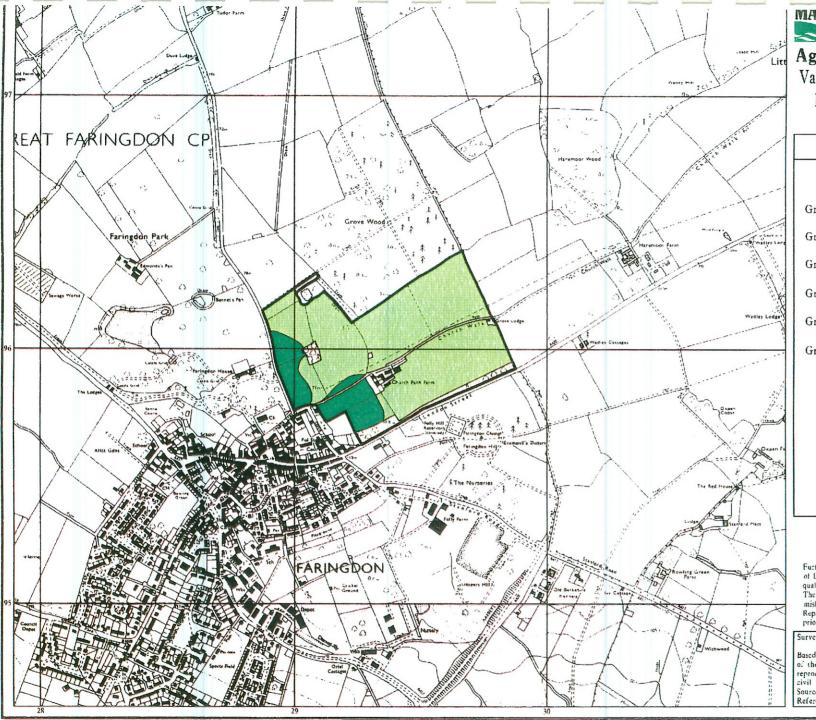
Surveyed and drawn by the Resource Pianning Team, FRCA, Reading

Based on the 1980 Ordnance Survey 1:10,000 map with the permission of the Controller of Her Majesty's Stationery Office. Unauthorised reproduction infringes Crown copyright and may lead to prosecution or civil proceedings.

MAFF Licence No. GD272361 civil proceedings.
Source map(s): SU29NE, SU29SE
Reference no: 3304/021/99

© Crown Copyright Reserved 1999







# Agricultural Land Classification Vale of the White Horse Local Plan Land to the north of Faringdon Semi-detailed survey

Legend				
		Quality	Area (ha)	
Grade 1	*	Excellent	Nil	
Grade 2	*	Very Good	Nil	
Grade 3a		Good	6.1	
Grade 3b		Moderate	31.7	
Grade 4	2/4	Poor	Nil	
Grade 5	**	Very Poor	Nil	
		Agricultural land	Nil	
		Other land	4.1	
		Site Boundary		
		Total survey area	37.8	
	* Not pres	Total site area	41.9	

	Scale -	1:15.000	
)	200	400	600
			Merres

Further details contained in MAFF (1988) Agricultural Land Classification of England and Wales - Revised guidelines and criteria for grading the quality of agricultural land. Maff (publications), London SE99 7TP. The information is accurate at base map scale but any enlargement would be misleading.

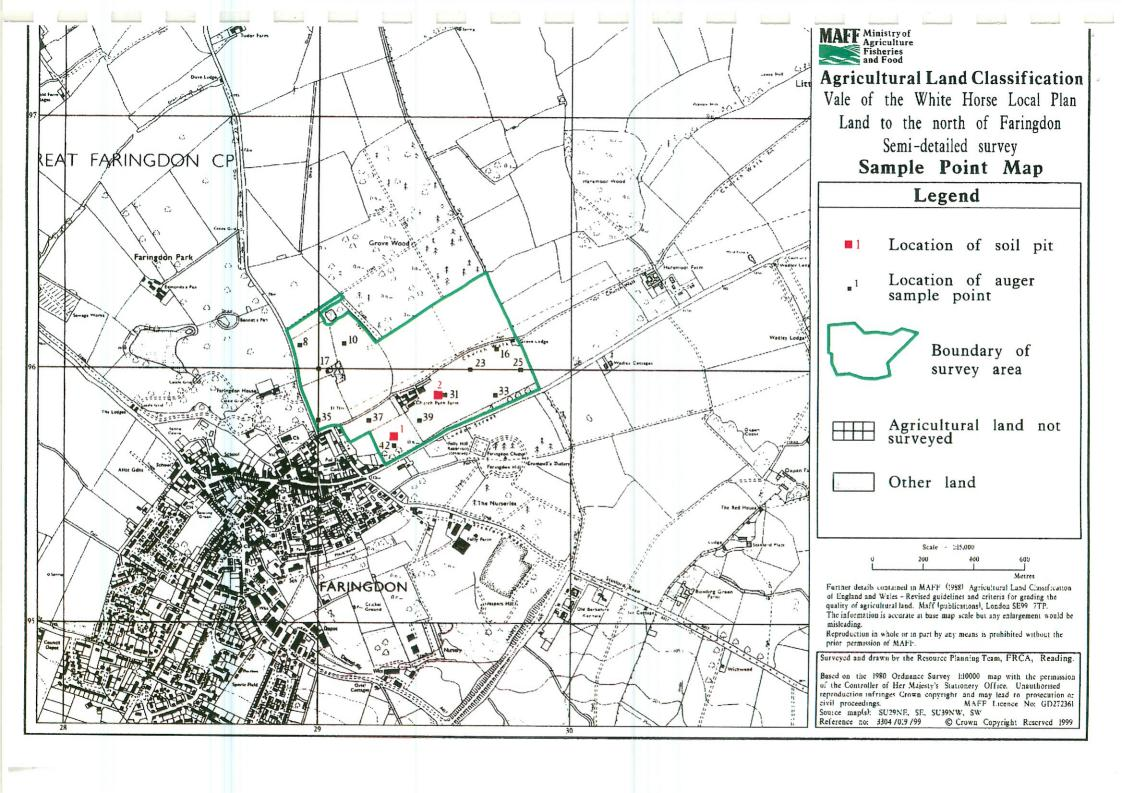
Reproduction in whole or in part by any means is prohibited without the prior permission of MAFF.

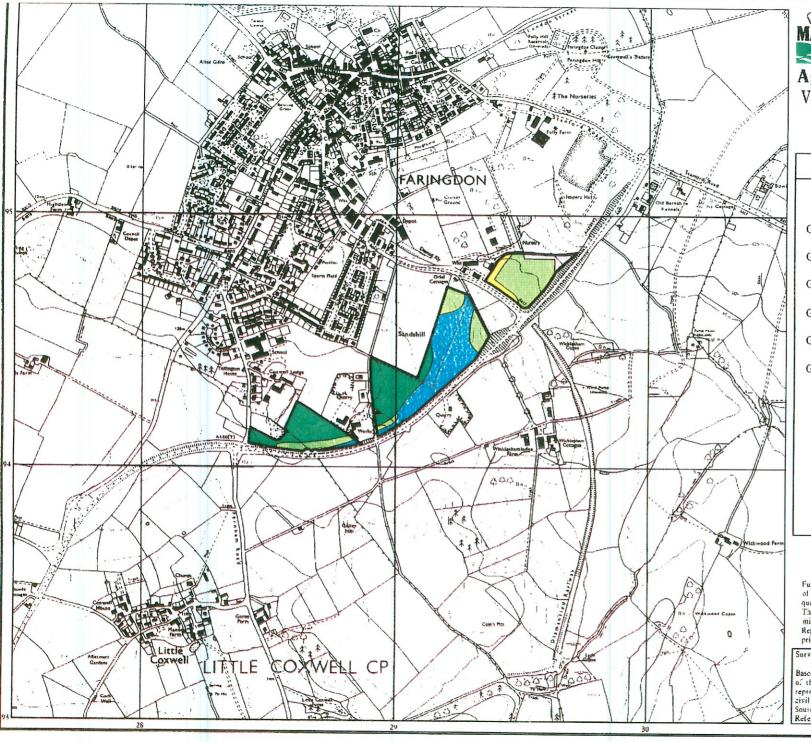
#### Surveyed and drawn by the Resource Planning Team, FRCA, Reading

Based on the 1980 Ordnance Survey 1:10000 map with the permission of the Controller of Her Majesty's Stationery Office. Unauthorised reproduction infringes Crown copyright and may lead to prosecution or civil proceedings.

MAFF Licence No: GD272361
Source map(s): SU29NE, SE, SU39NW, SW

Reference no: 3304 /019 /99 © Crown Copyright Reserved 1999







## Agricultural Land Classification Vale of the White Horse Local Plan Land to the south of Faringdon Semi-detailed survey

Legend			
		Quality	Area (ha)
Grade 1	*	Excellent	Nil
Grade 2		Very Good	6.0
Grade 3a		Good	6.4
Grade 3b		Moderate	5.7
Grade 4		Poor	0.6
Grade 5	180	Very Poor	Nil
		Agricultural land	Nil
		Other land	0.6
		Site Boundary	
		Total survey area	18.7
	<sup>13</sup> Not prese	Total site area	19.3
Scale - 1:15,000			

Scale - 1:15,000 0 200 400 600 L J Metre

Further details contained in MAFF (1988) Agricultural Land Classification of England and Waies - Revised guidelines and criterio for grading the quality of agricultural land. Maff (publications), London SE99 7TP. The information is accurate at base map scale but any enlargement would be misleading.

Reproduction in whole or in part by any means is prohibited without the prior permission of MAFF.

Surveyed and drawn by the Resource Planning Team, FRCA, Reading

Based on the 1993 Ordnance Survey Ei0.000 map with the permission of the Controller of Her Majesty's Stationery Office. Unauthorised reproduction infringes Crown copyright and may lead to prosecution of civil proceedings.

MAFF Licence No: GD272361 Source map(s): SU29NF, SF, SU39NW, SW
Reference no: 3304 /020 /99

© Crown Copyright Reserved 1999