



Agricultural Land Classification

THE LINGS QUARRY STAINFORTH

Legend							
		Quality	Area (ha)				
Grade 1		Excellent	Nil				
Grade 2	*	Very Good	Nil				
Grade 3a		Good	2.9				
Grade 3b		Moderate	57.3				
Grade 4	*	Poor	Nil				
Grade 5		Very Poor	Nil				
	*	Agricultural land not surveyed	Nil				
		Other land	7.3				
		Boundary of survey area					
	60.2						
		Total survey area	67.5				
	* Not prese	ent within survey area					

		Scale 1:5,000		
100	0	100	200	300
1 1 1				
				Metres

Further details contained in MAFF (1988) Agricultural Land Classification of England and Wales – Revised guidelines and criteria for grading the quality of agricultural land. MAFF (Publications), London SE99 7TP.

The information is accurate at the base map scale but any enlargement would be misleading.

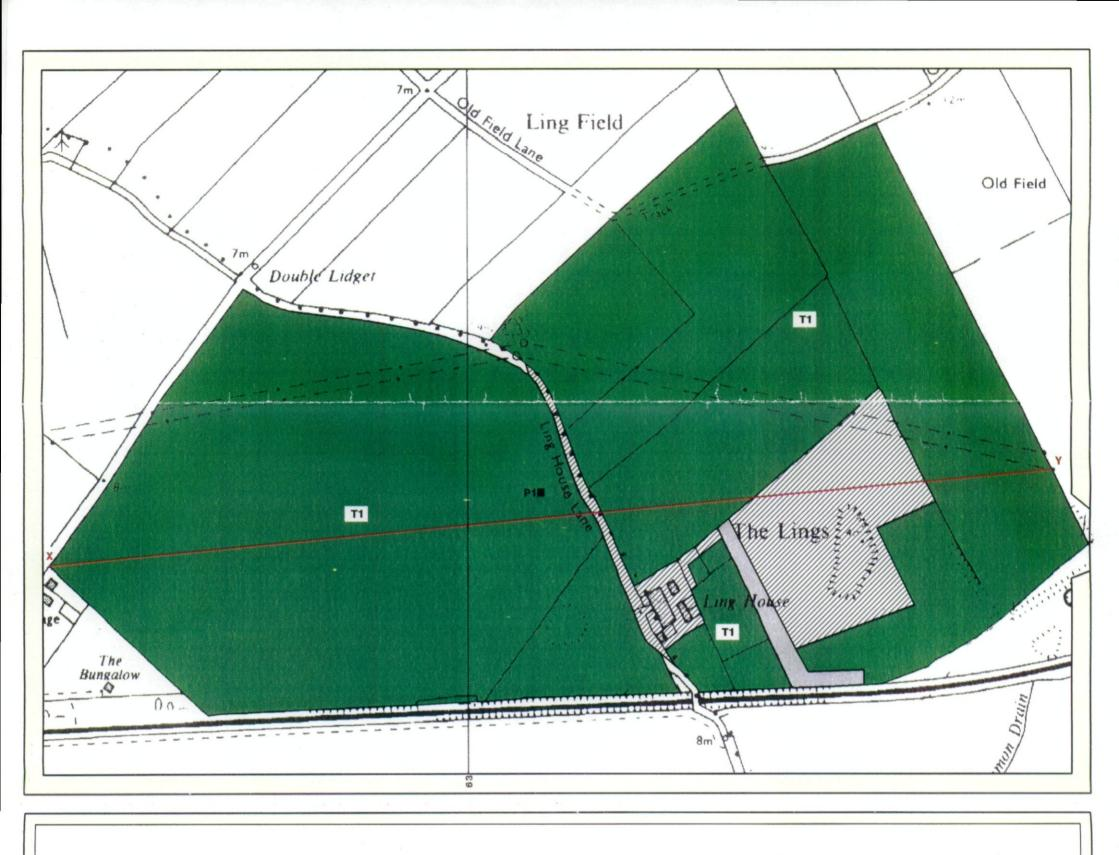
Reproduction in whole or in part by any means is prohibited without the prior permission of MAFF.

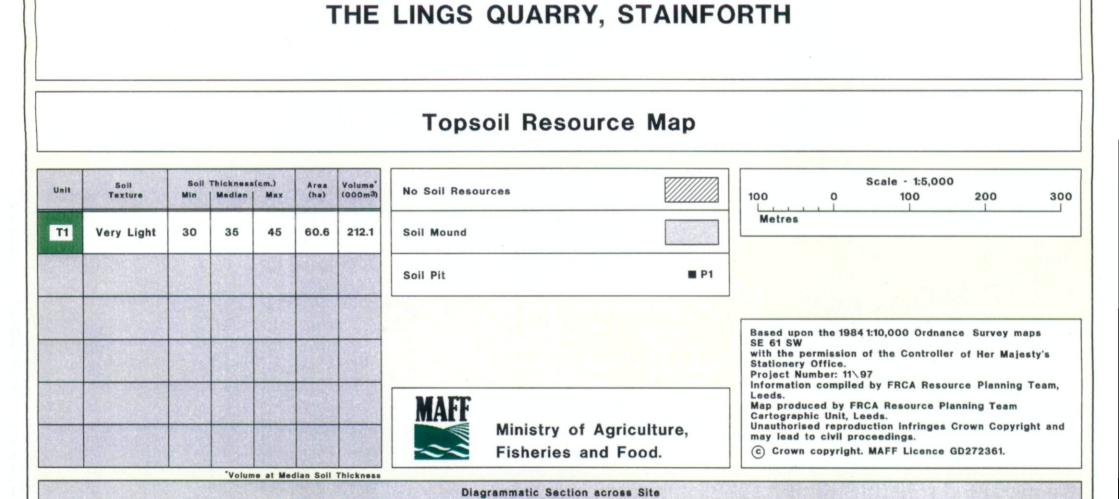
Surveyed and drawn by the Resource Planning Team, FRCA Leeds.

Based on the 1984 Ordnance Survey 1:10,000 map with the permission of the Controller of Her Majesty's Stationery Office. Unauthorised reproduction infringes Crown copyright and may lead to prosecution or civil proceedings.

Source Map(s): SE 61 SW MAFF Licence No: GD272361

Reference no: 11/97 © Crown Copyright Reserved 1997





See Subsoil Resource Map

T1

T1

-50

100

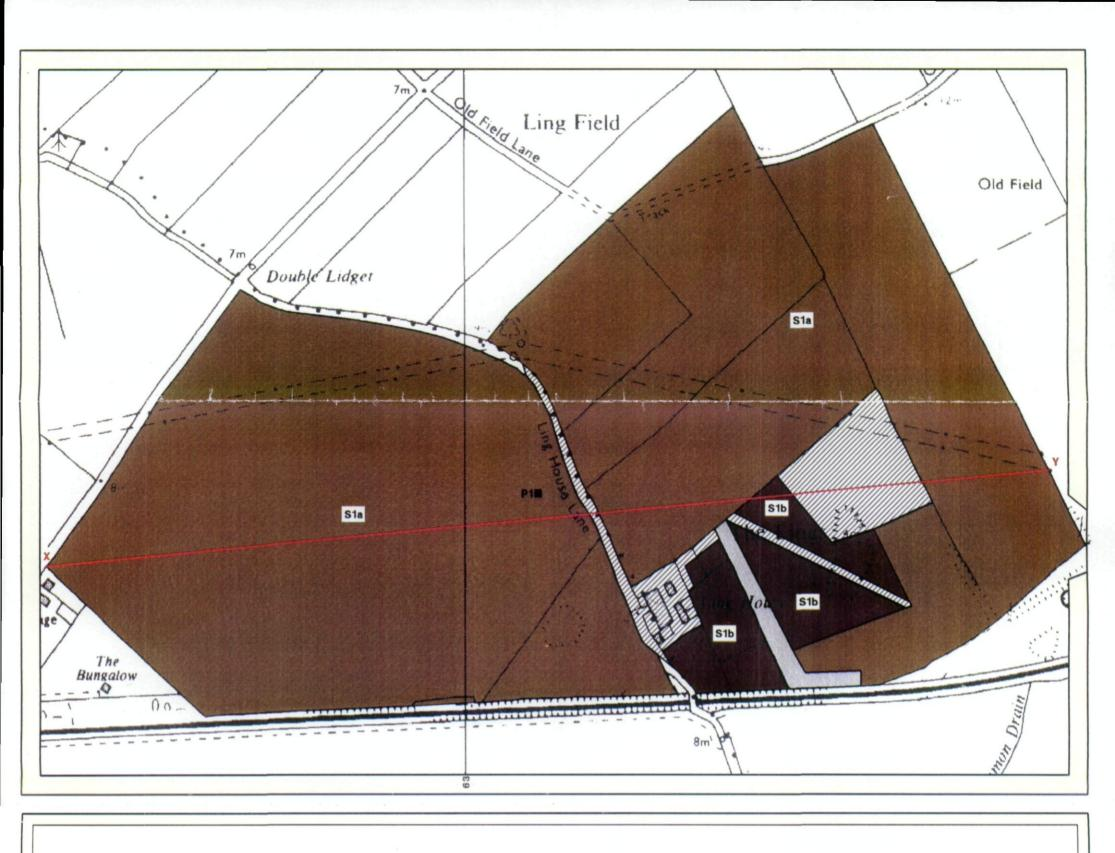
120

T1

50-

100

120-



THE LINGS QUARRY, STAINFORTH

Subsoil Resource Map

Unit	Soil Texture	Mean Soil Thickness(cm.)	Area (ha)	Volume* (000m3)	No Soil Resources	Scale - 1:5,000 100 0 100 200 3
S1a	Very Light	84	58.8	493.9	Soil Mound	Metres
S1b	Very Light	85	4.3	36.6	Soil Pit	■ P1
					1 Stoneless To Moderately Stony	Based upon the 1984 1:10,000 Ordnance Survey maps
					2 Moderately Stony	SE 61 SW with the permission of the Controller of Her Majesty's Stationery Office. Project Number: 11\97 Information compiled by FRCA Resource Planning Team,
					MAFF Ministry of Agricultu	Leeds. Map produced by FRCA Resource Planning Team Cartographic Unit, Leeds. Unauthorised reproduction infringes Crown Copyright an may lead to civil proceedings.
					Fisheries and Food.	

