



## Agricultural Land Classification Shropshire S.P., Oswestry, Land at Oldport Farm

Legend		
	Quality	Area (ha)
Grade 1 #	Excellent	Nil
Grade 2	Very Good	16.9
Grade 3a	Good	2.5
Grade 3b	Moderate	1.2
Grade 4	Poor	0.3
Grade 5	Very Poor	Nil
<u> </u>	Agricultural land	Nil
	Other land	1.4
_	Boundary of survey area	
To	tal agricultural land area	20.9
* N	Total survey area	22.3

Scale - 1:10,000
0 100 200 300 400 500 600
Metres

Further details contained in MAFF (1988) Agricultural Land Classification of England and Wales - Revised guidelines and criteria for grading the quality of agricultural land, MAFF (publications), London SE99 7TP. The information is accurate at base map scale but any enlargement would be misleading. Reproduction in whole or in part by any means is prohibited without the prior permission of MAFF.

Surveyed and drawn by FRCA, Wolverhampton.

Reproduced from the 1979 Ordnance Survey 1:10000 mapping with the permission of the Controller of Her Majesty's Stationery Office

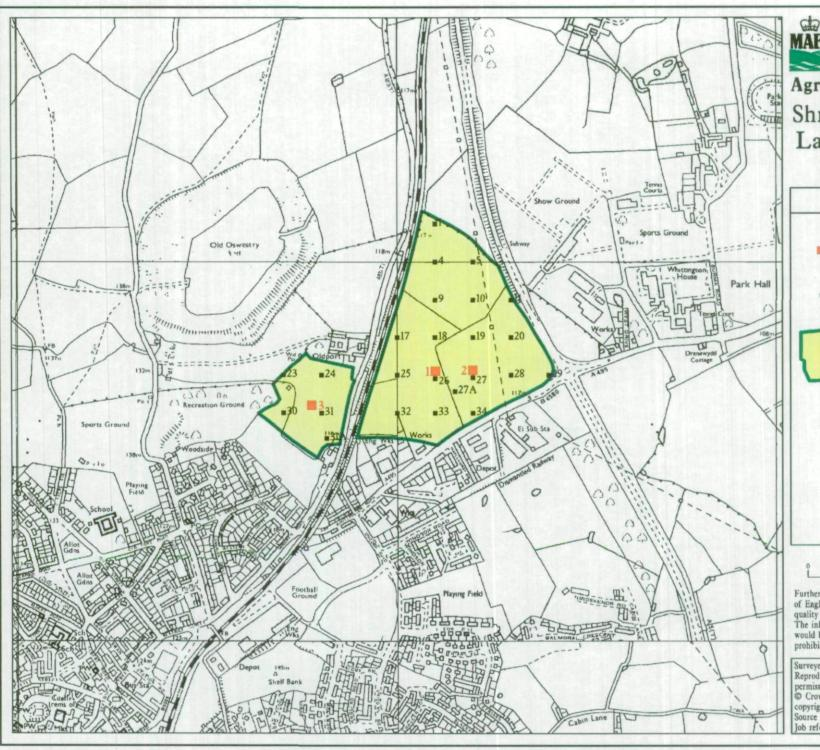
Crown Copyright

Chauthorised reproduction infringes Crown copyright and may lead to prosecution or civil proceedings.

Source map(s): \$123SE,\$133SW

Job reference no: 079/98


MAFF Licence No: GD272361






Agricultural Land Classification Shropshire S.P., Oswestry, Land at Oldport Farm

## Sample Point Map





Boundary of survey area



Further details contained in MAFF (1988) Agricultural Land Classification of England and Wales - Revised guidelines and criteria for grading the quality of agricultural land, MAFF (publications), London SE99 7TP. The information is accurate at base map scale but any enlargement would be misleading. Reproduction in whole or in part by any means is prohibited without the prior permission of MAFF.

Surveyed and drawn by FRCA, Wolverhampton.

Reproduced from the 1979 Ordnance Survey 1:10000 mapping with the permission of the Controller of Her Majesty's Stationery Office

Crown Copyright.

Chauthorised reproduction infringes Crown copyright and may lead to prosecution or civil proceedings.

Source map(s): SJ23SE,SJ33SW

Job reference no: 079/98

MAFF Licence No: GD272361