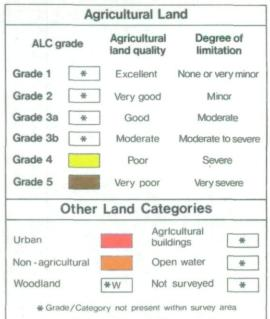


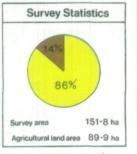
Ministry of Agriculture, Fisheries and Food Agricultural Land Classification



Further details contained in revised

Agricultural Land Classification, MA.F.F. 1988





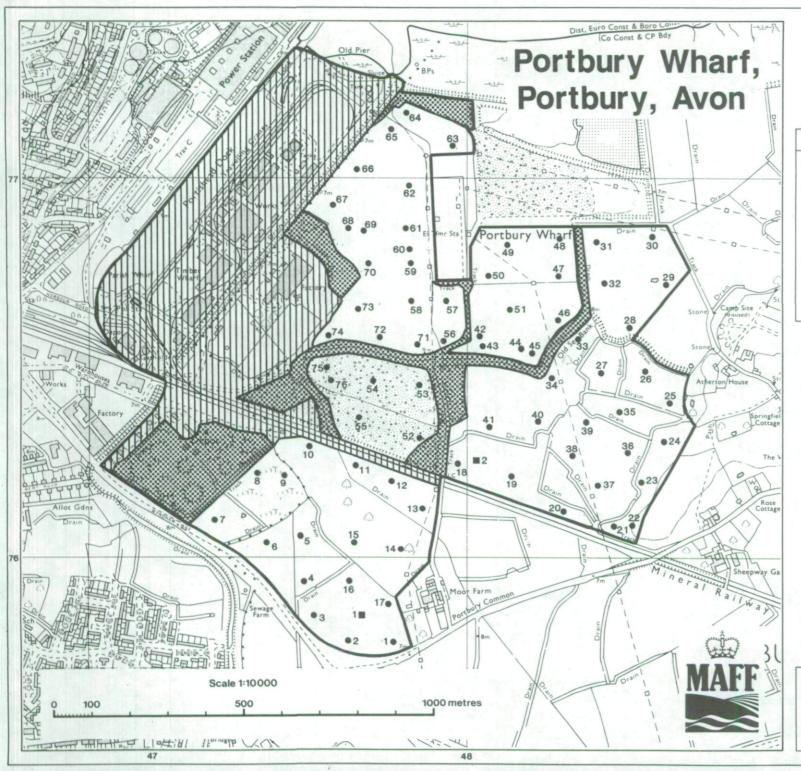
The information is accurate at the base map scale but any enlargement would be misleading.

Reproduction in whole or in part by any means is prohibited without the prior permission of M.A.F.F.


Surveyed by the Resource Planning Group Dec 1990. Map produced by the Cartographic Unit. Farm and Countryside Service. M.A.F.F. Bristol. Ref.no. 141/89

Based upon the 1981 Ordnance Survey 1:10 000 map with the permission of The Controller of Her Majesty's Stationery Office. Crown Copyright Reserved.

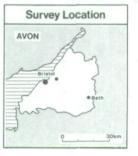
Crown Copyright Reserved 1990.



Ministry of Agriculture, Fisheries and Food Agricultural Land Classification



* Grade/Category not present within survey area



The information is accurate at the base map scale but any enlargement would be misleading.

Reproduction in whole or in part by any means is prohibited without the prior permission of M.A.F.F.

Surveyed by the Resource Planning Group Dec 1990. Map produced by the Cartographic Unit, Farm and Countryside Service, M.A.F.F., Bristol. Ref.no. 141/89

Based upon the 1981 Ordnance Survey 1:10 000 map with the permission of The Controller of Her Majesty's Stationery Office, Crown Copyright Reserved.

© Crown Copyright Reserved 1990.