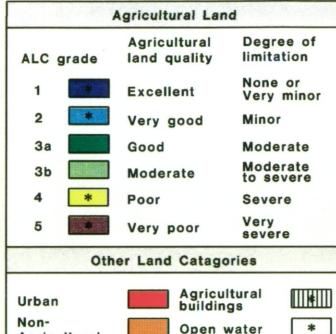


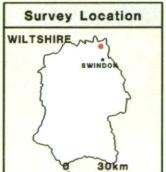
## Ministry of Agriculture Fisheries and Food **Agricultural Land Classification**



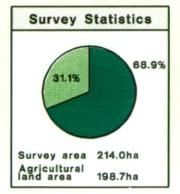
Not

Further details contained in revised **Agricultural Land Classification** 

Surveyed



M.A.F.F.



\*NS

The information is accurate at the base map scale but any enlargement would be misleading.

Reproduction in whole or in part by any means is prohibited without the prior permission of M.A.F.F.

Produced by the Resource Planning Team, ADAS Statutory Unit, Taunton. Jan 1993 Reference no. 74\92 Based on the 1979 Ordnance Survey 1:10 000 map with the permission of the Controller of her Majesty's Stationery Office, Crown Copyright Reserved Crown Copyright Reserved 1993

