





Agricultural Land Classification

Thornbury North and East

		Quality	Area (ha)
Grade 1	*	Excellent	0.0
Grade 2		Very Good	112.3
Grade 3a		Good	107.9
Grade 3b		Moderate	151.9
Grade 4	s(s	Poor	0.0
Grade 5	. At	Very Poor	0.0
		Agricultural land not surveyed	21.1
		Other land	68.8
		Boundary of survey area	
Total agricultural land area			393.2
		Total survey area	462.0

Scale - 1:20,000

Further details contained in MAFF (1988) Agricultural Land Classification of England and Wales - Revised guidelines and criteria for grading the quality of agricultural land. MAFF (Publications), London SE99 7TP.

The information is accurate at the base map scale but any enlargement would be

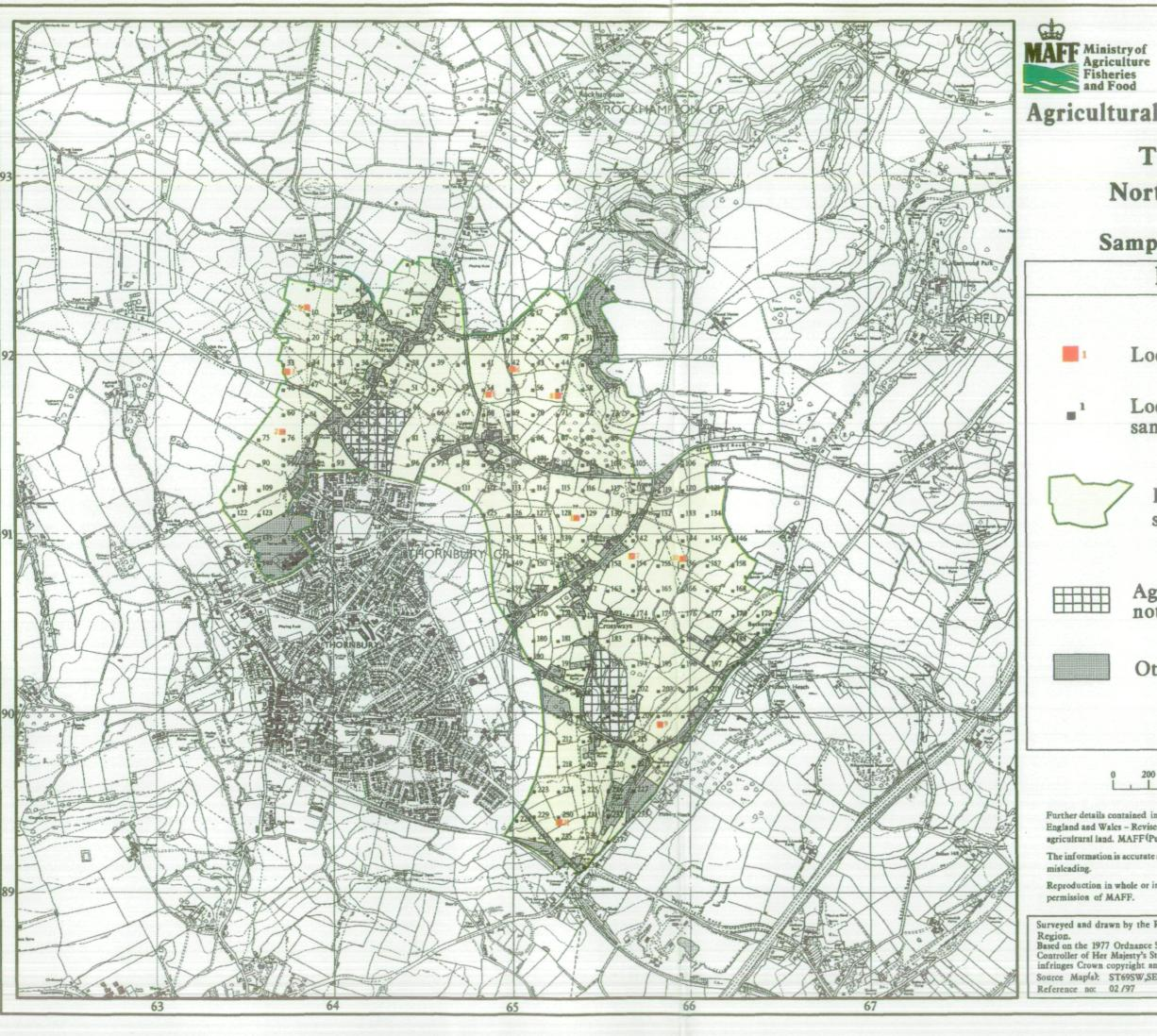
Reproduction in whole or in part by any means is prohibited without the prior permission of MAFF.

Surveyed and drawn by the Resource Planning Team, FRCA Western

Region.

Based on the 1977 Ordnance Survey 1:10000 map with the permission of the Controller of Her Majesty's Stationery Office. Unauthorised reproduction infringes Crown copyright and may lead to prosecution or civil proceedings.

Source Map(s): ST69SW,SE,ST68NW,NE MAFF Licence No. GD272361 © Crown Copyright Reserved 1997





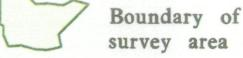
Agricultural Land Classification

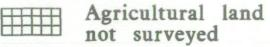
Thornbury North and East

Sample Point Map


Legend

- Location of soil pit
- Location of auger sample point





Other land



Further details contained in MAFF (1988) Agricultural Land Classification of England and Wales - Revised guidelines and criteria for grading the quality of agricultural land. MAFF (Publications), London SE99 7TP.

The information is accurate at the base map scale but any enlargement would be

Reproduction in whole or in part by any means is prohibited without the prior

Surveyed and drawn by the Resource Planning Team, FRCA Western

Region.

Based on the 1977 Ordnance Survey 1:10000 map with the permission of the Controller of Her Majesty's Stationery Office. Unauthorised reproduction infringes Crown copyright and may lead to prosecution or civil proceedings. Source Map(s): ST69SW, SE, ST68NW, NE MAFF Licence No: GD272361 © Crown Copyright Reserved 1997