Morecambe Bay Limestones & Wetlands Nature Improvement Area







Morecambe Bay Local Nature Partnership



























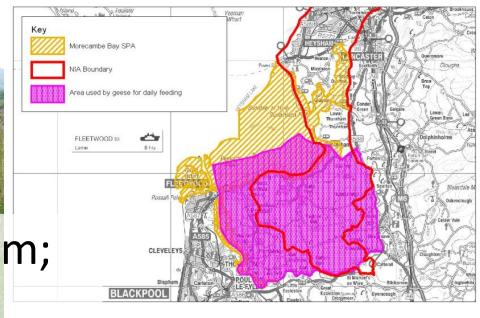








influence planning system; share lessons learnt





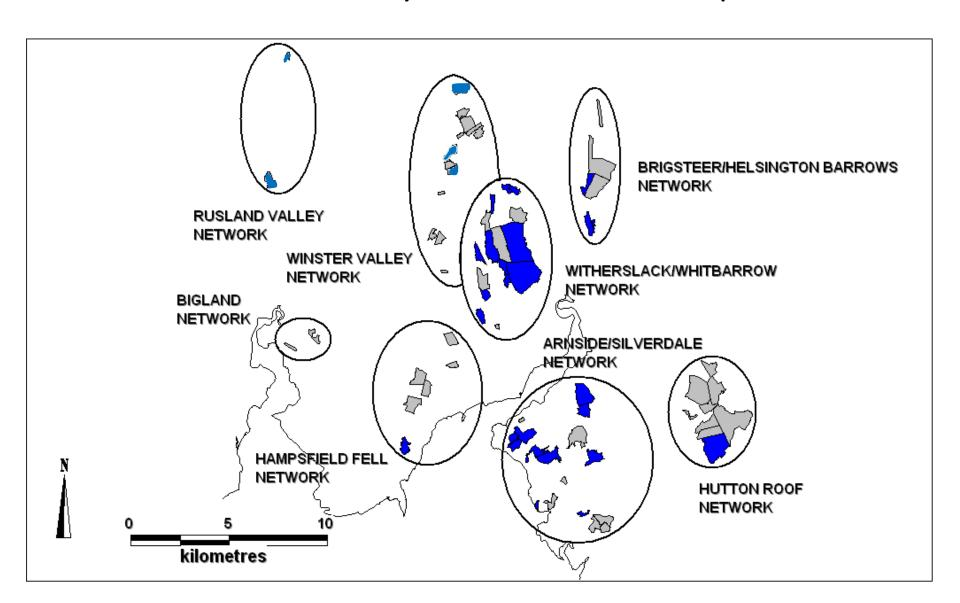






Morecambe Bay Rusland Broughton in Furness Levens ewb Bridge Grizebeck Crook ar gh New on Milnthorpe Lur Beetham Ulverston Grange-over-Sands Furness Allithwaite Borwic Gleaston nforth ow-in-Furness olton e Sands Morecambe Bay H ton Morecamb Barrow-in-Furness Lancaster Heysham-Douglas verton Forest of Bowland Dolphinholme Garstang

Extant (blue) and extinct (grey) High Brown Fritillary sites in the Morecambe Bay Limestones landscape in 2010



Overgrown Coppice



Secondary Woodland



Overgrown and shady rides



Open, but encroached and isolated limestone pavement







High Brown Fritillary and Pearl Bordered Fritillary breeding habitat – violets in bracken and woodland clearings








Open sunny rides



Open sunny glades






Limestone Grassland/Woodland Mosaic

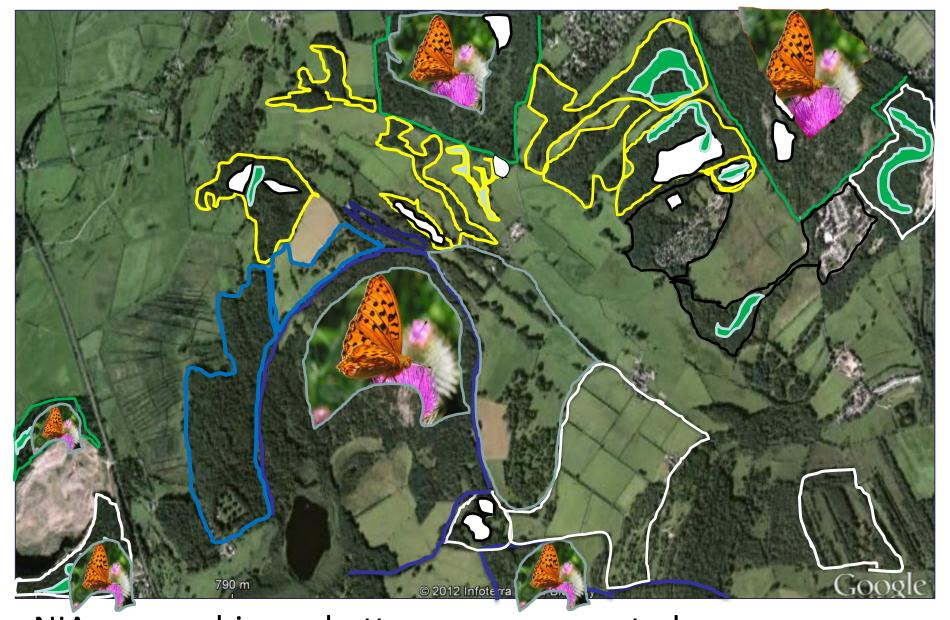










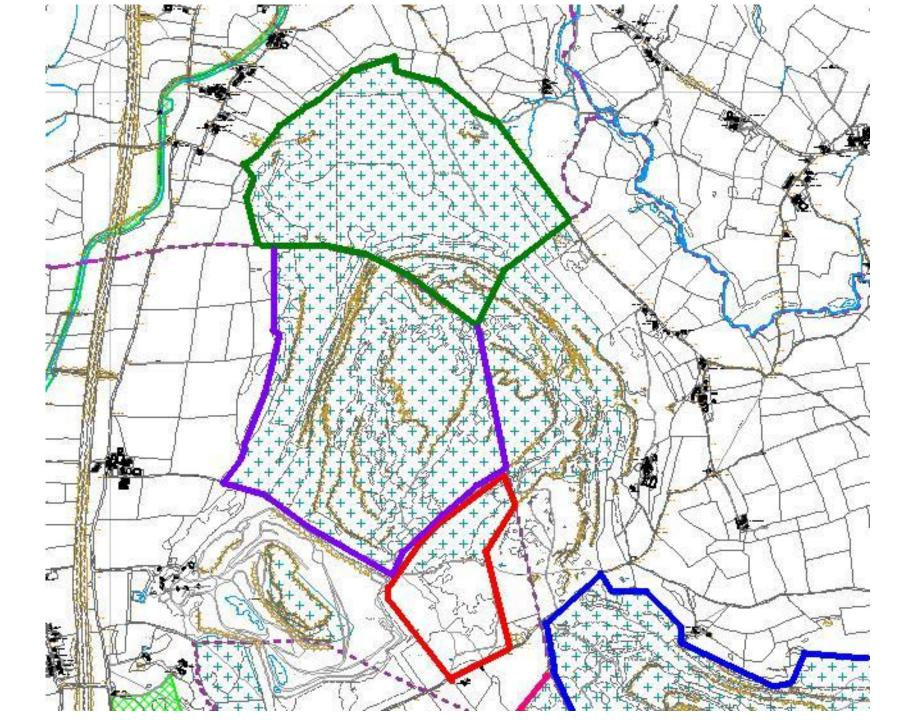


NIA - more, bigger, better, more connected e.g. Arnside and Silverdale Area of Outstanding Natural Beauty

Working with wood fuel, community, business and wildlife:

- *52 local contractors
- *Advice to 85 owners, working with 32
- *Developed 13 community woodland groups
- *£370,000 worth of Woodland Improvement Grant
- *292 ha woodlands in eWIG schemes
- *14 SSSIs receiving management, (8 unfavourable)
- *4 new sites for High Brown Fritillary
- *Monitoring of sites planned 2015





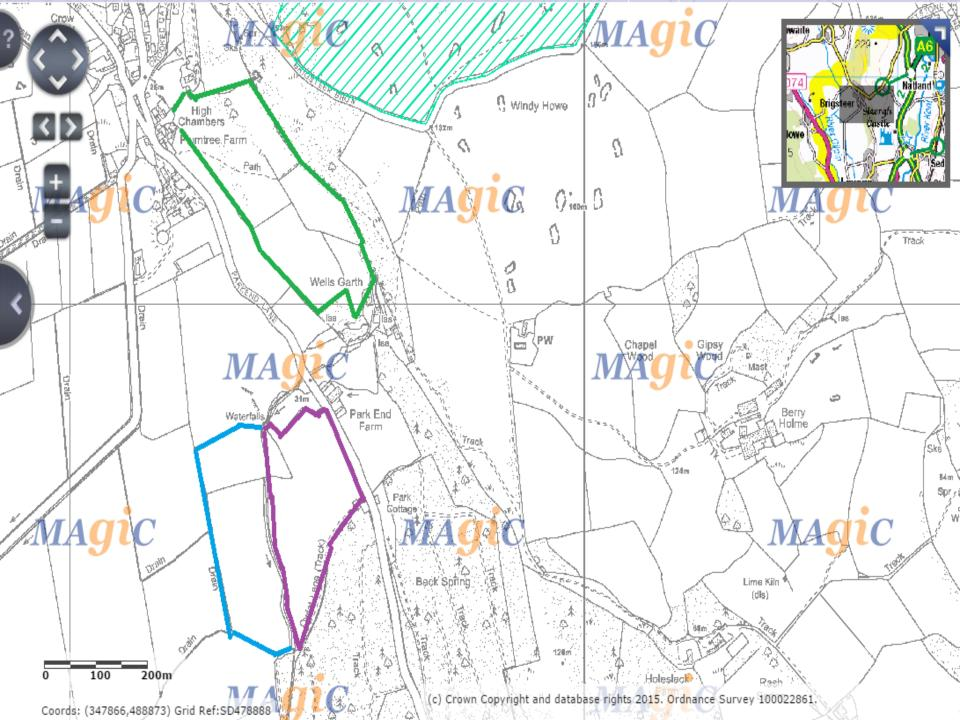














Park End Farm
























long term challenge





