






## Agricultural Land Classification Keynsham

Map 1 of 2

Legend			
		Quality	Area (ha)
Grade 1	*	Excellent	0.0
Grade 2		Very Good	6.8
Grade 3a		Good	139.8
Grade 3b		Moderate	500.4
Grade 4		Poor	315.6
Grade 5	*	Very Poor	0.0
		Agricultural land not surveyed	130.0
	***************************************	Other land	309.7
		Boundary of survey area	
	Total agricultural land area		1092.6
	* Not pres	Total survey area	1402.3



Further details contained in MAFF (1988) Agricultural Land Classification of England and Wales - Revised guidelines and criteria for grading the quality of agricultural land. MAFF (Publications), London SE99 7TP.

The information is accurate at the base map scale but any enlargement would be misleading.

Reproduction in whole or in part by any means is prohibited without the prior permission of MAFF.

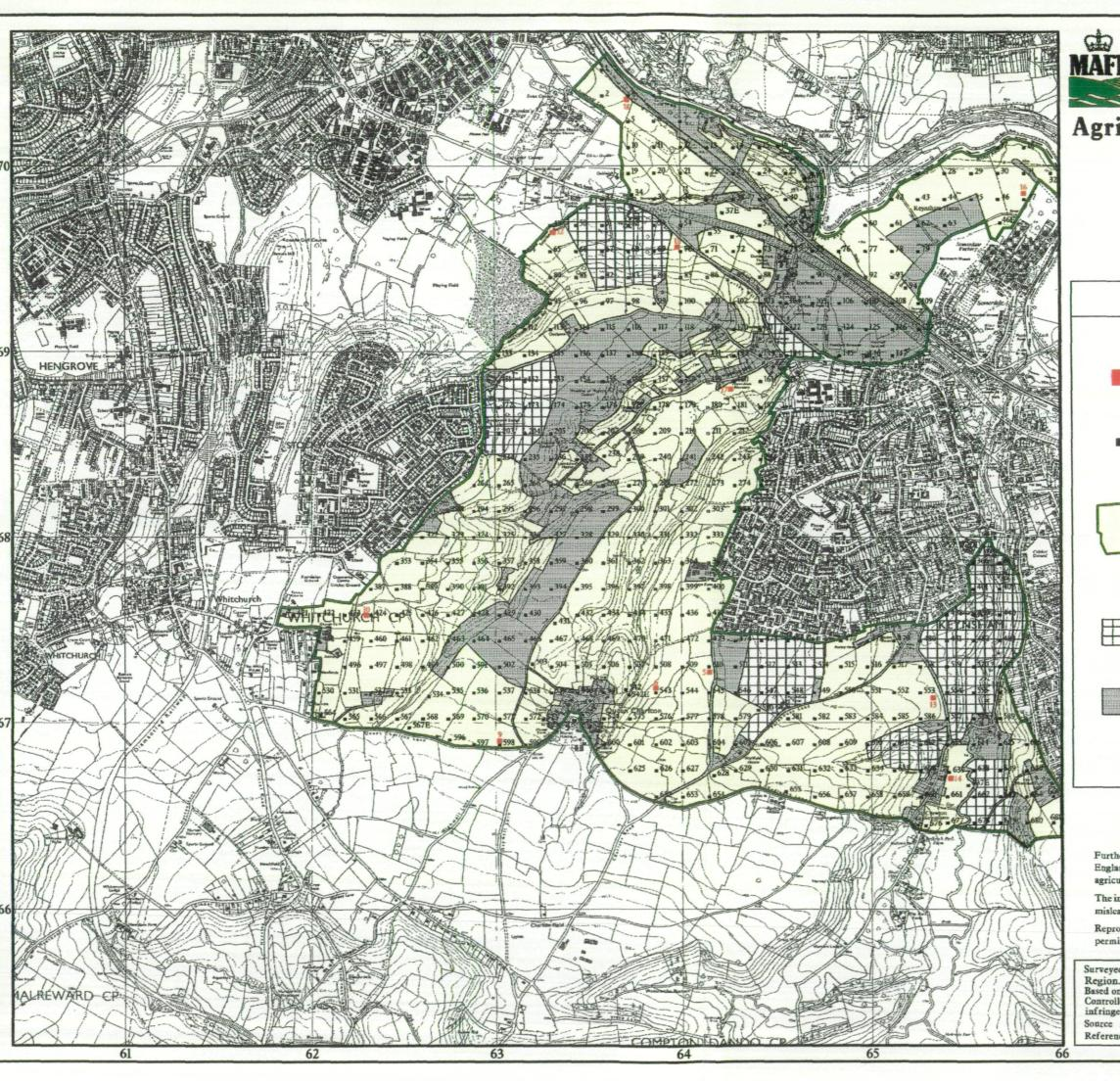
Surveyed and drawn by the Resource Planning Team, FRCA Western

Region.

Based on the 1988 Ordnance Survey 1:10,000 map with the permission of the Controller of Her Majesty's Stationery Office. Unauthorised reproduction infringes Crown copyright and may lead to prosecution or civil proceedings.

Source Map(s): ST66NW,NE,ST67SW,SE MAFF Licence No: GD272361

Reference no: 36-97 © Crown Copyright Reserved 1997







# Agricultural Land Classification Keynsham Map 1 of 2

#### Sample Point Map

## Legend

- Location of soil pit
- Location of auger sample point




Boundary of survey area

Agricultural land not surveyed



Other land



Further details contained in MAFF (1988) Agricultural Land Classification of England and Wales – Revised guidelines and criteria for grading the quality of agricultural land. MAFF (Publications), London SE99 7TP.

The information is accurate at the base map scale but any enlargement would be misleading.

Reproduction in whole or in part by any means is prohibited without the prior permission of MAFF.

Surveyed and drawn by the Resource Planning Team, FRCA Western Region.

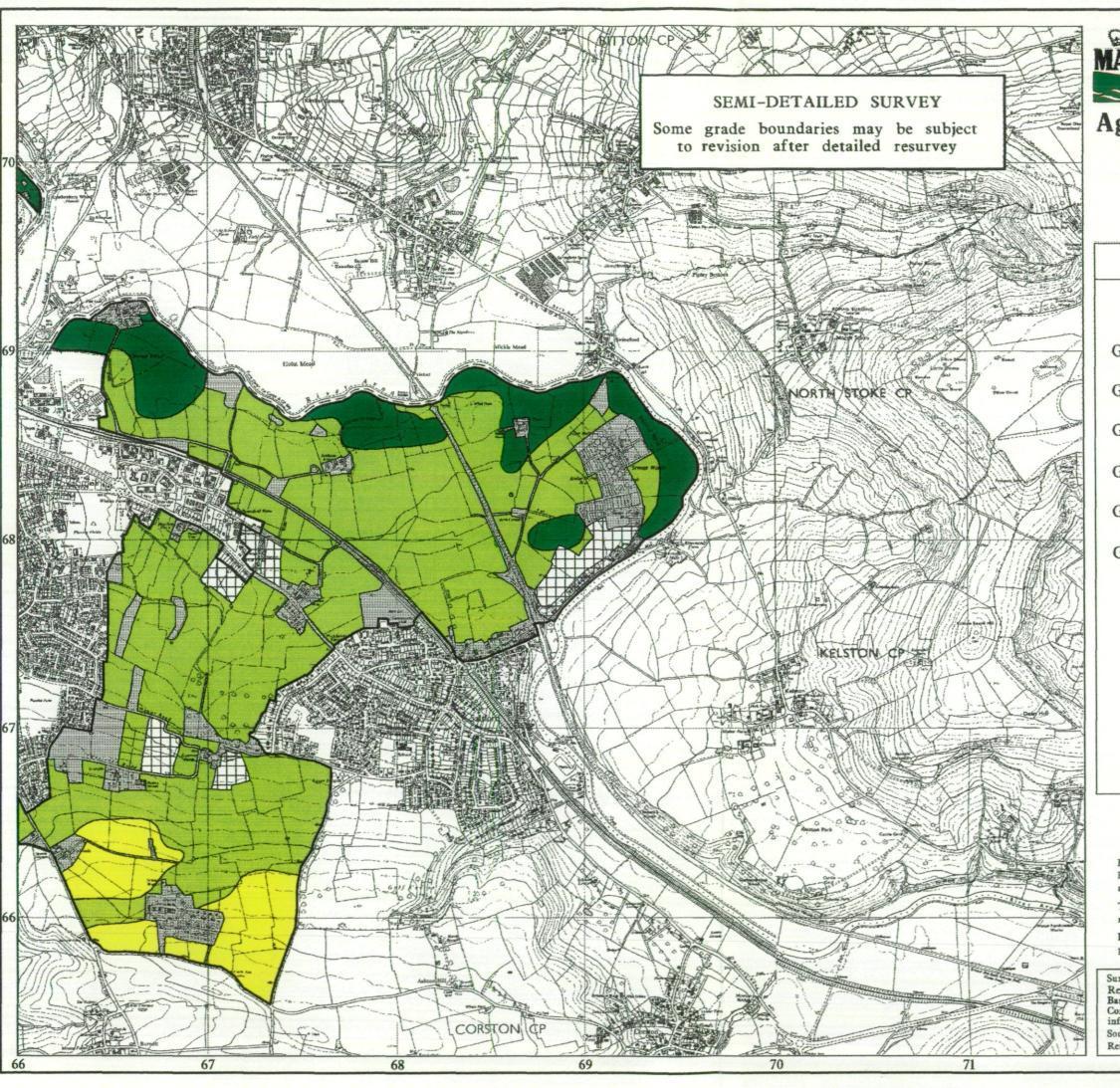
Region.

Based on the 1988 Ordnance Survey E10,000 map with the permission of the Controller of Her Majesty's Stationery Office. Unauthorised reproduction infringes Crown copyright and may lead to prosecution or civil proceedings.

Source Map(s): ST66NW,NE,ST67SW,SE MAFF Licence No. GD272361

Reference no: 36-97

MAFF Licence No: GD272361
© Crown Copyright Reserved 1997

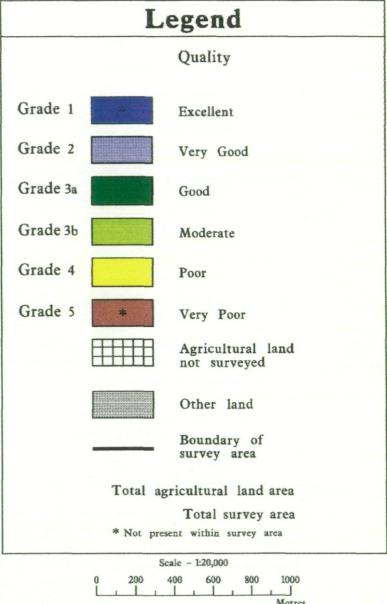






## Agricultural Land Classification Keynsham

Map 2 of 2



Further details contained in MAFF (1988) Agricultural Land Classification of England and Wales - Revised guidelines and criteria for grading the quality of agricultural land. MAFF (Publications), London SE99 7TP.

The information is accurate at the base map scale but any enlargement would be misleading.

Reproduction in whole or in part by any means is prohibited without the prior

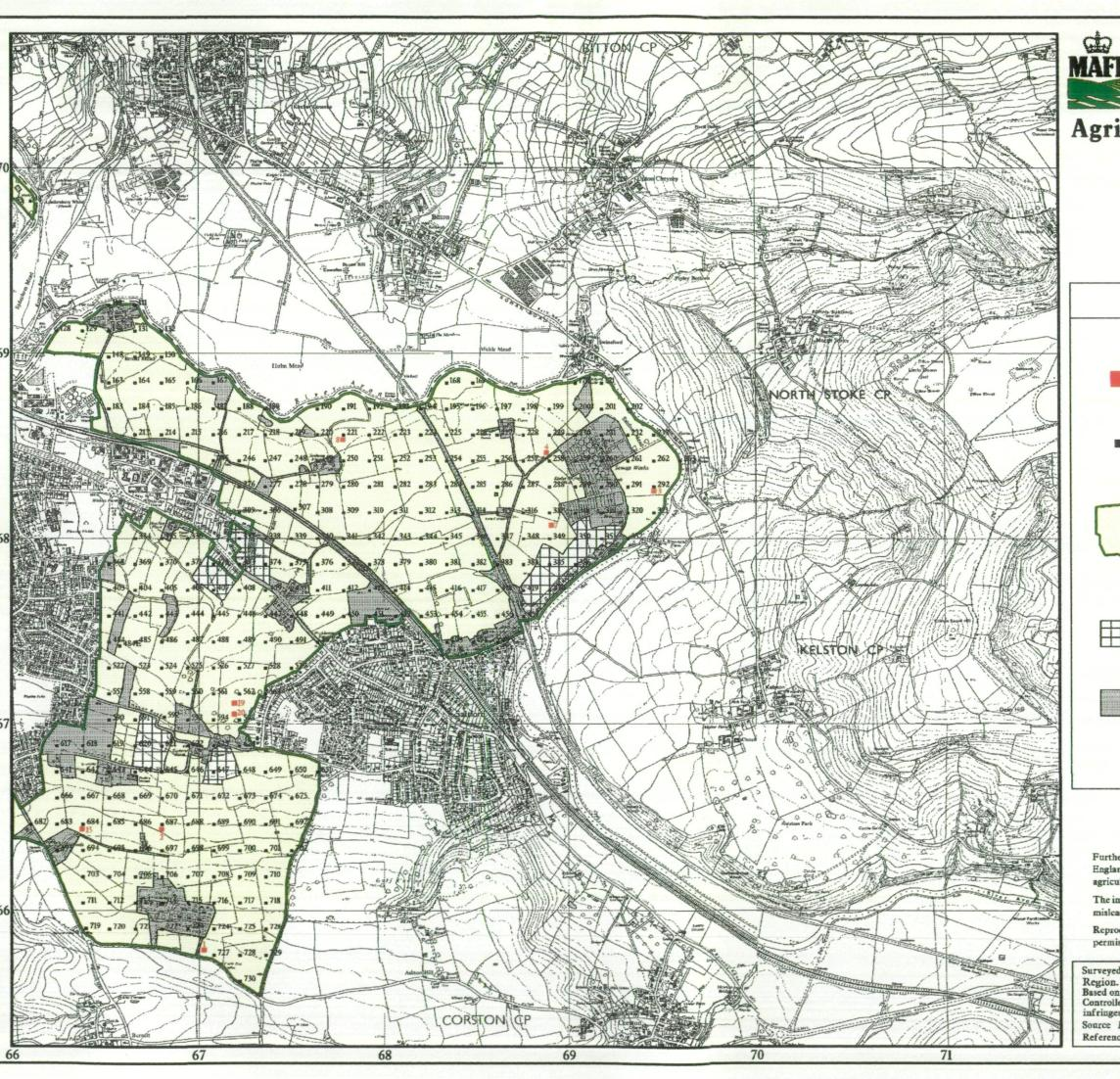
Surveyed and drawn by the Resource Planning Team, FRCA Western Region.

Region.

Based on the 1988 Ordnance Survey 1:10,000 map with the permission of the Controller of Her Majesty's Stationery Office. Unauthorised reproduction infringes Crown copyright and may lead to prosecution or civil proceedings.

Source Map(s): ST66NW,NE,ST67SW,SE MAFF Licence No: GD272361

Reference no: 36-97 © Crown Copyright Reserved 1997







## **Agricultural Land Classification**

## Keynsham

Map 2 of 2

#### Sample Point Map

## Legend

- Location of soil pit
- Location of auger sample point




Boundary of survey area

Agricultural land not surveyed



Other land



Further details contained in MAFF (1988) Agricultural Land Classification of England and Wales - Revised guidelines and criteria for grading the quality of agricultural land. MAFF (Publications), London SE99 7TP.

The information is accurate at the base map scale but any enlargement would be

Reproduction in whole or in part by any means is prohibited without the prior

Surveyed and drawn by the Resource Planning Team, FRCA Western

Based on the 1988 Ordnance Survey 1:10,000 map with the permission of the Controller of Her Majesty's Stationery Office. Unauthorised reproduction infringes Crown copyright and may lead to prosecution or civil proceedings.

Source Map(s): ST66NW,NE,ST67SW,SE MAFF Licence No: GD272361

Reference no: 36-97

© Crown Copyright Reserved 1997