



Agricultural Land Classification Chester L.P., Land South of Mannings Lane

Legend					
		Quality	Area (ha)		
Grade 1		P. U.	NT:1		
Grade 1		Excellent	Nil		
Grade 2	*	Very Good	Nil		
Grade 3a		Good	11.6		
Grade 3b		Moderate	5.1		
Grade 4	*	Poor	Nil		
Grade 5		Very Poor	Nil		
		Agricultural land not surveyed	0.5		
		Other land	0.8		
		Boundary of survey area			
Total agricultural land area			16.7		
	* Not pres	Total survey area	18.0		
		le - 1:10,000			

100	200	300	400	500	600
1	1	1	1	1	1

Further details contained in MAFF (1988) Agricultural Land Classification of England and Wales - Revised guidelines and criteria for grading the quality of agricultural land, MAFF (publications), London SE99 7TP. The information is accurate at base map scale but any enlargement would be misleading. Reproduction in whole or in part by any means is prohibited without the prior permission of MAFF.

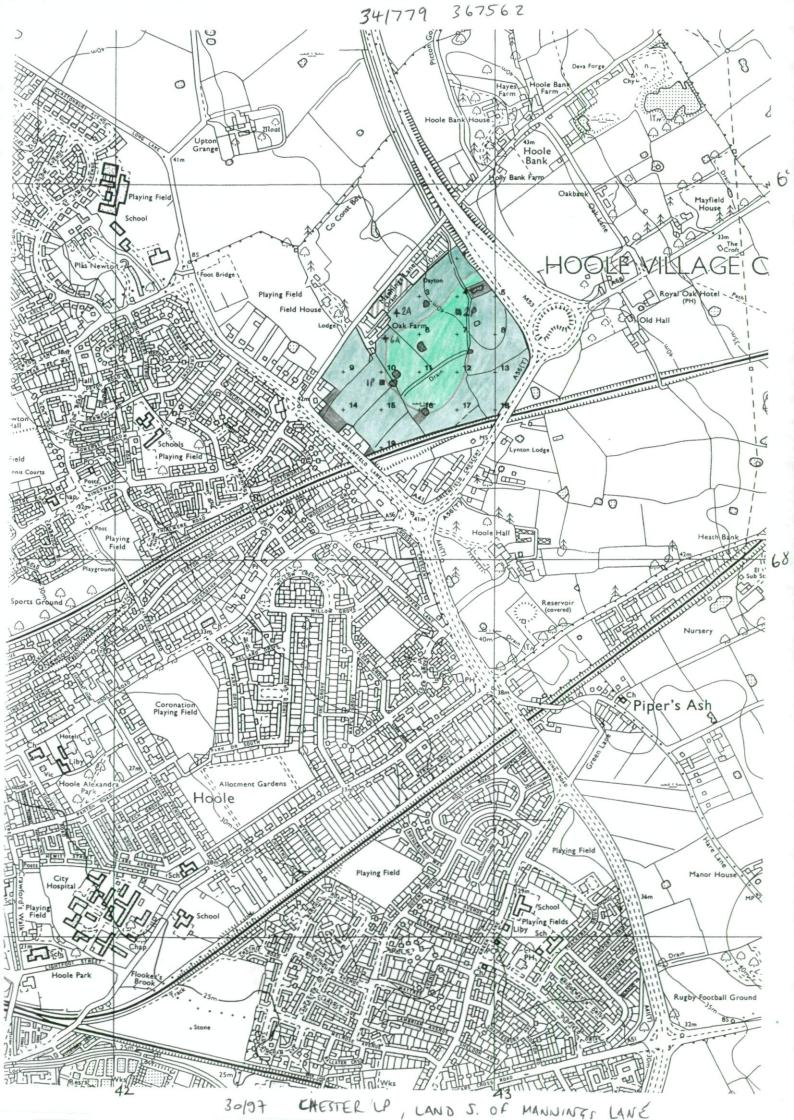
Surveyed and drawn by FRCA, Wolverhampton.

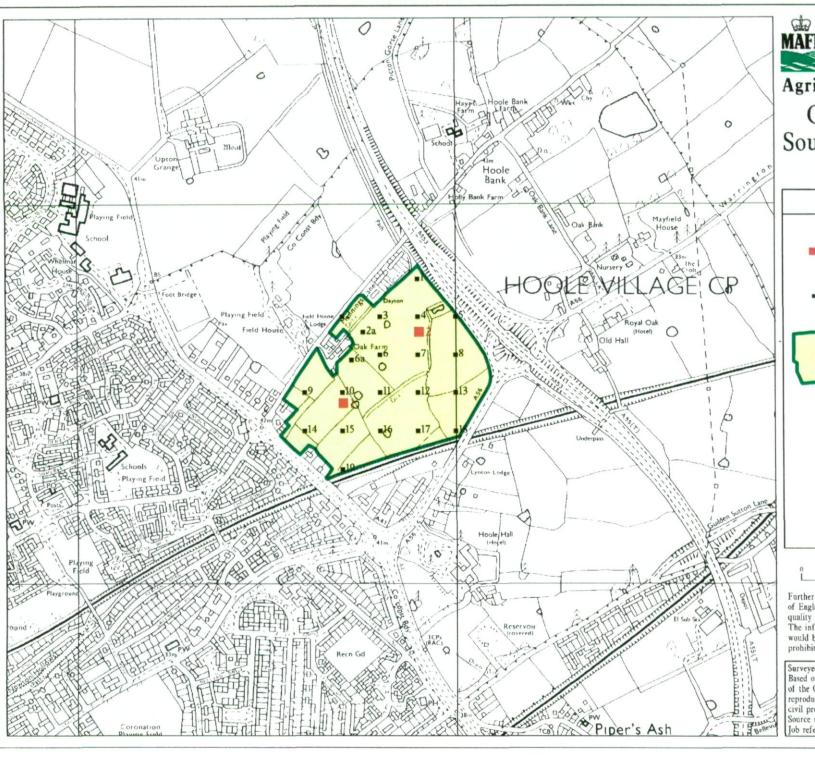
Based on the 1992 Ordnance Survey 1:10000 map with the permission of the Controller of Her Majesty's Stationery Office. Unauthorised reproduction infringes Crown Copyright and may lead to prosecution or civil proceedings.

MAFF Licence No: GD27236l Source map(s): SJ46NW

Job reference no: 030/97

© Crown Copyright Reserved 1997







Agricultural Land Classification Chester L.P., Land South of Mannings Lane Sample Point Map

Legend

- Location of soil pit
- Location of auger sample point



Boundary of survey area

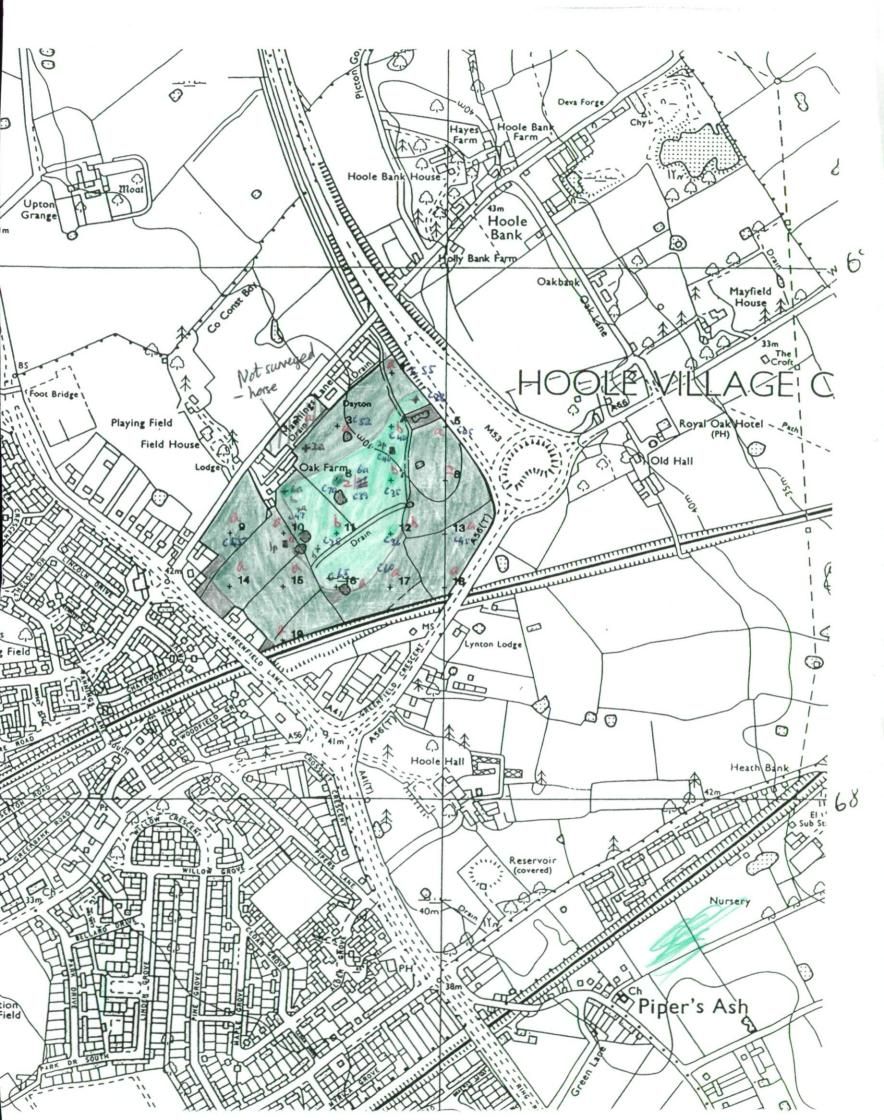
Scale - 1:10,000

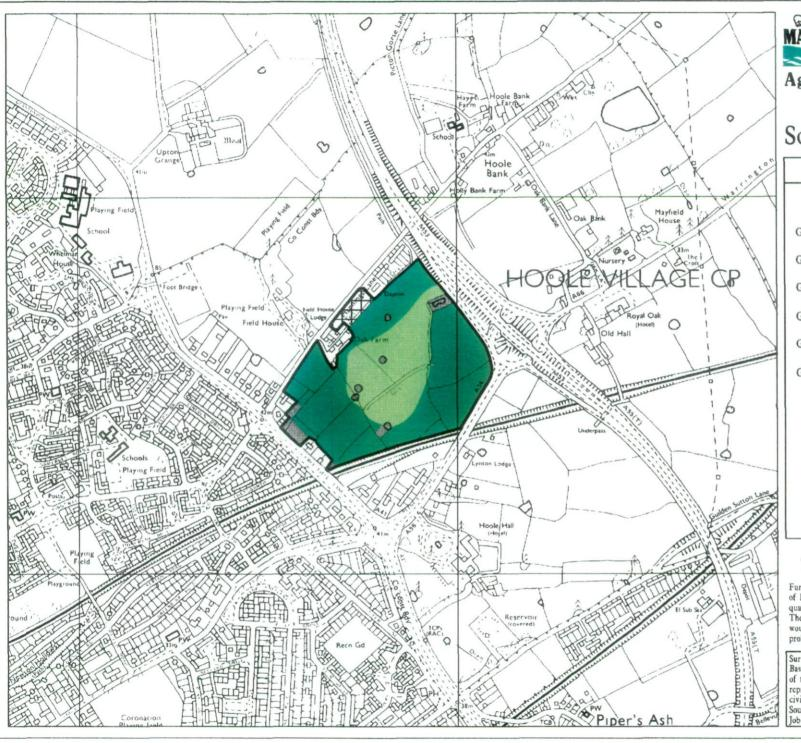
Further details contained in MAFF (1988) Agricultural Land Classification of England and Wales - Revised guidelines and criteria for grading the quality of agricultural land, MAFF (publications), London SE99 7TP. The information is accurate at base map scale but any enlargement would be misleading. Reproduction in whole or in part by any means is prohibited without the prior permission of MAFF.

Surveyed and drawn by FRCA, Wolverhampton. Based on the 1992 Ordnance Survey 1:10000 map with the permission of the Controller of Her Majesty's Stationery Office. Unauthorised reproduction infringes Crown Copyright and may lead to prosecution or MAFF Licence No: GD272361 civil proceedings. Source map(s) : SJ46NW

Job reference no: 030/97

© Crown Copyright Reserved 1997







Agricultural Land Classification Chester L.P., Land South of Mannings Lane

Legend						
		Quality	Area (ha)			
Grade 1	*	Excellent	Nil			
Grade 2	*	Very Good	Nil			
Grade 3a		Good	11.6			
Grade 3b		Moderate	5.1			
Grade 4	冰	Poor	Nil			
Grade 5	*	Very Poor	Nil			
		Agricultural land not surveyed	0.5			
		Other land	0.8			
		Boundary of survey area				
Total agricultural land area			16.7			
	* Not pres	Total survey area	18.0			

Further details contained in MAFF (1988) Agricultural Land Classification of England and Wales - Revised guidelines and criteria for grading the quality of agricultural land, MAFF (publications), London SE99 7TP. The information is accurate at base map scale but any enlargement would be misleading. Reproduction in whole or in part by any means is prohibited without the prior permission of MAFF.

Surveyed and drawn by FRCA, Wolverhampton.
Based on the 1992 Ordnance Survey 1:10000 map with the permission of the Controller of Her Majesty's Stationery Office. Unauthorised reproduction infringes Crown Copyright and may lead to prosecution or civil proceedings.

MAFF Licence No: GD272361
Source map(s): SJ46NW
Job reference no: 030/97 © Crown Copyright Reserved 1997