

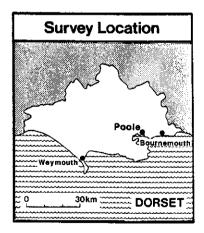
05

## Ministry of Agriculture, Fisheries and Food Soil Resources - Topsoil

Materials and Volumes				
<b>Aap Unit</b>	Average Depth (cm)	Area (ha)	Volume (m <sup>3</sup> )	
T1	50	24.7	1235	
Τ2	30	$\frac{10\cdot 6}{35\cdot 3}$	318 1553	

## Textures

T1	SL
T2	SL



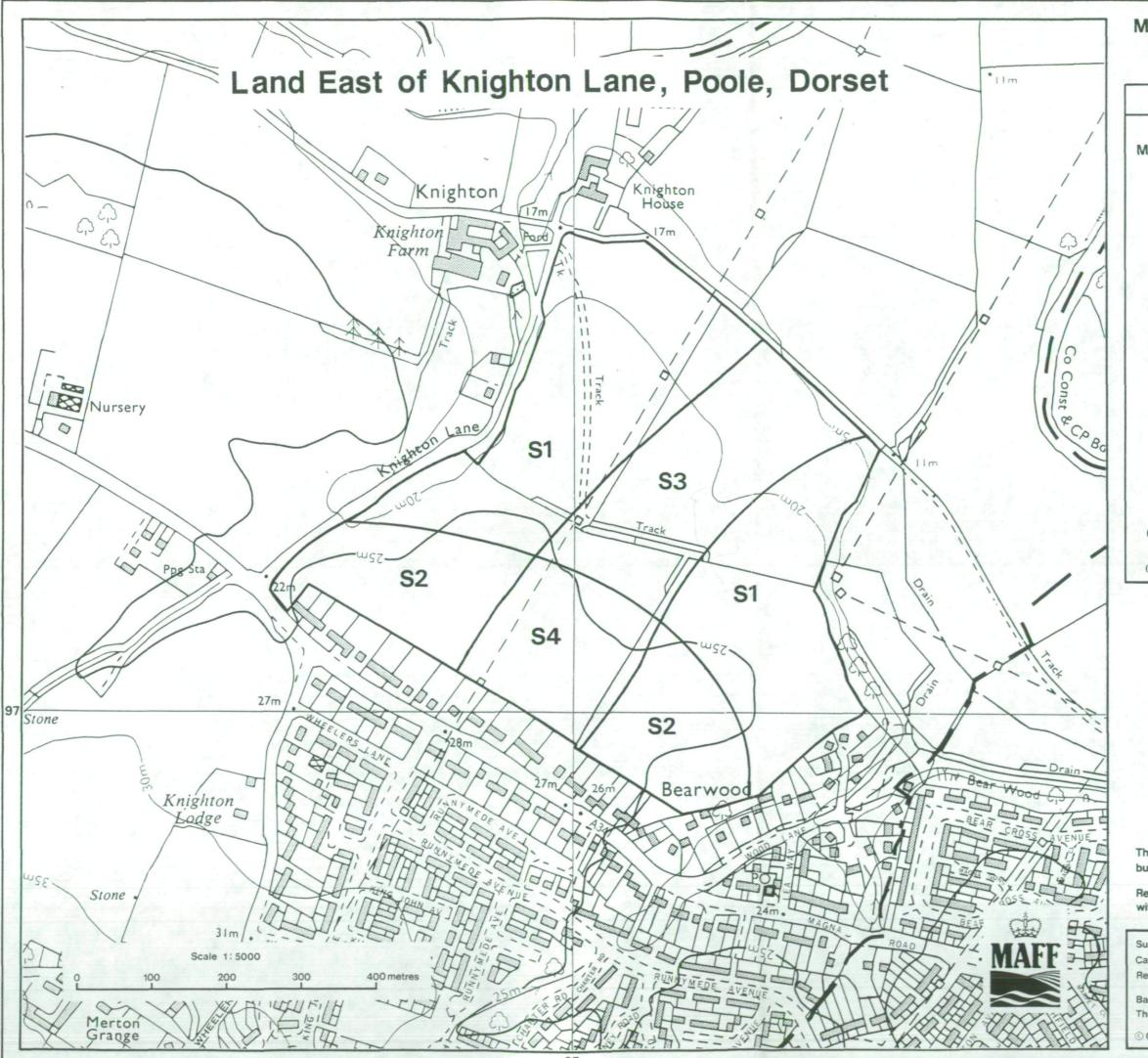
The information is accurate at the base map scale but any enlargement would be misleading.

Reproduction in whole or in part by any means is prohibited without the prior permission of M.A.F.F.

Surveyed by the Resource Planning Group July 1990. Map produced by the Cartographic Unit, Farm and Countryside Service, M.A.F.F. Bristol. Ref.no. 54/90

Based upon the 1982 Ordnance Survey 1:10 000 map with the permission of The Controller of Her Majesty's Stationery Office, Crown Copyright Reserved.

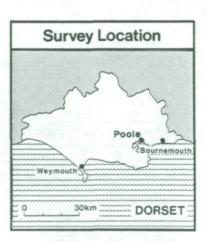
© Crown Copyright Reserved 1990.



## Ministry of Agriculture, Fisheries and Food Soil Resources ~ Subsoil

Materials and Volumes				
Nap Unit	Depth (cm)	Area (ha)	Volume (m <sup>3</sup> )	
S1	50-120	16.85	1179.5	
S2	50-120	7.85	549.5	
S3	30-120	6.55	589 5	
S4 (UPPER)	30-50	4.05	81	
S4	50-120	4.05	283.5	
(2011211)			2683.0	
	Textures			
S1	SL			
S2	SC			

S3	SCL	
S4 (UPPER)	SCL	
S4 (LOWER)	SC	



The information is accurate at the base map scale but any enlargement would be misleading.

Reproduction in whole or in part by any means is prohibited without the prior permission of M.A.F.F.

Surveyed by the Resource Planning Group July 1990. Map produced by the Cartographic Unit, Farm and Countryside Service, M.A.F.F, Bristol. Ref.no. 54/90

Based upon the 1982 Ordnance Survey 1:10 000 map with the permission of The Controller of Her Majesty's Stationery Office. Crown Copyright Reserved.

Crown Copyright Reserved 1990.

