



Agricultural Land Classification CAVIL HEAD O.C.C.S.

Legend					
		Quality	Area (ha)		
Grade 1		Excellent	Nil		
Grade 2		Very Good	7.2		
Grade 3a		Good	6.8		
Grade 3b		Moderate	30.0		
Grade 4	*	Poor	Nil		
Grade 5		Very Poor	Nil		
	*	Agricultural land not surveyed	Nil		
		Other land	0.5		
		Boundary of survey area			
Total agricultural land area			44.0		
	* Not prese	Total survey area	44.5		

100		0	100	200	20/
100		U	100	200	300
1 1	1 1	1 1	1	1	

Further details contained in MAFF (1988) Agricultural Land Classification of England and Wales - Revised guidelines and criteria for grading the quality of agricultural land. MAFF (Publications), London SE99 7TP.

The information is accurate at the base map scale but any enlargement would be

Reproduction in whole or in part by any means is prohibited without the prior permission of MAFF.

Surveyed and drawn by the Resource Planning Team, FRCA Leeds.

Based on the 1987 Ordnance Survey 1:10,000 map with the permission of the Controller of Her Majesty's Stationery Office. Unauthorised reproduction infringes Crown copyright and may lead to prosecution or civil proceedings.

Source Map(s): NU 20 SW MAFF Licence No: GD272361

Reference no: 67 /97

© Crown Copyright Reserved 1997

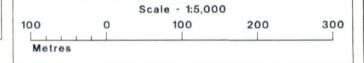


CAVIL HEAD OCCS

Topsoil Resource Map

Unit	Soil Texture	Soil Min	Thickness Mean	(cm.) Max	Area (ha)	Volume* (000m3)
T1	Medium		30		37.3	111.9
T2	Light		30		7.2	21.6

■ P1 Soil Pits




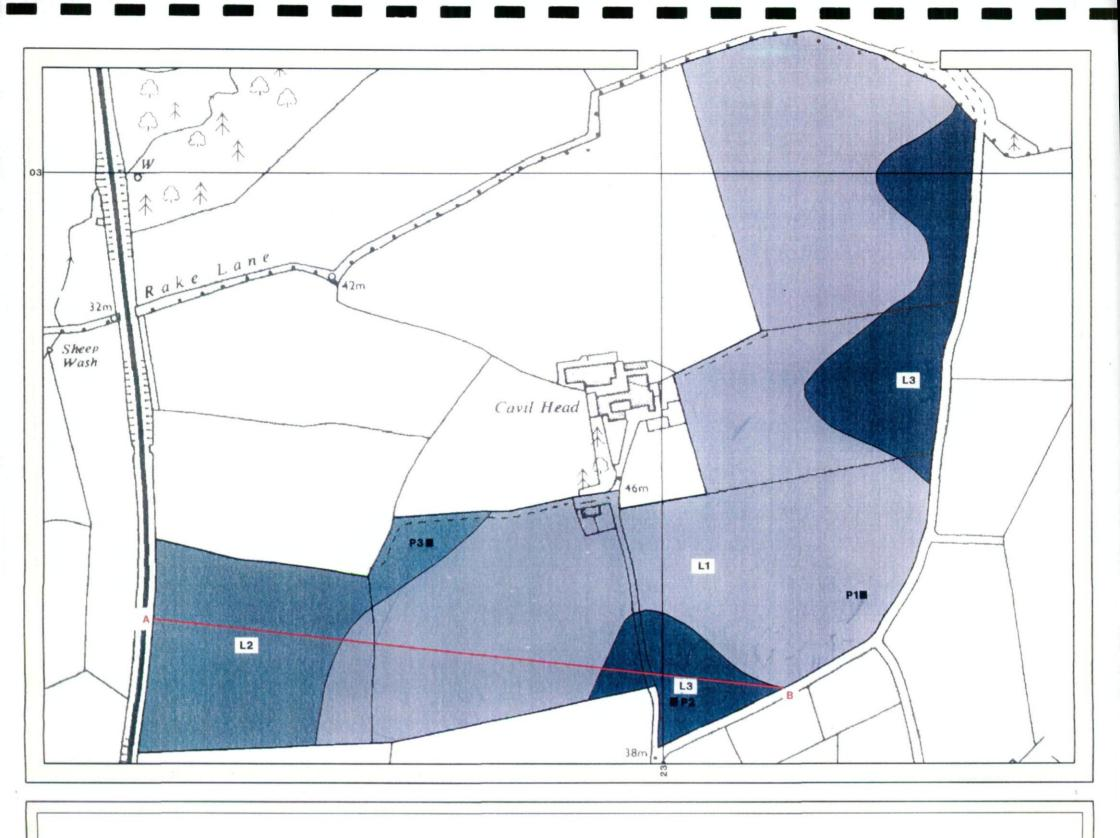
MAFF

Ministry of Agriculture, Fisheries and Food.

Based upon the 1987 1:10,000 Ordnance Survey maps NU 20 SW NU 20 SW
with the permission of the Controller of Her Majesty's
Stationery Office.
Project Number: 67\97
Information compiled by FRCA Resource Planning Team,
Leeds Regional Office.
Map produced by FRCA Resource Planning Team
Cartographic Unit, Leeds Regional Office.
Unauthorised reproduction infringes Crown Copyright and
may lead to civil proceedings.

© Crown copyright. MAFF Licence GD272361.



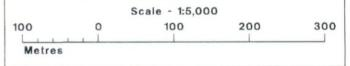


CAVIL HEAD OCCS

Subsoil Resource Map

Unit	Soil Texture	Mean Soil Thickness(cm.)	Area (ha)	Volume (QQQm3)
L1	Heavy	90	30.4	273.6
L2	Very Light	90	7.2	64.8
L3	Heavy	50	6.9	34.5


Soil Pits ■ P1

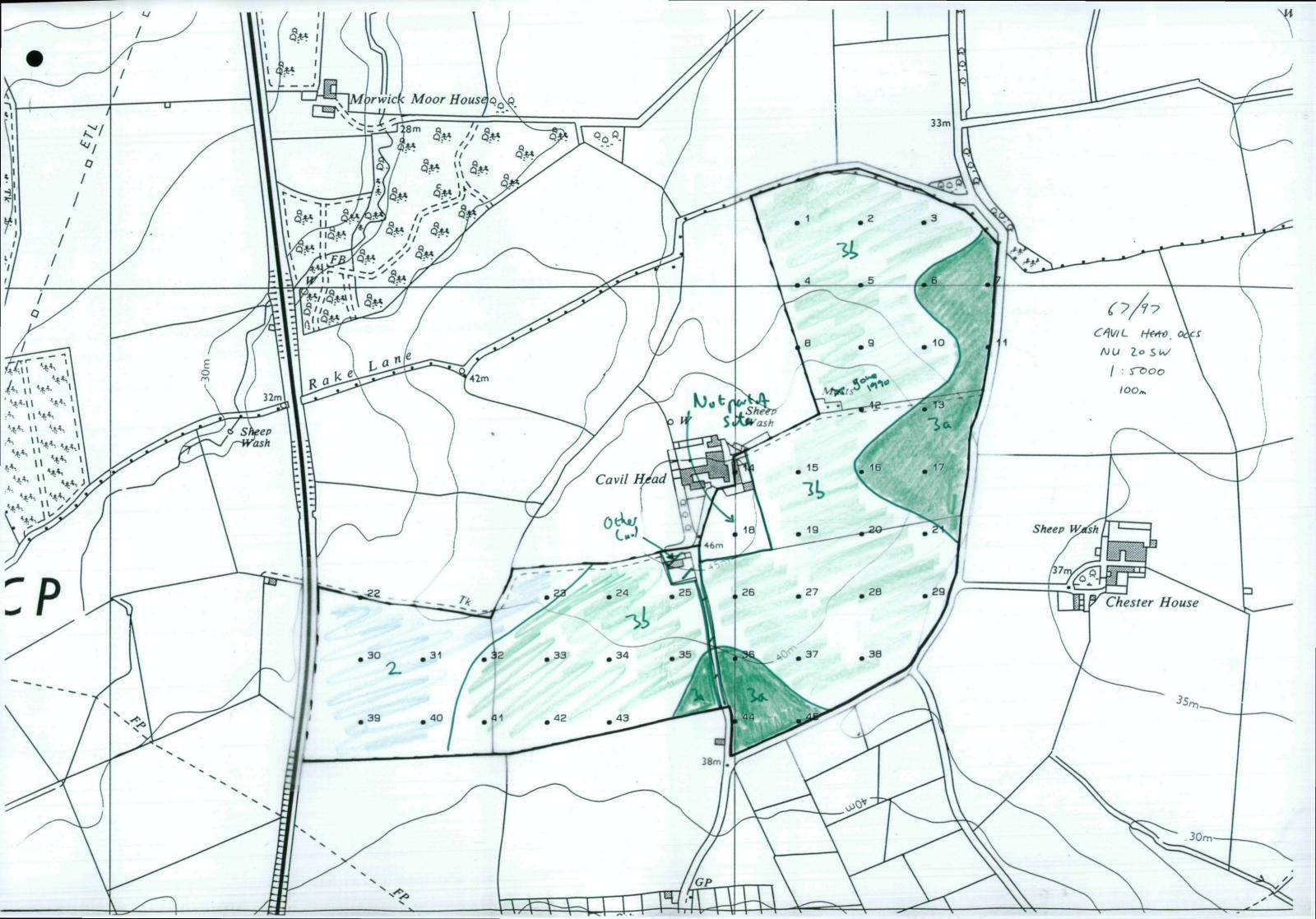


Ministry of Agriculture, Fisheries and Food.

Based upon the 1987 1:10,000 Ordnance Survey maps NU 20 SW with the permission of the Controller of Her Majesty's Stationery Office.
Project Number: 67\97
Information compiled by FRCA Resource Planning Team, Leeds Regional Office.
Map produced by FRCA Resource Planning Team Cartographic Unit, Leeds Regional Office.
Unauthorised reproduction infringes Crown Copyright and may lead to civil proceedings.

may lead to civil proceedings. © Crown copyright. MAFF Licence GD272361.





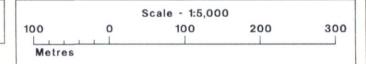


CAVIL HEAD OCCS

Subsoil Resource Map

Unit	Soil Texture	Mean Soil Thickness(cm.)	Area (ha)	Volume* (000m3)
U1	Light∖ Medium	40	6.9	27.6
			186	
		No.		

Soil Pits ■ P1



Ministry of Agriculture, Fisheries and Food.

Based upon the 1987 1:10,000 Ordnance Survey maps NU 20 SW $\,$ with the permission of the Controller of Her Majesty's Stationery Office.
Project Number: 67\97
Information compiled by FRCA Resource Planning Team,
Leeds Regional Office.
Map produced by FRCA Resource Planning Team
Cartographic Unit, Leeds Regional Office.
Unauthorised reproduction infringes Crown Copyright and may lead to civil proceedings.

© Crown copyright. MAFF Licence GD272361.

