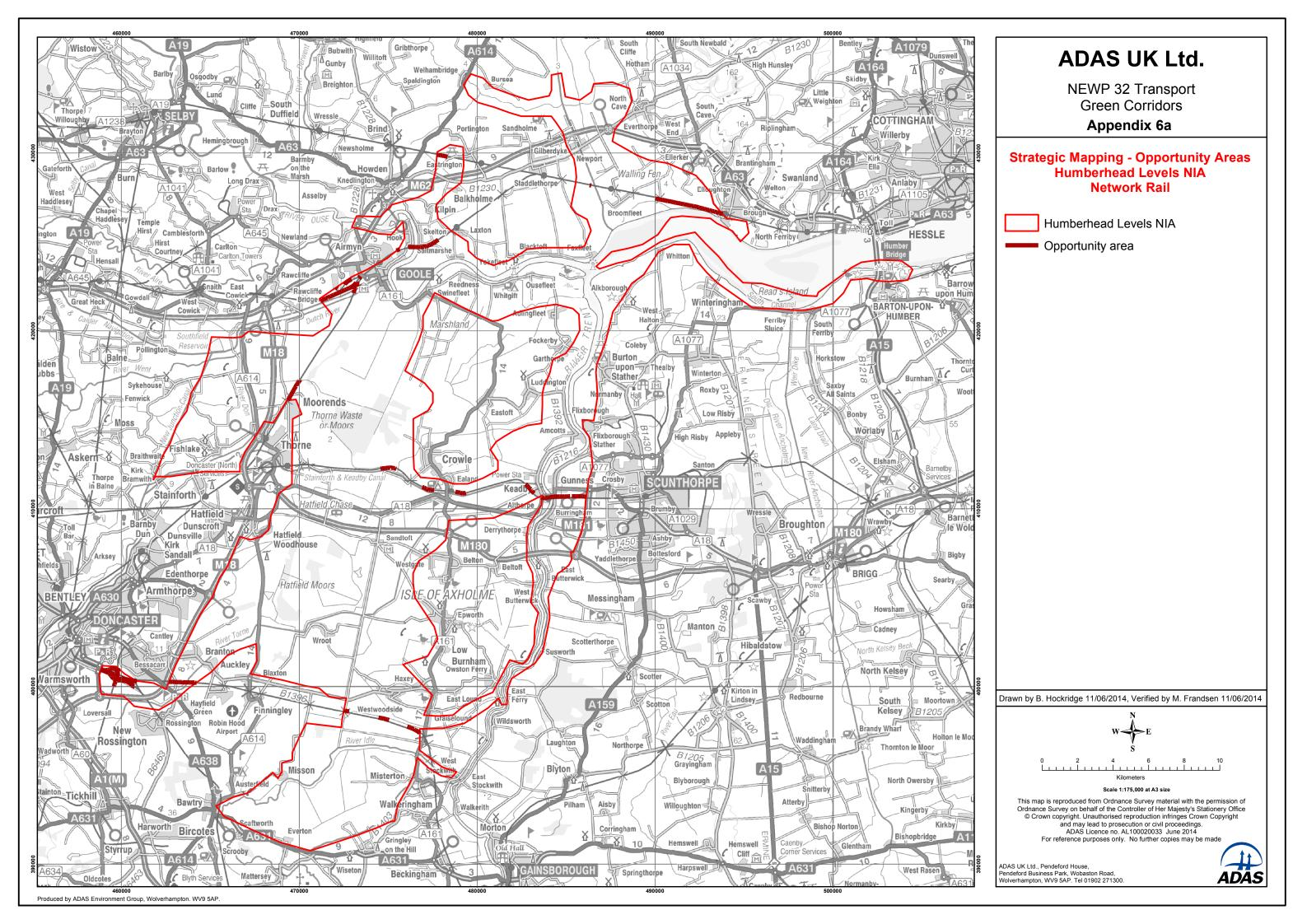
NEWP32 Transport green corridors: literature review, options appraisal and opportunity mapping

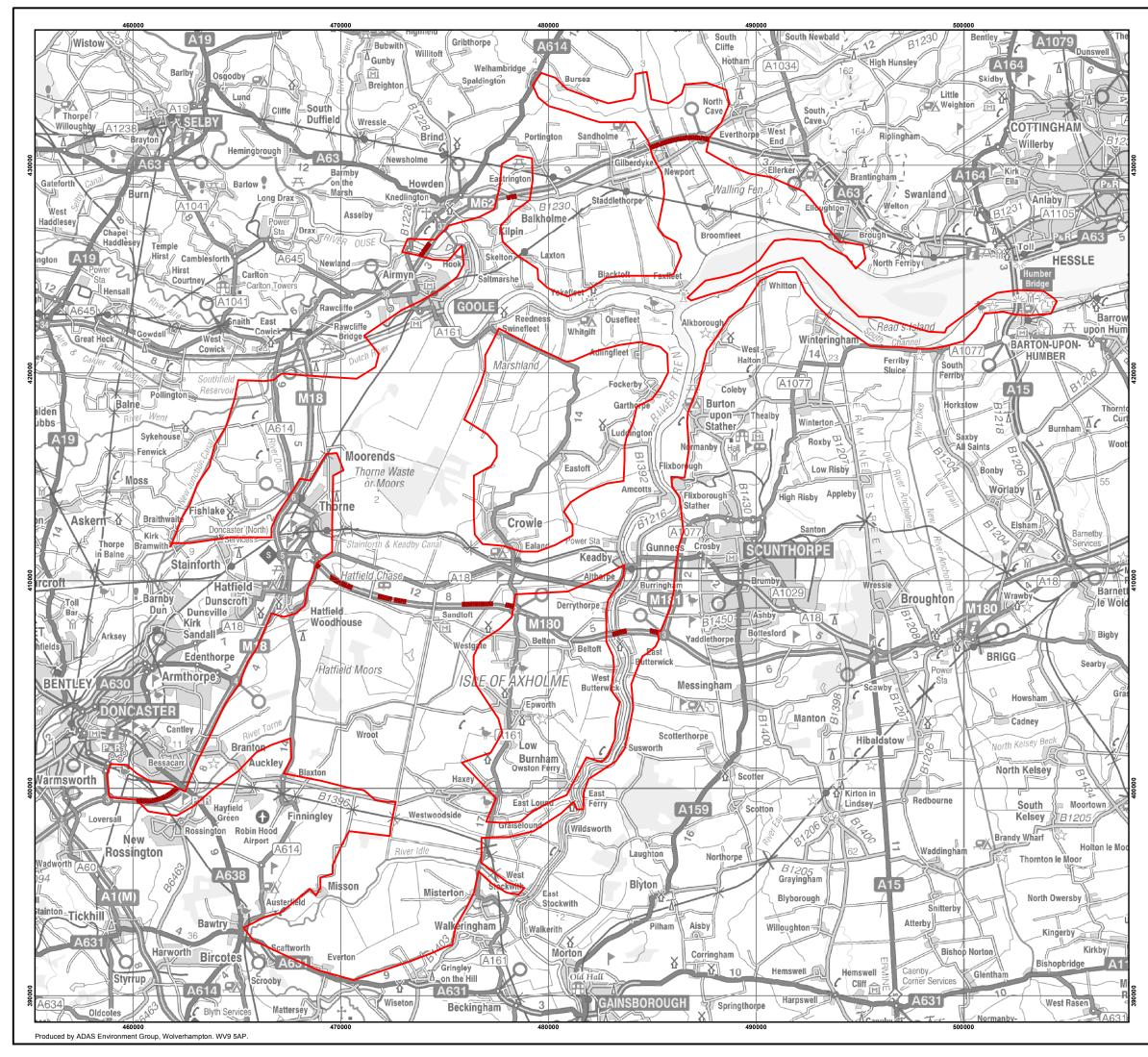
Annex 6 - Strategic Mapping – Opportunity Areas

First published 15 December 2014

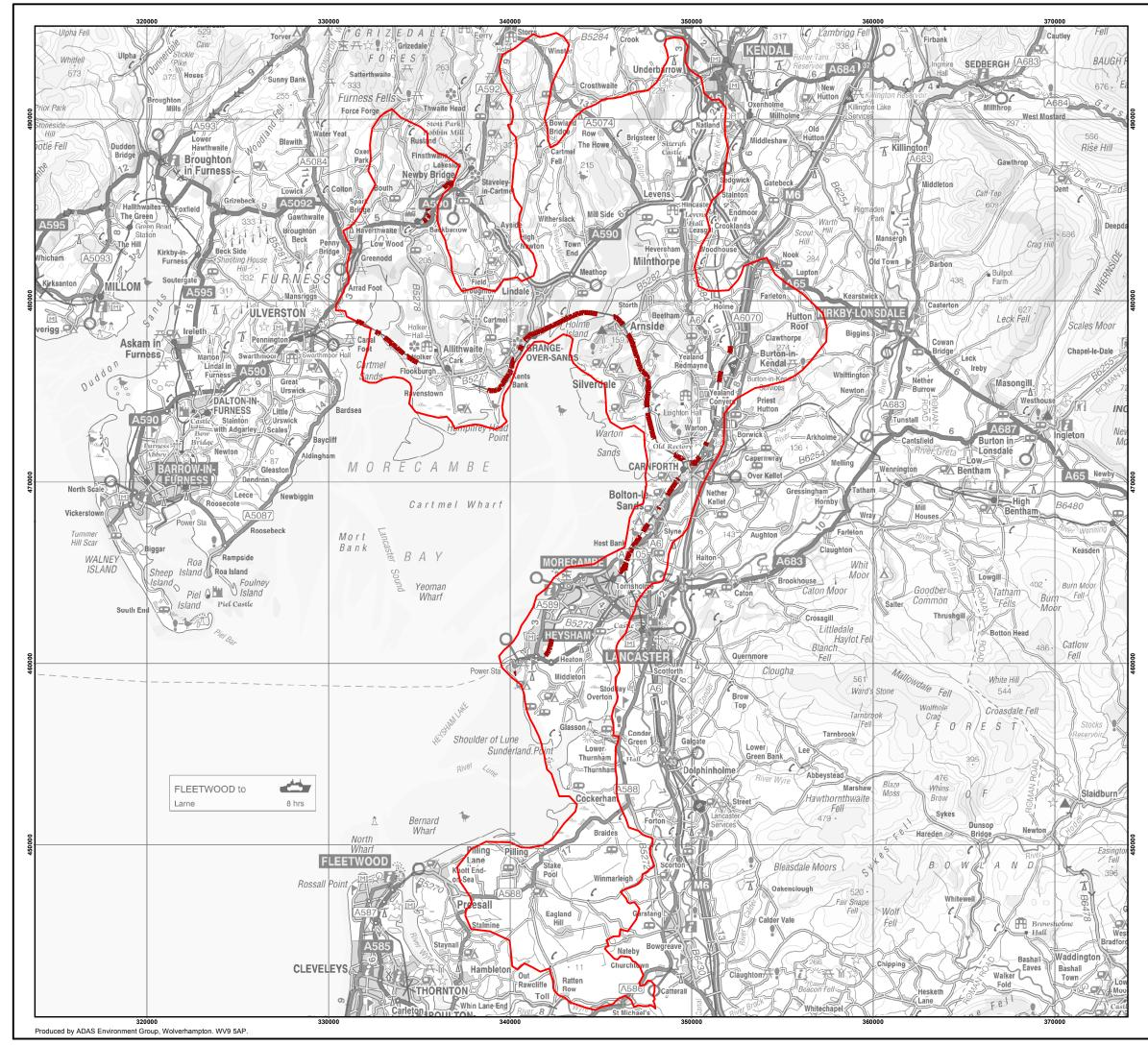


www.gov.uk/natural-england

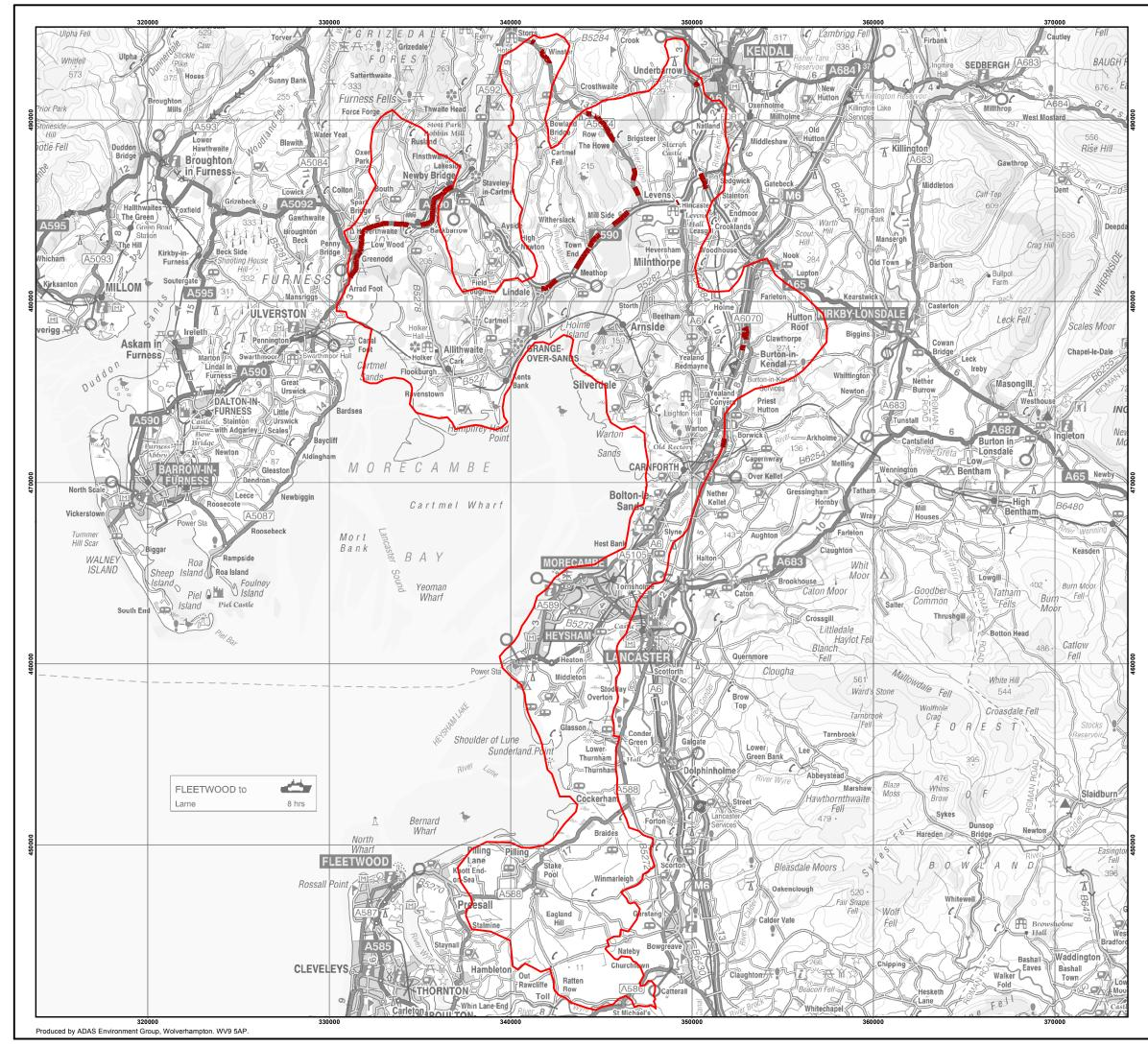




Г]
ADAS UK Ltd.
NEWP 32 Transport Green Corridors Appendix 6b
Strategic Mapping - Opportunity Areas Humberhead Levels NIA Highways Agency
Humberhead Levels NIA
Opportunity area
Drawn by B. Hockridge 11/06/2014, Verified by M. Frandsen 11/06/2014
W E S
Kilometers Scale 1:175,000 at A3 size
This map is reproduced from Ordnance Survey material with the permission of Ordnance Survey on behalf of the Controller of Her Majesty's Stationery Office © Crown copyright. Unauthorised reproduction infringes Crown Copyright and may lead to prosecution or civil proceedings. ADAS Licence no. AL100020033 June 2014 For reference purposes only. No further copies may be made
ADAS UK Ltd., Pendeford House, Pendeford Business Park, Wobaston Road, Wolverhampton, WV9 5AP. Tel 01902 271300.



ADAS UK Ltd. **NEWP 32 Transport** Green Corridors Appendix 6c **Strategic Mapping - Opportunity Areas** Morecambe Bay NIA Network Rail Morecambe Bay NIA Opportunity area Drawn by B. Hockridge 11/06/2014, Verified by M. Frandsen 11/06/2014 Kilometers Scale 1:200,000 at A3 size This map is reproduced from Ordnance Survey material with the permission of Ordnance Survey on behalf of the Controller of Her Majesty's Stationery Office © Crown copyright. Unauthorised reproduction infringes Crown Copyright and may lead to prosecution or civil proceedings. ADAS Licence no. AL100020033 June 2014 For reference purposes only. No further copies may be made ADAS UK Ltd., Pendeford House, Pendeford Business Park, Wobaston Road, Wolverhampton, WV9 5AP. Tel 01902 271300. ADAS



ADAS UK Ltd.
NEWP 32 Transport Green Corridors Appendix 6d
Strategic Mapping - Opportunity Areas Morecambe Bay NIA Highways Agency
Morecambe Bay NIA
Opportunity area
Drawn by B. Hockridge 11/06/2014, Verified by M. Frandsen 11/06/2014
S 0 2 4 6 8 10 L
Kilometers Scale 1:200,000 at A3 size
This map is reproduced from Ordnance Survey material with the permission of Ordnance Survey on behalf of the Controller of Her Majesty's Stationery Office © Crown copyright. Unauthorised reproduction infringes Crown Copyright and may lead to prosecution or civil proceedings. ADAS Licence no. AL100020033 June 2014 For reference purposes only. No further copies may be made
ADAS UK Ltd., Pendeford House, Pendeford Business Park, Wobaston Road, Wolverhampton, WV9 5AP. Tel 01902 271300.