

Location of Auger Borings

Auger boring

2 Profile pit

Not surveyed

Surveyed by the Resource Planning Group 5/89
Map compiled and produced by the Cartographic Unit,
Farm and Countryside Service, South East Region, Reading.

Reference no. 3303/018/89

SOURCE MAPS
Reduced from
1:10,000 sheets

SU 58 NE SU 68 NW



Ordnance Survey information reproduced with the sanction of the Controller, H.M.S.O.

Reproduction of this map in whole or in part is prohibited without the prior permission of M.A.F.F.

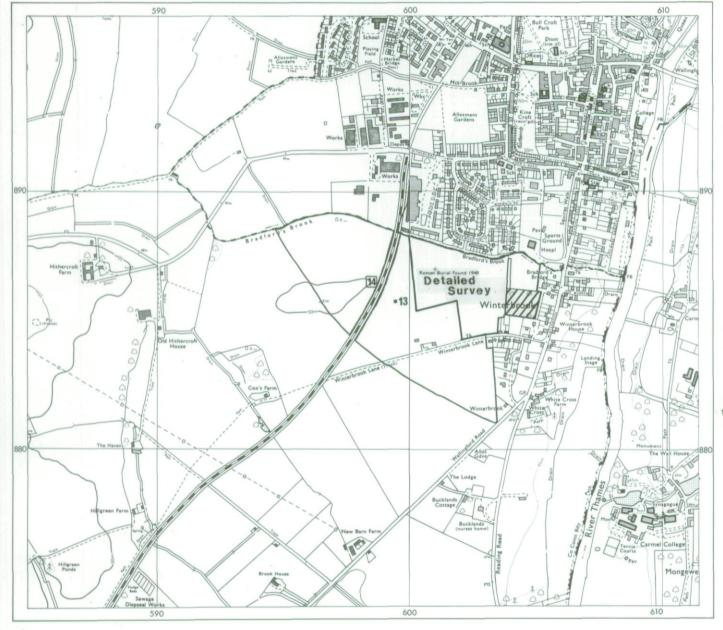
This map is accurate only at the scale shown.



SCALE 1:15:000

100 0 100 200 300 400 500 600 700 800 900 1000

Metres



Location of Auger Borings

Areas B1 and B2 Review of grading

5 Auger boring

Profile pit

Not surveyed

Surveyed by the Resource Planning Group 5/89
Map compiled and produced by the Cartographic Unit,
Farm and Countryside Service, South East Region, Reading.

Reference no. 3303/018/89

SOURCE MAPS
Reduced from
1:10,000 sheets
SU 58 NE

SU 68 NW



Ordnance Survey information reproduced with the sanction of the Controller, H.M.S.O.

Reproduction of this map in whole or in part is prohibited without the prior permission of M.A.F.F.

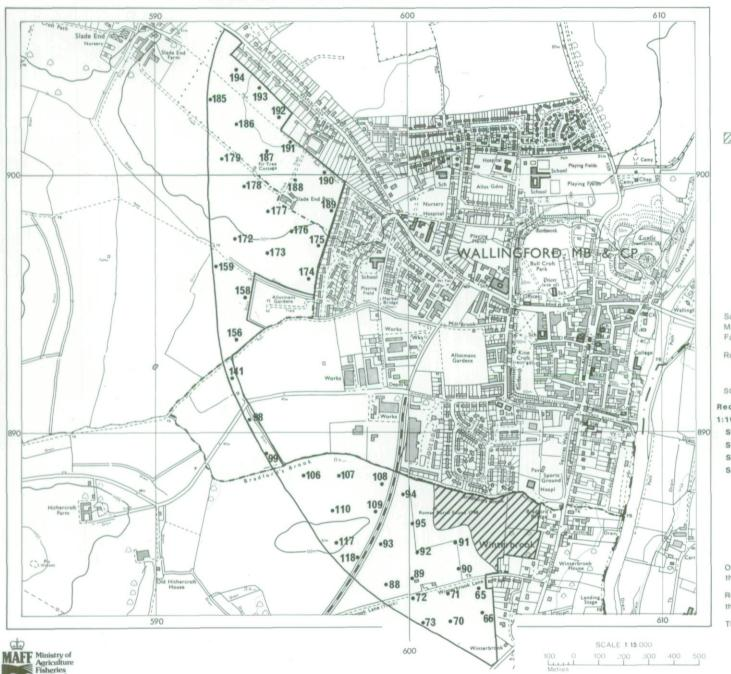
This map is accurate only at the scale shown.



SCALE 1 15 000

100 0 100 200 300 400 500 600 700 800 900 1000

Metres



Location of Auger Borings 1985 survey

S Auger boring

Not surveyed

Surveyed by the Resource Planning Group 9,10 / 85
Map compiled and produced by the Cartographic Unit,
Farm and Countryside Service, South East Region, Reading.

Reference no. 3303/85/015

SOURCE MAPS
Reduced from
1:10,000 sheets
SU 58 NE
SU 59 SE
SU 68 NW
SU 69 SW



Ordnance Survey information reproduced with the sanction of the Controller, H.M.S.O.

Reproduction of this map in whole or in part is prohibited without the prior permission of M.A.F.F.

This map is accurate only at the scale shown.

© Crown Copyright reserved 1989.



Location of Auger Borings

Area A Review of grading

5 Auger boring

2 Profile pit

Surveyed by the Resource Planning Group 5/89
Map compiled and produced by the Cartographic Unit,
Farm and Countryside Service, South East Region, Reading.

Reference no. 3303/018/89

SOURCE MAPS
Reduced from
1:10,000 sheets
SU 58 NE
SU 59 SE
SU 68 NW
SU 69 SW



Ordnance Survey information reproduced with the sanction of the Controller, H.M.S.O.

Reproduction of this map in whole or in part is prohibited without the prior permission of M.A.F.F.

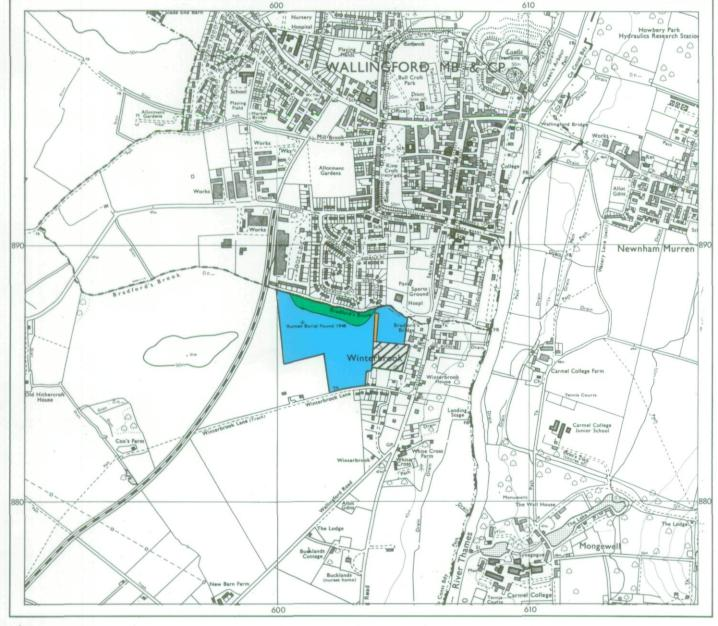
This map is accurate only at the scale shown.



SCALE 1 15 000

100 0 100 200 300 400 500 600 700 800 900 1000

Metres





AGRICULTURAL LAND

Grade		Quality	Area	% of	Total
Grade 1	Not present	excellent	ha		%
Grade 2		very good	9·8 ha		87 %
Grade 3a	a e	good	1.4 ha		13 %
Grade 3b	Not present	moderate	ha		%
Grade 4	Not present	poor	ha		%
Grade 5	Not present	very poor	ha		%

Total area of agricultural land 11:

Agricultural buildings

Woodland

100

Not surveyed



NON-AGRICULTURAL LAND

Land predominantly in urban use

Land in non-agricultural use

Edita in non agricultarar acc

Total area of site

12.75 ha

For further information consult "Agricultural Land Classification of England and Wales (Revised guidelines and criteria for grading the quality of agricultural land)", M.A.F.F., 1988.

SOURCE MAPS

Reduced from 1:10,000 sheets SU 58 NE SU 68 NW



Surveyed by the Resource Planning Group 5/89
Map compiled and produced by the Cartographic Unit,
Farm and Countryside Service, South East Region, Reading.
Reference no. 3303/018/89

Ordnance Survey information reproduced with the sanction of the Controller, H.M.S.O.

Reproduction of this map in whole or in part is prohibited without the prior permission of M.A.F.F.

This map is accurate only at the scale shown.

© Crown Copyright reserved 1989.



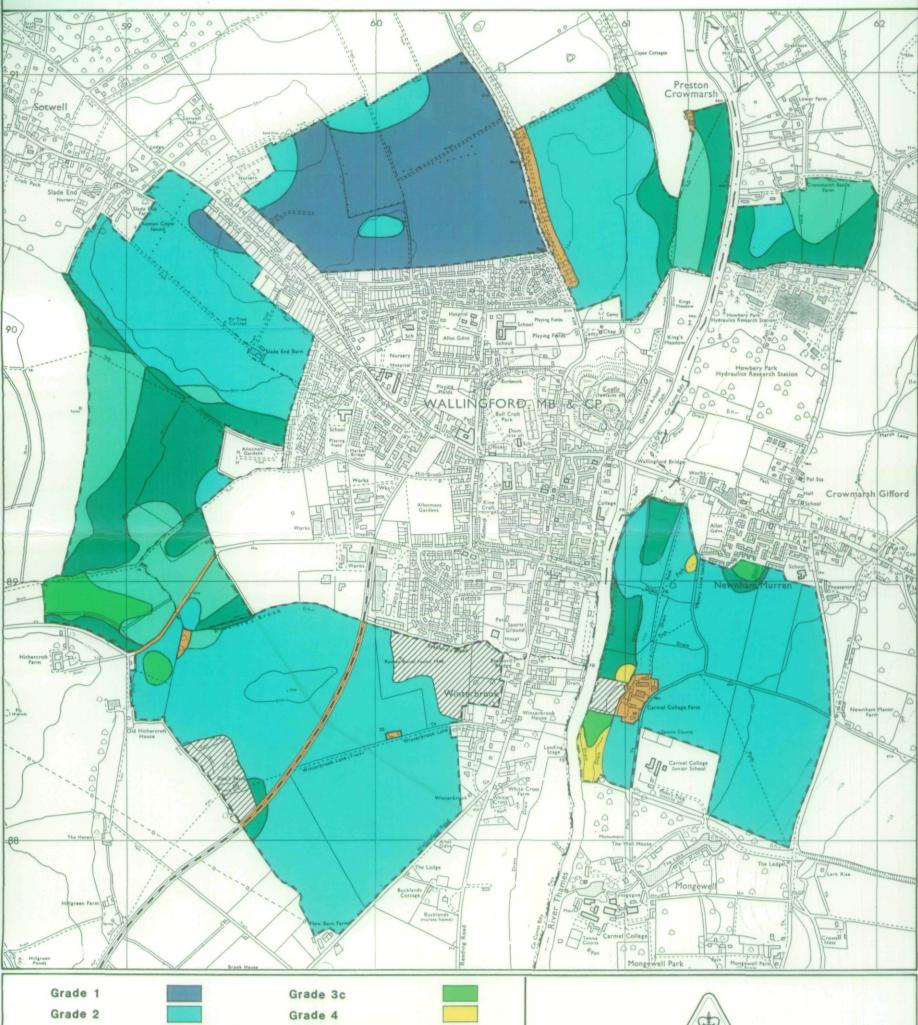
SCALE 115 000

100 0 100 200 300 400 500 600 700 800 900 1000

Metres

WALLINGFORD LOCAL PLAN

Agricultural Land Classification



Grade 3a Grade 3b

Non-agricultural

Not surveyed

Scale 1:15 000

Surveyed and drawn at 1:10 000 scale and photographically reduced Extract from Ordnance Survey sheets SU58NE,59SE,68NW,69SW



Surveyed by the Resource Planning Group, Sept. & Oct. 1985 and drawn by the Cartographic Unit, M.A.F.F., Land and Water Service, Reading.

© Crown Copyright