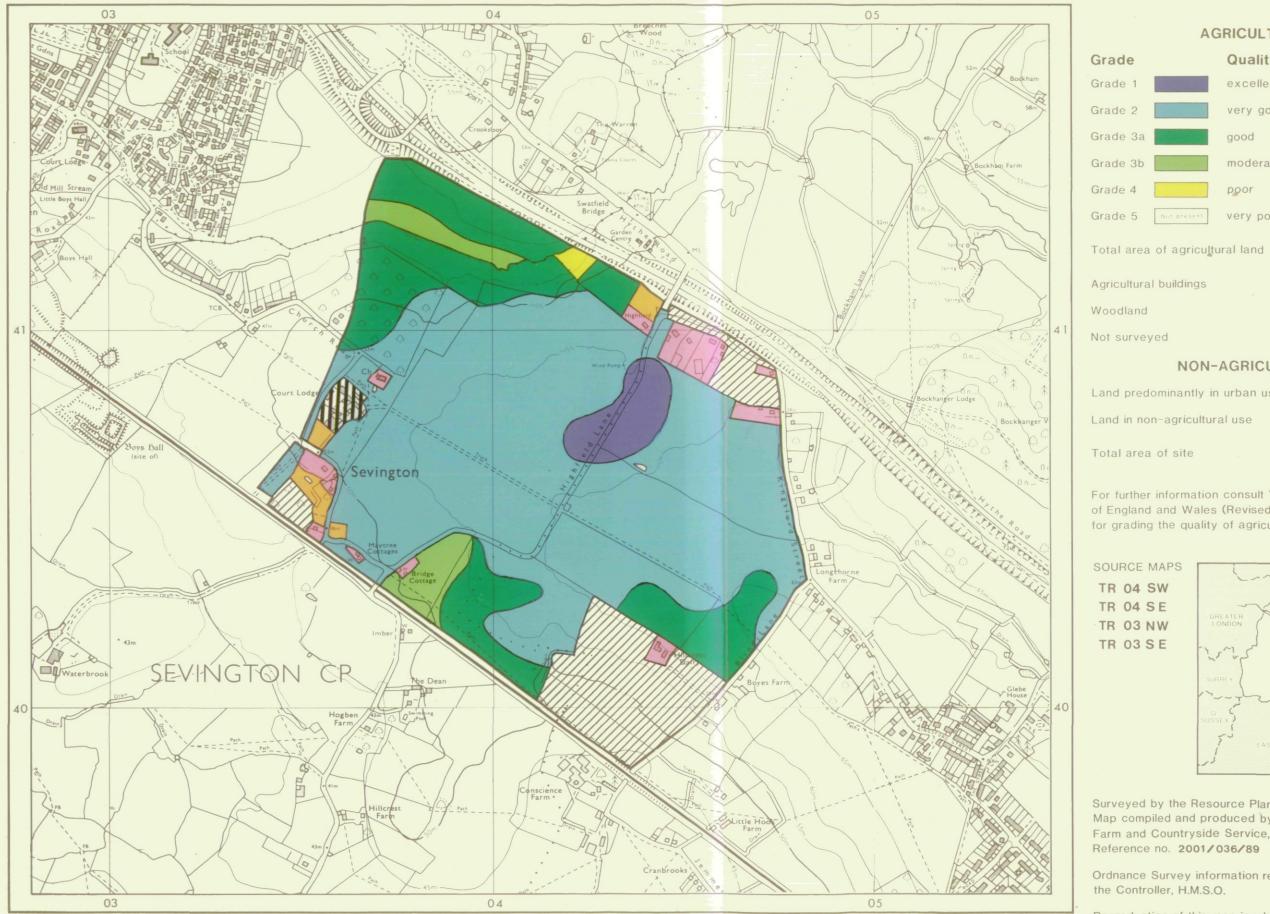
Ashford Local Plan. Land at Sevington





AGRICULTURAL LAND

Gra	de		Quality	Area	% of Total
Grad	de 1		excellent	4 ⋅ 57 ha	4 %
Grad	de 2		very good	77·24 ha	68 %
Grad	de 3a		good	26·42 ha	23 %
Grad	de 3b		moderate	5·12 ha	4 %
Grad	de 4		poor	0-52 ha	1 %
Grad	de 5	Not present	very poor	ha	%

Agricultural buildings

Woodland

Not surveyed



NON-AGRICULTURAL LAND

Land predominantly in urban use

Land in non-agricultural use

Total area of site

136.72 ha

For further information consult "Agricultural Land Classification of England and Wales (Revised guidelines and criteria for grading the quality of agricultural land)", M.A.F.F., 1988.

SOURCE MAPS

TR 04 SW TR 04 SE TR 03 NW TR 03 S E



Surveyed by the Resource Planning Group 7, 12/89 1/90 Map compiled and produced by the Cartographic Unit, Farm and Countryside Service, South East Region, Reading. Reference no. 2001/036/89

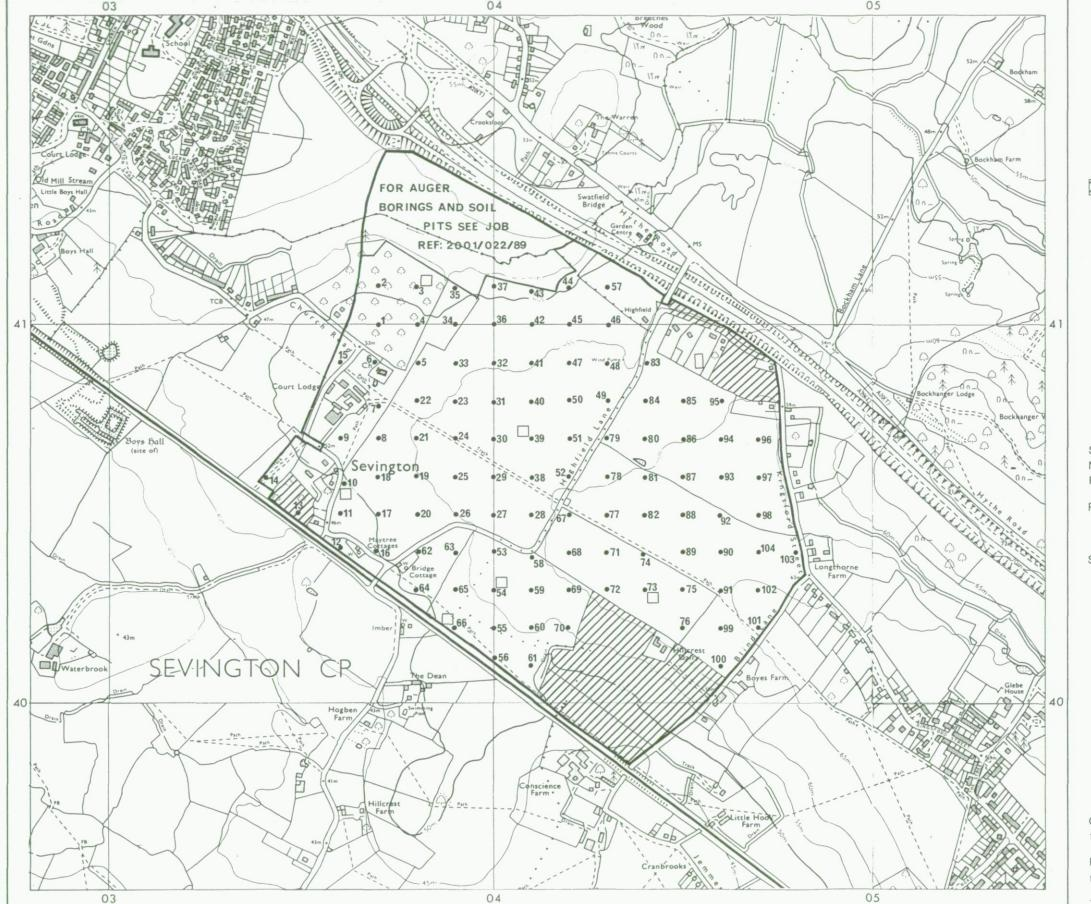
Ordnance Survey information reproduced with the sanction of the Controller, H.M.S.O.

Reproduction of this map in whole or in part is prohibited without the prior permission of M.A.F.F.



300 400 500 600 700 800 900 1000 This map is accurate only at the scale shown.

Ashford Local Plan. Land at Sevington





• 5 Auger boring

Profile pit

Not surveyed

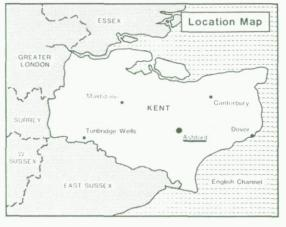
Surveyed by the Resource Planning Group 7, 12/89 1/90
Map compiled and produced by the Cartographic Unit,
Farm and Countryside Service, South East Region, Reading.

Reference no. 2001/036/89

SOURCE MAPS

TR 04 SW TR 04 SE TR 03 NW

TR 03 NE



Ordnance Survey information reproduced with the sanction of the Controller, H.M.S.O.

Reproduction of this map in whole or in part is prohibited without the prior permission of M.A.F.F.

This map is accurate only at the scale shown.



SCALE 1 10 000

100 0 100 200 300 400 500 600 700 800 900 1000