



Kingswood. North Sheet

	Le	egend	
		Quality	Area (ha)
e 1	*	Excellent	0.0
e 2	*	Very Good	0.0
e 3a	*	Good	0.0
e 3b		Moderate	466.8
e 4		Poor	2.7
e 5	*	Very Poor	0.0
	*	Agricultural land not surveyed	0.0
		Other land	147.5
		Boundary of survey area	
	Total agr	ricultural land area	469.5
	* Not prese	Total survey area nt within survey area	617.0

		Scale -	1:20,00	00	
0	200	400	600	800	1000
					Metres

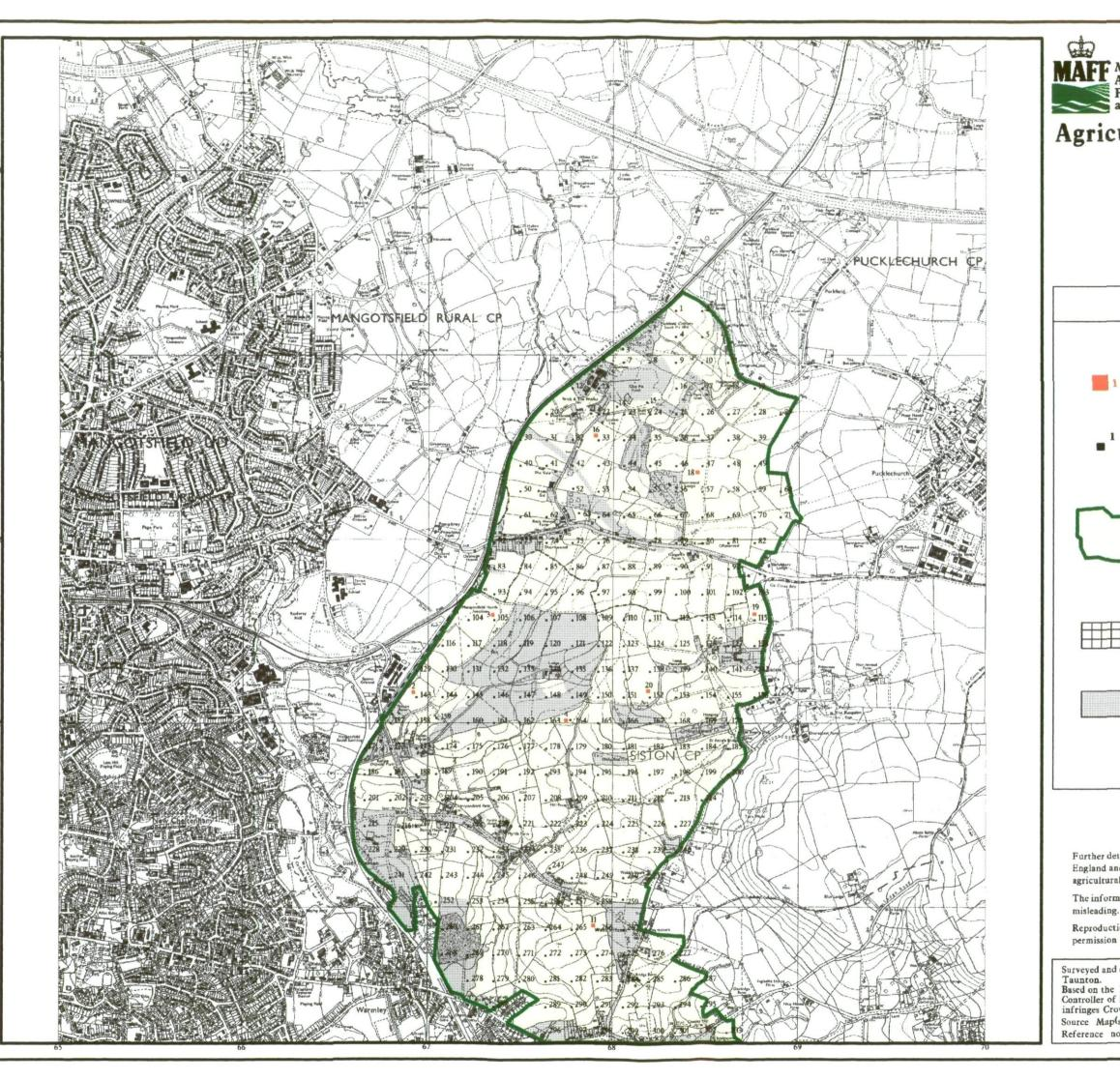
Further details contained in MAFF (1988) Agricultural Land Classification of England and Wales - Revised guidelines and criteria for grading the quality of agricultural land. MAFF (Publications), London SE99 7TP.

The information is accurate at the base map scale but any enlargement would be

Reproduction in whole or in part by any means is prohibited without the prior permission of MAFF.

Surveyed and drawn by the Resource Planning Team, ADAS Statutory Unit,

Taunton. Based on the 1984 Ordnance Survey 10000 map with the permission of the Controller of Her Majesty's Stationery Office. Unauthorised reproduction infringes Crown copyright and may lead to prosecution or civil proceedings. Source Map(s): ST67NE,ST67SE MAFF Licence No: GD272361 Reference no: 77 /95 North Crown Copyright Reserved 1996





Kingswood. North Sheet

Sample Point Map Legend

1	Location of soil pit
1	Location of auger sample point
3	Boundary of survey area
	Agricultural land not surveyed
	Other land
0	Scale - 1:20,000 200 400 600 800 1000 Metres
r details cont	ained in MAFF (1988) Agricultural Land Classification of

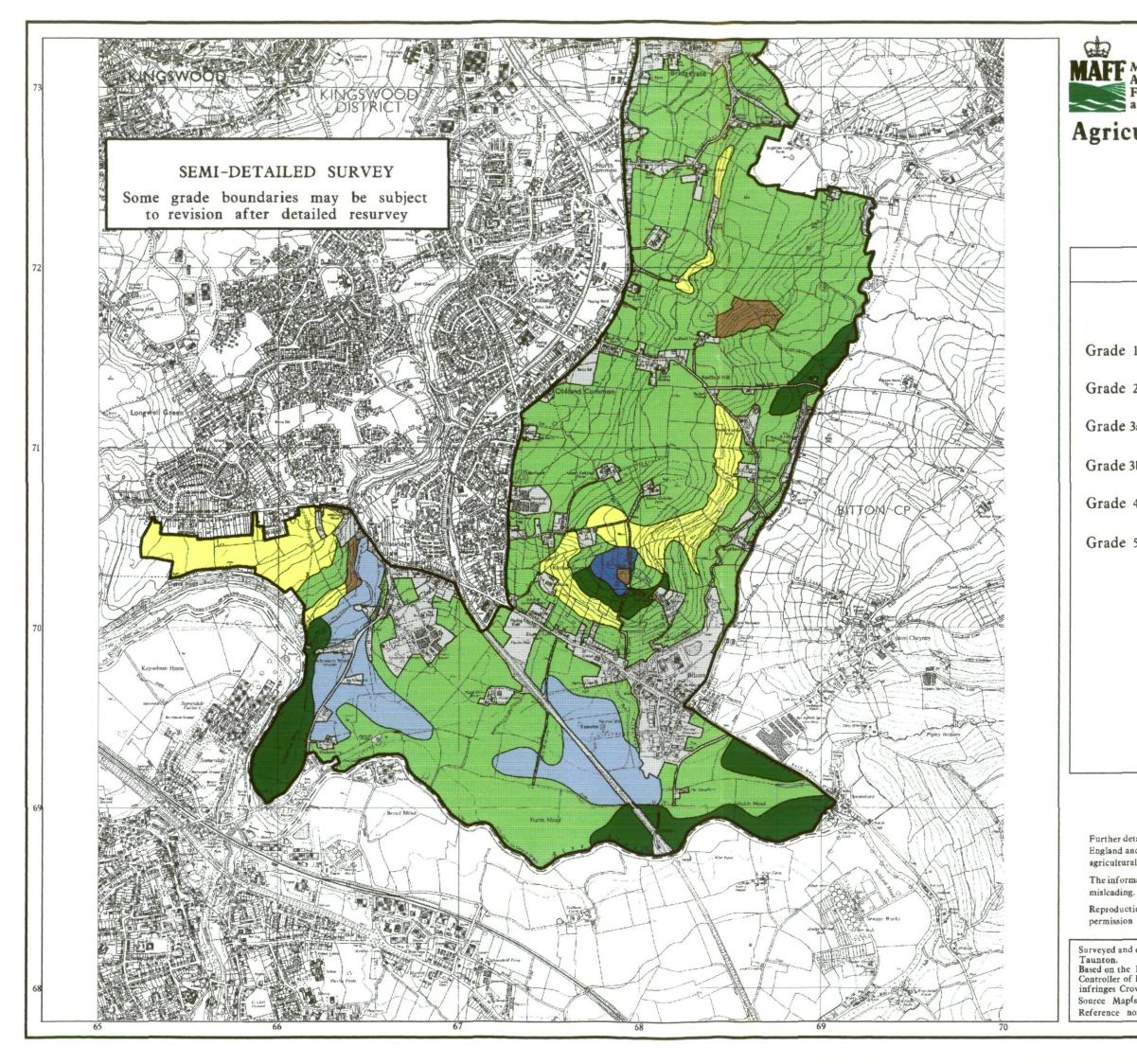
England and Wales - Revised guidelines and criteria for grading the quality of agricultural land. MAFF (Publications), London SE99 7TP.

The information is accurate at the base map scale but any enlargement would be

Reproduction in whole or in part by any means is prohibited without the prior permission of MAFF.

Surveyed and drawn by the Resource Planning Team, ADAS Statutory Unit,

Taunton. Based on the 1984 Ordnance Survey 10000 map with the permission of the Controller of Her Majesty's Stationery Office. Unauthorised reproduction infringes Crown copyright and may lead to prosecution or civil proceedings. MAFF Licence No: GD272 Source Map(s): ST67NE,ST67SE MAFF Licence No: GD272361 Crown Copyright Reserved 1996 Reference no: 77 /95 North





Kingswood. South Sheet

Legend					
		Quality	Area (ha)		
e 1		Excellent	3.9		
e 2		Very Good	55.4		
e 3a		Good	52.7		
e 3b		Moderate	435.9		
e 4		Poor	59.8		
e 5		Very Poor	7.3		
	*	Agricultural land not surveyed	0.0		
		Other land	125.4		
		Boundary of survey area			
	Total age	icultural land area	6.15.0		
	* Not prese	Total survey area nt within survey area	740.4		

		Scale -	1:20,000		
0	200	400	600	800	1000
					Metres

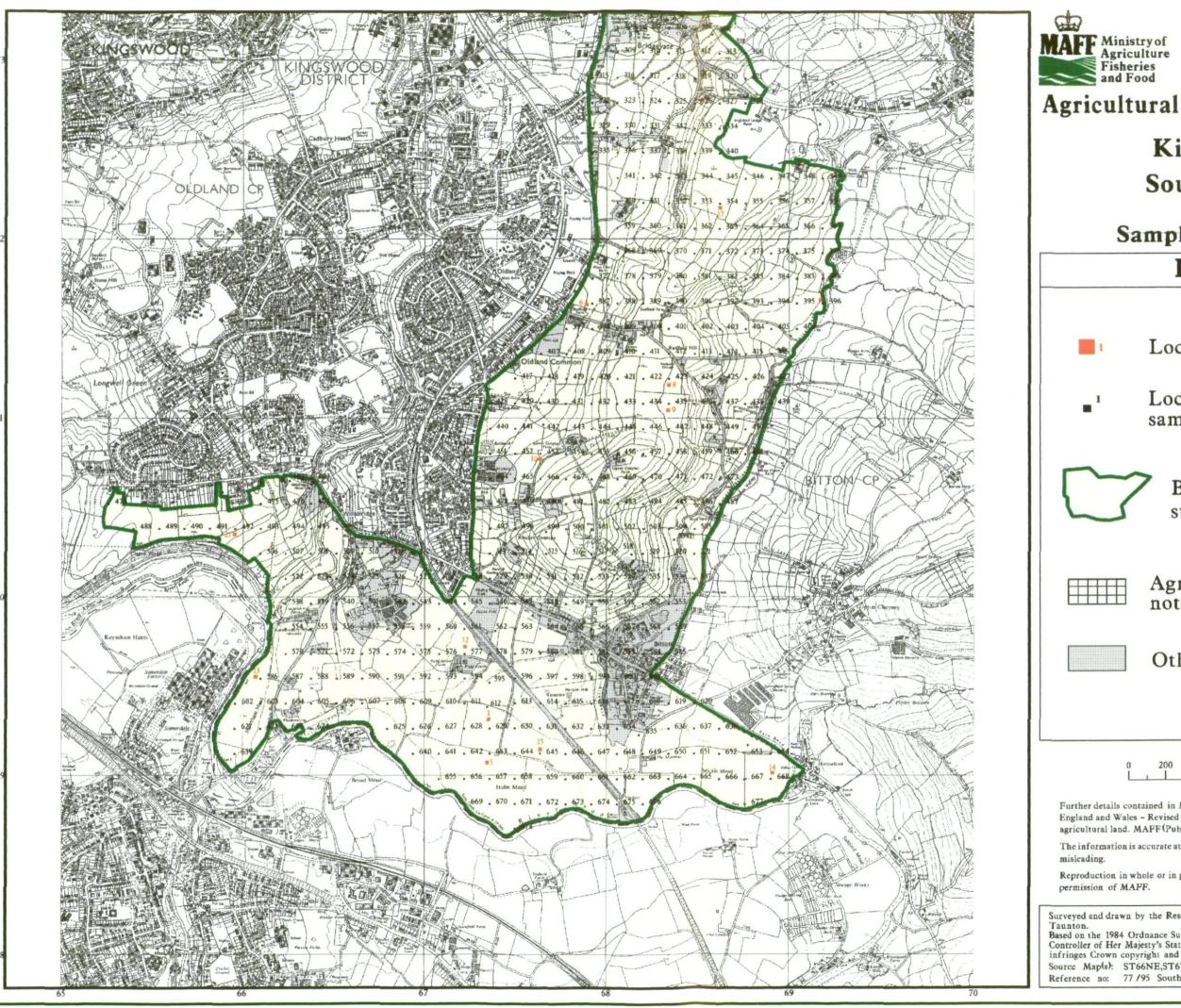
Further details contained in MAFF (1988) Agricultural Land Classification of England and Wales - Revised guidelines and criteria for grading the quality of agricultural land. MAFF (Publications), London SE99 7TP.

The information is accurate at the base map scale but any enlargement would be

Reproduction in whole or in part by any means is prohibited without the prior permission of MAFF.

Surveyed and drawn by the Resource Planning Team, ADAS Statutory Unit,

Based on the 1984 Ordnance Survey 10000 map with the permission of the Controller of Her Majesty's Stationery Office. Unauthorised reproduction infringes Crown copyright and may lead to prosecution or civil proceedings. Source Map(s): ST66NE,ST67SE MAFF Licence No: GD272361 Crown Copyright Reserved 1996 Reference no: 77 /95 South





Kingswood. South Sheet

Sample Point Map Legend

1	Location of soil pit
Ĩ	Location of auger sample point
3	Boundary of survey area
	Agricultural land not surveyed
	Other land
	Scale - 1:20,000

0		200		400		600		800	1000
L_	-		-		-		-		Metr

Further details contained in MAFF (1988) Agricultural Land Classification of England and Wales - Revised guidelines and criteria for grading the quality of agricultural land. MAFF (Publications), London SE99 7TP.

The information is accurate at the base map scale but any enlargement would be

Reproduction in whole or in part by any means is prohibited without the prior permission of MAFF.

Surveyed and drawn by the Resource Planning Team, ADAS Statutory Unit,

Taunton. Based on the 1984 Ordnance Survey 10000 map with the permission of the Controller of Her Majesty's Stationery Office. Unauthorised reproduction infringes Crown copyright and may lead to prosecution or civil proceedings. MAFF Licence No: GD272361 Source Map(s): ST66NE,ST67SE Reference no: 77 /95 South Crown Copyright Reserved 1996