Ecology of Watercourses Characterised by Ranunculion fluitantis and Callitricho-Batrachion Vegetation





Conserving Natura 2000 Rivers Ecology Series No. 11

Ecology of Watercourses Characterised by Ranunculion fluitantis and Callitricho-Batrachion Vegetation

Conserving Natura 2000 Rivers Ecology Series No. 11

TW Hatton-Ellis & N Grieve

For more information on this document, contact:

English Nature Northminster House Peterborough PEI IUA Tel: +44 (0) 1733 455100 Fax: +44 (0) 1733 455103

This document was produced with the support of the European Commission's LIFE Nature programme. It was published by **Life in UK Rivers**, a joint venture involving English Nature (EN), the Countryside Council for Wales (CCW), the Environment Agency (EA), the Scottish Environment Protection Agency (SEPA), Scottish Natural Heritage (SNH), and the Scotland and Northern Ireland Forum for Environmental Research (SNIFFER).

© (Text only) EN, CCW, EA, SEPA, SNH & SNIFFER 2003

ISBN 1 85716 723 6

A full range of Life in UK Rivers publications can be ordered from:

The Enquiry Service English Nature Northminster House Peterborough PEI IUA Email: enquiries@english-nature.org.uk Tel: +44 (0) 1733 455100 Fax: +44 (0) 1733 455103

This document should be cited as: Hatton-Ellis TW & Grieve N (2003). *Ecology of Watercourses Characterised by* Ranunculion fluitantis *and* Callitricho-Batrachion *Vegetation*. Conserving Natura 2000 Rivers Ecology Series No. 11. English Nature, Peterborough.

Technical Editor: Lynn Parr Series Ecological Coordinator: Ann Skinner

Cover design: Coral Design Management, Peterborough. Printed by Astron Document Services, Norwich, on Revive, 75% recycled post-consumer waste paper, Elemental Chlorine Free. IM.

Cover photo: Nigel Holmes

Conserving Natura 2000 Rivers

This account of the ecological requirements of watercourses characterised by *Ranunculion fluitantis* and *Callitricho-Batrachion* vegetation has been produced as part of **Life in UK Rivers** – a project to develop methods for conserving the wildlife and habitats of rivers within the Natura 2000 network of protected European sites. The project's focus has been the conservation of rivers identified as Special Areas of Conservation (SACs) and of relevant habitats and species listed in annexes I and II of the European Union Directive on the Conservation of Natural Habitats and of Wild Fauna and Flora (92/43/EEC) (the Habitats Directive).

One of the main products is a set of reports collating the best available information on the ecological requirements of each species and habitat, while a complementary series contains advice on monitoring and assessment techniques. Each report has been compiled by ecologists who are studying these species and habitats in the UK, and has been subject to peer review, including scrutiny by a Technical Advisory Group established by the project partners. In the case of the monitoring techniques, further refinement has been accomplished by field-testing and by workshops involving experts and conservation practitioners.

Life in UK Rivers is very much a demonstration project, and although the reports have no official status in the implementation of the directive, they are intended as a helpful source of information for organisations trying to set 'conservation objectives' and to monitor for 'favourable conservation status' for these habitats and species. They can also be used to help assess plans and projects affecting Natura 2000 sites, as required by Article 6.3 of the directive.

As part of the project, conservation strategies have been produced for seven different SAC rivers in the UK. In these, you can see how the statutory conservation and environment agencies have developed objectives for the conservation of the habitats and species, and drawn up action plans with their local partners for achieving 'favourable conservation status'.

Understanding the ecological requirements of river plants and animals is a prerequisite for setting conservation objectives, and for generating conservation strategies for SAC rivers under Article 6.1 of the European Habitats Directive. Thus, the questions these ecology reports try to answer include:

- What water quality does the species need to survive and reproduce successfully?
- Are there other physical conditions, such as substrate or flow, that favour these species or cause them to decline?
- What is the extent of interdependence with other species for food or breeding success?

For each of the 13 riverine species and for the *Ranunculus* habitat, the project has also published tables setting out what can be considered as 'favourable condition' for attributes such as water quality and nutrient levels, flow conditions, river channel and riparian habitat, substrate, access for migratory fish, and level of disturbance. 'Favourable condition' is taken to be the status required of Annex I habitats and Annex II species on each Natura 2000 site to contribute adequately to 'favourable conservation status' across their natural range.

Titles in the Conserving Natura 2000 Rivers ecology and monitoring series are listed inside the back cover of this report, and copies of these, together with other project publications, are available via the project website: www.riverlife.org.uk.

Contents

Introduction	
Vegetation community structure in a conservation context	6
Characterisation of CB communities in UK rivers	8
Callitricho-Batrachion communities	10
Applicability outside the UK CB1: Lowland, low-gradient Potamogeton/Sagittaria eutrophic river community CB2: Base-rich Ranunculus penicillatus ssp. pseudofluitans-Callitriche obtusangula	10 12
rivers, including chalk streams CB3: Large <i>Ranunculus</i> rivers	16 20
CB4: Smaller meso-eutrophic rivers CB5: Atlantic bryophyte <i>Callitriche hamulata/Ranunculus penicillatus</i> ssp.	24
penicillatus rivers CB6a: Slow-flowing, base-poor rivers	28 32
CB6b: Fast-flowing, bryophyte-dominated rivers Overview of CB communities in Britain	36 40
Key factors affecting CB communities General attributes of healthy river habitat	40 40
Geology	41
Flow regime	43
Water quality and trophic status Physical habitat	44 45
Ecological impacts	47
Modified flow regime	47
Diffuse pollution and eutrophication	51
Channel modification Impact of introduced species	52 53
River vegetation management	54
Rehabilitation	56
Setting objectives	57
Defining favourable conservation status	57
Summary of research requirements	58
References	59
Appendix A: Macrophyte groups and species used in the determination of CB communities	63

Introduction

Watercourses characterised by submerged or floating-leaved vegetation form a priority habitat of international importance, and are listed on Annex II of the Habitats Directive. The riverine plant communities occurring in the UK are important in a European context (Mainstone 1999), and provide good examples of the range of river types and variability of associated plant communities.

Semi-natural watercourses are dynamic habitats, subject to many influences that can act alone or in combination to affect the distribution, composition and abundance of associated plant communities. Such rivers are intimately connected to floodplain habitats and function as important wildlife corridors, connecting otherwise isolated or fragmented habitats in the wider countryside. Aquatic plant communities comprise a significant component of the physical and biological diversity, habitat structure and ecology of river channels, providing habitat and food for a range of species, particularly invertebrates and fish. Aquatic plants also influence and modify flow, nutrient and sediment dynamics.

Concern has been increasing about recent declines in macrophyte diversity in European rivers (Wiegleb et al. 1991; Dawson & Newman 1999; WWF 1999; Environment Agency undated). This has been attributed to a number of interrelated factors, including nutrient enrichment, siltation, low flows arising from drought and over-abstraction of groundwater, and unsuitable management practices. Consequently, there has been a rapid decline of many of the plant species associated with this habitat, including Potamogeton spp. (Wiegleb et al. 1991), Groenlandia



Tristan Hatton-Ellis/CCW

Aquatic plant communities, such as beds of *Ranunculus* species, play a significant part in the ecology and diversity of watercourses, prodiving habitat and food, and modifying river dynamics.

densa, Oenanthe fluviatilis (Preston & Croft 1997) and Ranunculus fluitans (Cook 1966).

The definition of watercourses characterised by *Ranunculion fluitantis* and *Callitricho-Batrachion* (CB) communities is very wide, in practice covering the majority of rivers and streams with aquatic plant communities of note. This is reflected in the wide range of rivers in the UK that have been proposed for designation as Special Areas of Conservation (SACs) for this feature (Table 1).

This report defines the habitat and presents an initial classification system for its characteristic macrophyte assemblages, with information on associated habitat, impacts and management. This is

Wales	Afon Gwyrfai & Llyn Cwellyn	Gwynedd
Wales	Afon Teifi	Ceredigion/Pembrokeshire
Wales	Afonnydd Cleddau	Pembrokeshire
Northern Ireland	Cladagh	Fermanagh
Northern Ireland	Foyle	Tyrone/Londonderry
Northern Ireland	Owenkillew	Tyrone
England	River Axe	Devon / Dorset
England	River Avon (Hampshire)	Hampshire
England	River Eden	Cumbria
Wales / England	River Dee & Llyn Tegid	Gwynedd/Conwy/Denbighshire/Wrexham /Cheshire
England	River Derwent (Yorkshire)	Yorkshire
England	River Itchen	Hampshire
England	River Kent	Cumbria
England	River Lambourn	Hampshire/Dorset
England	River Mease	Lincolnshire/Shropshire
England / Scotland	River Tweed	Northumberland/Roxburgh/Selkirkshire
Wales	River Usk	Powys/Monmouthshire/Newport
England	River Wensum	Norfolk
Wales / England	River Wye	Powys/Herefordshire/Monmouthshire
Northern Ireland	Upper Ballinderry	Tyrone

Table I. River SACs in the UK designated for the watercourses of plain, submontane levels characterised by Ranunculion fluitantis and Callitricho-Batrachion vegetation.

considered necessary because the feature as defined is too broad for a single set of conservation guidelines to cover it. For example, upland sites on acidic geology may be primarily threatened by sheep grazing and acid deposition, whereas lowland sites may be much more prone to eutrophication and abstraction. This is dealt with in detail in the next three sections.

The composition and condition of macrophyte communities can be useful for monitoring the health of a river ecosystem and interpreting the main impacts. When considering rehabilitation, an understanding of natural river dynamics and geomorphology is essential.

Vegetation community structure in a conservation context

The definition of riverine plant assemblages has always been problematic. The description of plant communities typically seeks to define them with reference to geographical or environmental gradients. More than many other habitats, river plant communities are in constant flux, with physical disturbance resulting in short-term interactions, and cycles (see Haslam 1978 for several examples). These seasonal and successional effects often mask wider-scale ecological patterns and make reliable identification of distinct communities difficult.

Consequently, phytosociology is not widely employed in British aquatic systems. Since aquatic plant associations tend to vary according to many factors, it is not usually possible to transpose central European phytosociological classifications, such as that of Ellenberg (1978), to British floras. The only serious attempt to do this was carried out by Rodwell *et al.* (1995). However, their classification is not applicable on a UK scale because it has a large number of geographical and ecological gaps.

The Interpretation Manual (EURI5), compiled to assist member countries to identify habitats listed in the Habitats Directive, describes running water as:

Sections of water courses with natural or semi-natural dynamics (minor, average and major beds) where the water quality shows no significant deterioration.

The original definition of Habitat 3260 was based on the CORINE classification system (EEC1991). This has now been replaced with the EUNIS system (Council Directive 97/62/EC) as:

Water courses of plain to montane levels, with submerged or floating vegetation of the *Ranunculion fluitantis* and *Callitricho-Batrachion* (low water level during summer) or aquatic mosses (Habitat 3260).

The EUNIS habitat classification was developed to facilitate harmonised description and collation of data across Europe, and builds on the original CORINE and Palaearctic Habitat Classifications. The EUNIS website [http://mrw.wallonie.be] describes how the various habitat codes and definitions relate between classifications.

EUNIS guidance lists the plants associated with Habitat 3260 as:

Ranunculus saniculifolius, R. trichophyllus, R. fluitans, R. peltatus, R. penicillatus ssp. penicillatus, R. penicillatus spp. pseudofluitans, R. aquatilis, Myriophyllum spp., Callitriche spp., Sium erectum (Berula erecta), Zannichellia palustris, Potamogeton spp. and Fontinalis antipyretica.

Habitat 3260 therefore represents a wide range of flowing waters and is based upon a phytosociological description that reflects the categorisation of *Ranunculus* species and plant communities in the European mainland (Wiegleb & Herr 1985, Haslam 1987). Emphasis is placed on *Ranunculus* species in the description, with a list of seven species and subspecies. In contrast, other genera are simply listed generically, for example, *Callitriche* spp. This may partly reflect the specific conservation importance attached to riverine *Ranunculus* species, which are widely perceived as being in decline in UK rivers (Dawson & Newman 1999; NTH Holmes, pers. com.). This, and the phrase '*Ranunculion fluitantis*' in the name has led to this habitat being commonly referred to as '*Ranunculus* rivers', and even to a perception that only *Ranunculus* species are important in the habitat.

However, more detailed examination indicates that a wider interpretation of the habitat is necessary. Phytosociological evidence (for example, see the classification and discussion in Rodwell *et al.* 1995) indicates that a wide range of species may be involved, and that the *Callitricho-Batrachion* community is 'most characteristic of fast to very swift, often spatey waters in small sandy or gravelly streams (Rodwell *et al.* 1995). Other genera, such as *Potamogeton*, also have species that are rare and declining in aquatic habitats, including rivers (see Preston & Croft 1997).

Unlike other aquatic genera, *Ranunculus* is a large and diverse genus that includes many terrestrial herbs. Even the characteristic subgenus *Batrachium* includes a number of species not normally found in rivers (for example, *R. baudotii*, a saline lagoon species, or *R. tripartitus*, which occurs in temporary ponds). Furthermore, weed cutting may have artificially enhanced many *Ranunculus* populations by removing competing species (see Ecological Impacts, p. 47). Thus, although *Ranunculus* spp. may be an important and often dominant component of this vegetation type, the heavy emphasis on this genus is not necessarily representative of the habitat as a whole.

Previous UK classification systems (Dawson & Szoszkiewicz 1999, Rodwell 1995) do not provide complete coverage of Habitat 3260. Apart from the usual problem of sampling sufficient sites, there are several reasons for this. The description of river macrophyte communities is extremely problematic, because these are comparatively species-poor systems consisting of a range of clonal species growing patchily in a complex, disturbed habitat. This makes community description extremely sensitive to patch scale. In Europe, *Ranunculus* communities are considered highly mixed and variable in species composition (Wiegleb & Herr 1985), and individual species may have different ecological requirements and habitat tolerances in different countries. Haslam (1987) describes plant communities for rivers in the European Union and illustrates how these differ between countries.

In this publication we have taken the approach of classifying entire (500 m) river sections, rather than identifying individual communities within these sections. This is because many 'communities' identified at a smaller scale are in fact patches of individual species (see Rodwell *et al.* 1995, for example), so that the principal aim of phytosociology, the simplification of complex patterns, is not achieved. Although

riverine plants are not particularly easy to categorize in communities, it is possible to classify distinct community groups in the UK that have a recognised distribution depending upon geology, river type and ecological requirements of the plants (Haslam 1978, Spink *et al.* 1997). The data used to determine and describe UK river types and CB communities in a standardised manner were obtained from the JNCC (Joint Nature Conservation Committee) Rivers Database (Holmes *et al.* 1999a).

Characterisation of CB communities in UK rivers

The UK is geologically diverse and the range of river types present reflects this (Raven et al. 1998, Holmes et al. 1999a). Holmes et al. (1999a) compiled a large database of UK macrophyte communities, surveyed at a reach scale (0.5 km), and classified these using TWINSPAN. They highlighted geology, altitude and gradient as important features separating the main types, which are then described on the basis of their plant communities. Although the communities defined by Holmes et al. (1999a) are a useful description of the overall character of UK rivers, they are unsuitable for identification and characterisation of *Ranunculion fluitantis* and *Callitricho-Batrachion* communities, because:

- The river communities identified do not always correlate with the distribution of aquatic species. Terrestrial or mire species were also included in the survey and these often have a large impact on the final community.
- There is no means of identifying which sites within any given type contain *Ranunculion fluitantis/Callitricho-Batrachion* communities.

Work has recently been undertaken to provide an interpretation of the JNCC River Community Types as characterised by *Ranunculion fluitantis* and *Callitricho-Batrachion* (CB) vegetation, based on analysis of the JNCC Rivers database (TW Hatton-Ellis, in prep). This uses a slightly different approach to that of Holmes *et al.* (1999a). Using the EUNIS guidance, key taxa for defining the habitat were subdivided into seven main vegetation groups (see Appendix A), reflecting a combination of the taxa identified in the directive and ecological components of a healthy aquatic plant community. These are here termed 'vegetation components' (the term guilds is probably inappropriate due to the strong taxonomic bias) and are listed in Table 2.

Crowfoots	Selected batrachian Ranunculus spp.
Starworts	All Callitriche spp.
Pondweeds	All Potamogeton spp., plus Groenlandia and Zannichellia spp.
Milfoils	Myriophyllum spp.
Bryophytes	A selection of important mosses and liverworts characteristic of rivers,
	including Fontinalis spp.
Emergents	Selected emergents closely associated with the above vegetation
Other aquatics	Mainly submerged and floating-leaved species commonly occuring in rivers

Table 2. Summary of vegetation components in CB vegetation (see also Appendix A).

Six different communities have been provisionally identified (CB1–CB6), and Table 3 shows their occurrence in relation to the River Types defined by Holmes *et al.* (1999a). Type IV sites have been excluded from the survey as these are impacted rivers (Holmes *et al.* 1999a). The analysis did not include data from Northern Ireland, as neither *Callitriche* nor *Ranunculus* spp. were identified to species.

CB plant communities occur in a wide range of UK river types (Table 3) and provisional descriptions are given below, with reference to characteristic species composition. Maps showing their distribution have been produced from the JNCC Rivers Database. This work is designed to assist with the process of describing differences between macrophyte assemblages in a river, identifying key species of conservation interest and **possible** indicators of favourable or unfavourable condition. It will also help to factor out the effects of variables such as stream power and geology when assessing conservation status at a site level.

JNCC subtype	СВІ	CB2	CB3	CB4	CB5	CB6A	CB6B	qualifying CB Sites	in JNCC subtype	subtype qualifying as CB
la	17							17	18	94
lb	21	Ι						22	23	96
lc	44	12						56	58	97
lla	36	6	2					44	54	81
llb	44	9	14	3				70	71	99
llc	18	4	I	I				24	39	62
Illa		19						19	19	100
IIIb	3	52	6	4				65	71	92
IVa	4	30	5	5				44	86	51
IVb	1	8	I	I				10	17	59
IVc		I	I	2				4	16	25
Va				6				6	45	13
Vb		9	7	20				36	69	52
Vc	Ì	2		5	I			8	24	33
Vd	Ì			4	14			18	26	69
Ve				I	9			11	31	35
Vla			27	5				32	32	100
Vlb	Ì		23	6				29	29	100
Vlc			6	15	21			42	68	62
VId		I		19	23			43	53	81
Vle				6				6	20	30
VIIa				4	4			8	13	62
VIIb				I	I			2	23	9
VIIc		I		4	3	2		10	18	56
VIId				2	17			19	22	86
VIIIa					2			2	36	6
VIIIb					34			34	73	47
VIIIc					8			8	44	18
VIIId					26	I	4	31	39	79
VIIIe				1	15			16	55	29
IXa		3		6			I	10	19	53
IXb						18	2	20	25	80
IXc				2	5	20	7	34	46	74
Xa					9	4	26	39	75	52
Xb					I		5	6	22	27
Xc						2	I	3	48	6
Xd						3	4	7	30	23
Xe					4	I	18	23	52	44
All	188	158	93	123	197	51	68	878	1509	58

Table 3. Ranunculion fluitantis and Callitricho-Batrachion communities related to JNCC River Community Subtype.

The abundance and diversity of component plants in a macrophyte community can indicate 'condition' by comparing the number of species and representativeness observed against that expected to be present in a high quality site for a particular river type (reference site). Indicator species will provide useful information regarding the type of impacts and causes of unfavourable condition (Haslam 1978, 1998).

Callitricho-Batrachion communities

The descriptions below summarise the communities identified by TWINSPAN. For each community, they indicate species most often dominant in each of the seven vegetation components, and species commonly associated with them. Note that not all species need to be present for a site to fall into a particular type.

A guideline number of vegetation components per 500 m site is also shown. Since different taxa are sensitive to different impacts, a larger number of taxa tends to reflect lower impact and/or increased habitat diversity. Although some upland habitats may naturally contain very few macrophyte species, these sites are generally considered not to qualify as *Callitricho-Batrachion* or *Ranunculion fluitantis* habitat.

An attempt has also been made to identify indicators of change by type.

- Sensitive species those likely to be lost following ecological damage or disturbance are indicated by *.
- Opportunist species likely to increase following disturbance are indicated by \$. These species may be characteristic of the community and are not in themselves indicative of poor condition. However, sections containing only these species, or extensive cover of these species, should be viewed as potentially impacted.

Applicability outside the UK

This work has been carried out using only British data, largely because this was the only dataset available with a reasonable spread of sites. It is hoped that this classification provides further insights into what is undoubtedly a difficult community to describe and classify throughout Europe. Many of the above communities will no doubt be recognisable to aquatic botanists in Europe, though there will also be differences in detail. Some reasons for this may include:

- Individual species are missing (for example, *Callitriche cophocarpa* and *Ranunculus saniculifolius* do not occur in Britain).
- The same species has different habitat preferences (for example, *Ranunculus penicillatus* ssp. *penicillatus* occurs only in rather base-poor water in Britain, whereas in Ireland it is virtually ubiquitous).
- A specific physical habitat is absent from Britain (for example, (snowmelt-influenced rivers).

These issues notwithstanding, it is hoped that this classification can provide a broad framework until more detailed analysis is available from other member states. Comparison with descriptions provided by Haslam (1987) for European vegetation communities suggests that many of these types may approximate quite well to vegetation communities elsewhere in Europe. However, some British communities are likely to be relatively impoverished in comparison to European sites, especially lowland rivers. Some types found in Europe may be absent altogether from Britain (see Haslam 1987). In contrast, some British sites may have a higher diversity than is typical in Europe, especially with respect to bryophytes.



Peter Hayes

Casting on the River Till, a tributary of the Avon, amid a bed of flowering Ranunculus species.

CBI: Lowland, low-gradient Potamogeton/Sagittaria eutrophic river

community

This vegetation type typically occurs on large, slow flowing lowland rivers with a stable base flow and a substrate consisting mainly of silts or clays. *Potamogeton* spp. and *Myriophyllum spicatum* are particularly prominent within the plant community, while *Ranunculus* species are less noticeable than in many other CB types.

The community is mainly restricted to southern and eastern Britain, and is rarely found north of the Humber or west of the Severn Estuary. The best examples are found in Type Ia (for example, lower sections of the Hampshire Avon and River Wensum cSACs, and tributaries of the Thames such as the Loddon and Cherwell). *Ranunculus* spp. are often not particularly prominent, but its presence may be important in this type. Crowfoots are more sensitive to habitat modification, eutrophication and changes in flow regime than many other species in this community.

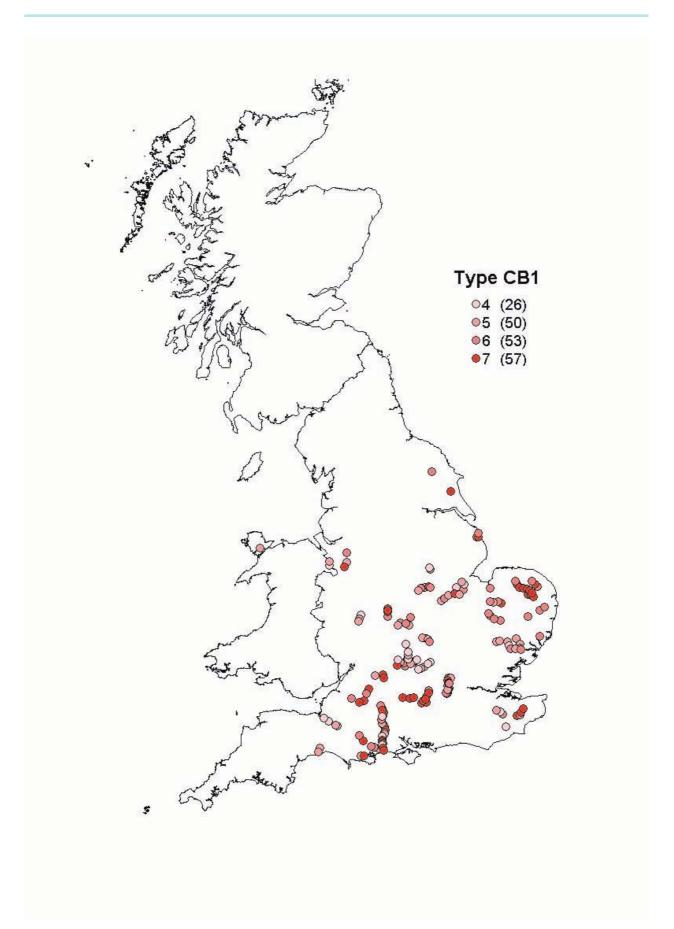
CBI communities are at risk from human impacts, including river engineering, flow regulation and introduced species. Many sites show evidence of eutrophication, expressed by fewer species and increasing dominance of *Potamogeton pectinatus*. It is likely that no truly natural examples of this habitat type remain in Britain, though many sites are nonetheless of high conservation value.

CBI rivers coincide strongly with Type I and to a lesser extent, Type II rivers of Holmes *et al.* (1999a). The best examples are semi-natural, slow-flowing reaches of base-rich rivers with stable flows, generally over an alluvial or clay substrate. Rather surprisingly, there is no clear equivalent of this community in Rodwell *et al.* (1995).



Nigel Holmes

Type CBI typically occurs on large, slow flowing lowland rivers with a stable base flow and a silt or clay substrate, such as the River Loddon (above). *Potamogeton* spp. and *Myriophyllum spicatum* are prominent.



	Frequently abundant	Frequently present (occurs in 50%		
	(Cover >5% in 50% or	or more of sites but not usually		
	more of sites)	abundant)		
Crowfoots	Ranunculus penicillatus ssp.	Ranunculus fluitans*		
Crowloots	pseudofluitans*			
Starworts		Callitriche platycarpa*		
Starworts	_	Callitriche stagnalis ^{\$}		
Pondweeds	Potamogeton pectinatus ^{\$}	Potamogeton crispus ^{\$}		
Followeeds		Potamogeton lucens*		
		Potamogeton natans*		
		Potamogeton perfoliatus*		
Milfoils		Zannichellia palustris		
	_	Myriophyllum spicatum ^{\$}		
Bryophytes	_	Fontinalis antipyretica*		
		Leptodictyum (Amblystegium) riparium ^{\$}		
		Rhynchostegium riparioides		
Other aquatics	Nuphar lutea	Butomus umbellatus		
	Sagittaria sagittifolia	Oenanthe fluviatilis		
Marginal species	Rorippa nasturtium-	Apium nodiflorum		
	aquaticum			
Guideline Number		e, this is typically a diverse community		
of Vegetation	type. However, many sites may have been adversely affected by			
Components	eutrophication or habitat modification.			
Correspondence	C2.1B/P-24.44(p) – Eutrophic vegetation of spring brooks			
with EUNIS	C2.34/P-24.44(p) – Eutrophic vegetation of slow-flowing rivers			
	C2.28/P-24.44(p) – Eutrophic vegetation of fast-flowing streams			
	Euhydrophyte communities of Palaearctic streams rich in nutrients,			
	characterized in particular by Ranunculus fluitans, Ranunculus circinatus,			
	Zannichellia palustris f. fluviatilis, Potamogeton nodosus, Potamogeton			
	lucens, Potamogeton pectinatus, Potamogeton crispus, Sparganium			
		, Callitriche obtusangula, Nuphar lutea and		
	the moss Fontinalis antipyretic			
	(Source: Devillers et al. 2001	/		
Likely European	Widespread in lowland areas	s. Some catchments in Europe may		
distribution	provide better reference sites for this type of vegetation – the			
	relatively unimpacted sections of the Rhône described by Bornette et			
	al. (1998, 2001) may be usefu	ıl.		
Common invasive	Impatiens glandulifera			
aliens	Mimulus spp.			
	Elodea spp.			
	Elodea spp. Azolla spp.			
Likely associated		l mire.		
	Azolla spp.	l mire.		



Type CBI communities are often dominated by species, such as Sagittaria sagittifolia (right).

Nigel Holmes



The River Wensum in Norfolk (above) is a good example of a lowland river with CBI communities.

CB2: Base-rich Ranunculus penicillatus ssp. pseudofluitans-Callitriche obtusangula rivers, including chalk streams

This vegetation type typically occurs on small, lowland rivers on chalk and oolitic limestone geology in southern and eastern England. Flows are stable and substrates dominated by sand, gravels and pebbles. CB2 rivers are recognised as of international conservation importance through the UK Biodiversity Action Plan (BAP), and good examples include the rivers Test, Itchen and Frome, and sections of the Hampshire Avon cSAC. The Kent Stour, River Hull in Yorkshire and River Rother in West Sussex may also contain this vegetation type.

Ranunculus penicillatus ssp. pseudofluitans, Callitriche spp. and Fontinalis antipyretica often dominate the plant community. Dense riparian communities including Berula erecta, Oenanthe fluviatilis, Rorippa nasturtium-aquaticum and sedges such as Carex acutiformis are frequent. Hippuris vulgaris and Groenlandia densa may also occur in good examples of this type. Ranunculus peltatus may be present in the upper reaches (winterbournes) of such rivers.

In marked contrast with CBI, species requiring slow flow or eutrophic conditions are generally absent. Thus Potamogeton spp., Myriophyllum spicatum, Nuphar lutea and Sagittaria sagittifolia are either rare or absent altogether (but see also the notes on effects of weed cutting, p. 54). The occurrence of M. spicatum, S. sagittifolia or Potamogeton pectinatus, or the dominance of Zannichellia palustris, may indicate eutrophication.

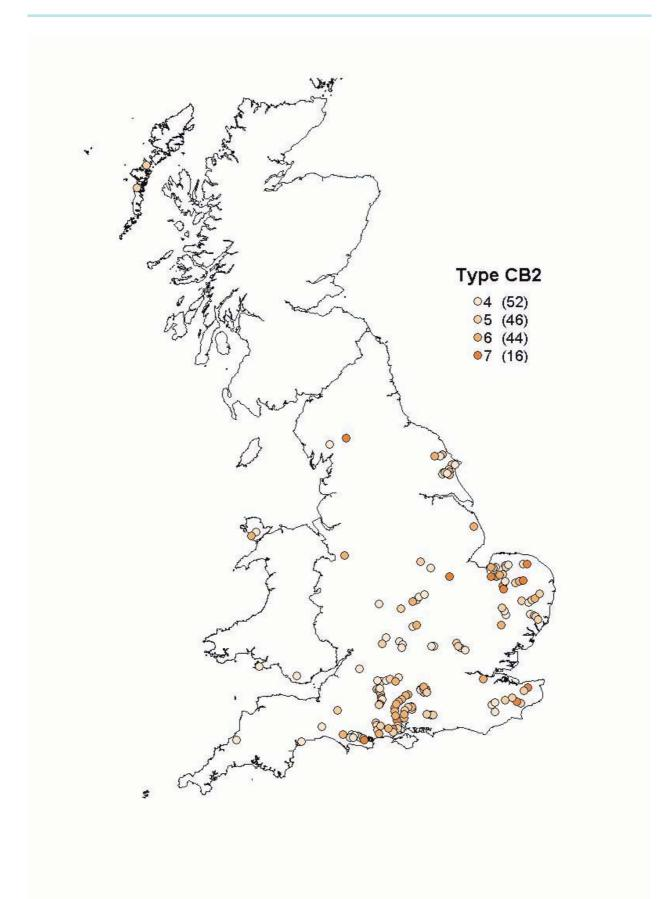
Due to its distribution in south-east England, CB2 is also particularly at risk from human impacts including river engineering, flow regulation, abstraction, and introduced species. This has led to chalk streams being the subject of a UK Biodiversity Action Plan (BAP).

Many examples of this type – even those of high conservation value – are unlikely to be entirely natural, since most small lowland streams tend to become heavily shaded by trees if not managed. The vegetation around chalk streams has developed through traditional management systems that have incidentally promoted high biodiversity, whilst engineering and abstraction have led to significant



Tristan Hatton-Ellis/CCW

CB2 communities are typically found in small, lowland rivers with stable flow and a substrate of sand, gravel or pebbles, such as the River Avon (above). These rivers often become shaded by trees if not managed.




	Frequently dominant (Cover >5%)	Frequently present	
Crowfoots	Ranunculus penicillatus ssp. pseudofluitans*\$	-	
Starworts	Callitriche obtusangula* Callitriche platycarpa* Callitriche stagnalis\$	-	
Pondweeds	-	Potamogeton crispus* Potamogeton natans* Zannichellia palustris	
Milfoils	-	-	
Bryophytes	-	Fontinalis antipyretica Leptodictyum (Amblystegium) riparium ^{\$} Rhynchostegium riparioides	
Other aquatics	Berula erecta* Oenanthe fluviatilis*	Hippuris vulgaris	
Marginal species	Rorippa nasturtium-aquaticum	Apium nodiflorum	
Guideline number of vegetation components	6. This variant does not usually contain <i>Myriophyllum</i> , hence only 6 of the 7 vegetation components are typically present. Sites with extensive <i>Myriophyllum spicatum</i> should be viewed as being potentially affected by eutrophication.		
Correspondence with EUNIS	C2.33/P-24.43(p) – Mesotrophic vegetation of slow-flowing rivers C2.27/P-24.43(p) – Mesotrophic vegetation of fast-flowing streams C2.1A/P-24.43(p) – Mesotrophic vegetation of spring brooks Euhydrophyte communities of Palaearctic streams moderately rich in nutrients, characterized in particular by Berula erecta (Sium erectum), Mentha aquatica f. submersa, Potamogeton perfoliatus, Potamogeton natans, Groenlandia densa, Ranunculus peltatus, Ranunculus penicillatus, Ranunculus trichophyllus, Ranunculus fluitans, Ranunculus aquatilis, Callitriche truncata, Callitriche stagnalis, Nymphaea alba, Myriophyllum spicatum. (Source: Devillers et al. 2001).		
	Although a very distinctive habitat, correspondence with the generic EUNIS habitat for mesotrophic vegetation is only moderate. This is undoubtedly because, while chalk streams are more or less mesotrophic, the physical and chemical conditions in them are unusual. This makes them of considerable conservation value.		
Likely European distribution	Similar communities are likely to occur on base-rich geology, such as the chalk in Denmark and Belgium. According to Haslam (1987) some of the montane communities in the more base-rich alpine areas (e.g. Franken & Schwäben in Germany; northern Italy), and the Jurassic limestone streams of France, Britain and Germany are also referable to this general type.		
Common invasive aliens	Mimulus spp., Elodea spp., Impatien	s capensis	
Likely associated riparian communities	Fen and lowland mire, wet woodla	and, lowland water meadows.	

reductions. Over-managed sections (especially where weed cutting is heavy) tend to result in a virtual monoculture of *Ranunculus* spp. This vegetation type coincides with Type III chalk, limestone and oolite rivers of Holmes *et al.* (1999a) and with the A17 *Ranunculus* penicillatus ssp. pseudofluitans community of Rodwell *et al.* (1995).

Type CB2 communities are often dominated by Ranunculus penicillatus ssp. pseudofluitans (right).



Nigel Holmes



David Withrington/English Nature

CB2 rivers such as the Itchen (left) are often recognized as important for conservation because of their habitats and macrophyte communities.

CB3: Large Ranunculus fluitans rivers

This vegetation type typically occurs on large rivers with a moderate-to-rapid current and somewhat variable flow regime. The underlying geology is usually sandstone or hard limestone, resulting in fairly base-rich, mesotrophic to eutrophic conditions. This type constitutes the classical 'non-chalk stream' *Ranunculus* river.

Ranunculus penicillatus ssp. pseudofluitans is often dominant, but perhaps the most characteristic species of this group is Ranunculus fluitans, which occurs with Myriophyllum spicatum, Potamogeton spp., Rhynchostegium riparioides, Cinclidotus fontinaloides and the ubiquitous Fontinalis antipyretica. Callitriche spp. are rare in this community.

Rivers supporting this community often have heavily wooded banks, which can preclude the occurrence of an extensive riparian flora in places. However, they are often more than 20 m wide, usually allowing aquatic plants to grow without too much shading.

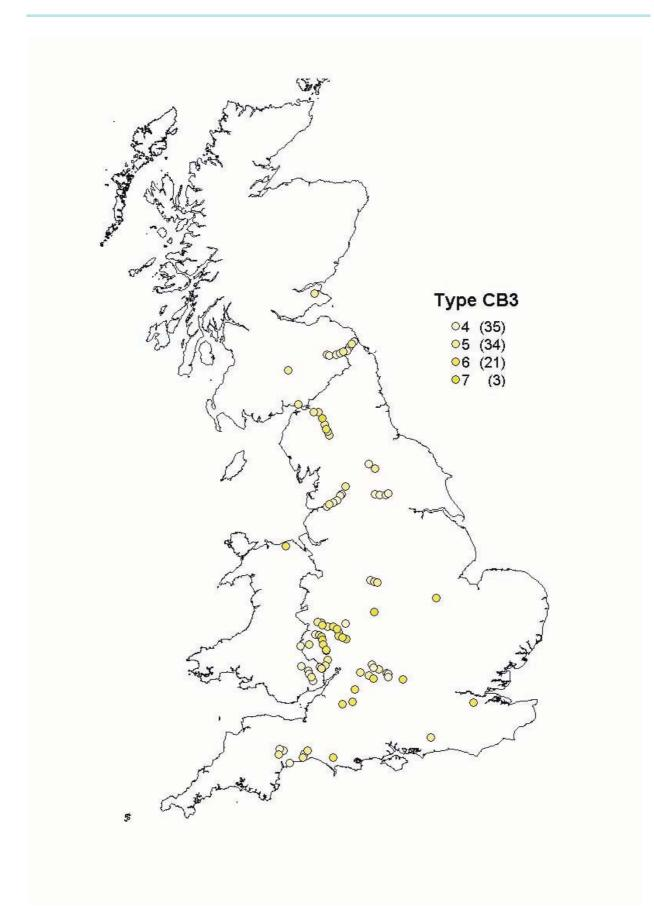
CB3 communities have a rather restricted distribution (in a band running south-west to north-east from east Wales and the Marches), but are often abundant in suitable catchments. The most important rivers supporting the community are the Wye, Teme, Ribble and Eden. The Tweed on the Scottish borders also contains a considerable quantity of this habitat. In many of these rivers several *Ranunculus* species are present, but frequently hybrids dominate.

The local nature of its distribution makes CB3 rather vulnerable to impacts at a catchment scale, especially those modifying the flow regime, such as reservoir construction. Diffuse pollution is also likely to be an issue, resulting in invasion by species such as *Potamogeton pectinatus* and *Elodea* spp.



Nigel Holmes

CB3 communities have a restricted distribution in wide rivers with wooded banks, such as the Wye (above).



	Frequently dominant (cover >5%)	Frequently present	
Crowfoots	Ranunculus fluitans* Ranunculus penicillatus ssp. pseudofluitans	_	
Starworts	-	-	
Pondweeds	Potamogeton pectinatus ^{\$} Potamogeton perfoliatus	Potamogeton crispus Zannichellia palustris	
Milfoils	Myriophyllum spicatum	_	
Bryophytes	Fontinalis antipyretica Rhynchostegium riparioides*	Leptodictyum (Amblystegium) fluviatile Leptodictyum (Amblystegium) riparium ^{\$} Cinclidotus fontinaloides Pellia endiviifolia	
Other aquatics	-	Butomus umbellatus	
Marginal species	-	Apium nodiflorum Rorippa nasturtium-aquaticum	
Guideline number of vegetation components	5–6. This community type is typically less diverse than others and 5 of the 7 vegetation components constitutes an acceptable threshold.		
Correspondence with EUNIS	C2.34/P-24.44(p) – Eutrophic vegetation of slow-flowing rivers. C2.28/P-24.44(p) – Eutrophic vegetation of fast-flowing streams. Euhydrophyte communities of Palaearctic streams rich in nutrients, characterized in particular by <i>Ranunculus fluitans</i> , <i>Ranunculus circinatus</i> , Zannichellia palustris f. fluviatilis, Potamogeton nodosus, Potamogeton lucens, Potamogeton pectinatus, Potamogeton crispus, Sparganium emersum, Sagittaria sagittifolia, Callitriche obtusangula, Nuphar lutea and the moss Fontinalis antipyretica. (Source: Devillers et al. 2001).		
	The correspondence with the 'typical' EUNIS habitat is rather poor. Rivers of this type in Britain are perhaps steeper than is usual in Europe, and often associated with wooded banks. <i>Sagittaria sagittifolia</i> and <i>Ranunculus circinatus</i> in particular are not associated with this habitat.		
Likely European distribution	Not clearly described by Haslam (1987) but likely to be fairly common in the middle reaches of larger rivers (grayling and barbel zone) over sandstones and hard limestones.		
Common invasive aliens	Elodea spp., Fallopia japonica, Heracleum mantegazzianum, Impatiens glandulifera, Mimulus spp.		
Likely associated riparian communities	Broadleaved woodland		

Note: *Ranunculus fluitans* has been introduced to several rivers in northeast Britain and one in Northern Ireland, where it has subsequently become dominant and is now considered to be a problem species. Such rivers were excluded from the cluster analysis used to achieve the classification.

These two factors may interact in a complex manner. This vegetation type coincides mainly with Type VI sandstone and hard limestone rivers of Scotland and northern England of Holmes *et al.* (1999a) and with the A18 *Ranunculus fluitans* community of Rodwell *et al.* (1995).

Type CB3 communities are dominated by river water-crowfoot (*Ranunculus fluitans*) (right).



Nigel Holmes



Tristan Hatton-Ellis/CCW

Potamogeton crispus is often found in CB3 rivers, such as this stretch of the River Axe (above).

CB4: Smaller meso-eutrophic rivers

This is the most widespread CB type in the UK, occurring in a variety of mesotrophic and eutrophic rivers and streams on various geologies from the southwest peninsula of England (River Tamar) to northern Scotland, with concentrations along the Welsh border and in southeast Scotland.

Most of the sites supporting this community are smaller, base-rich tributaries of large rivers. They are therefore particularly vulnerable to diffuse agricultural pollution or physical degradation resulting from land drainage, and it is likely that high-quality examples of this vegetation type were once more abundant.

The community tends to occur in small tributaries of large catchments, such as the rivers Eden, Wye and Tweed, where suitable substrate (typically gravels and pebbles) and flow conditions occur and shading is not too dense. Plant species diversity at individual reaches is often not especially great, but there is considerable variation within the type, with some unusual combinations of plants.

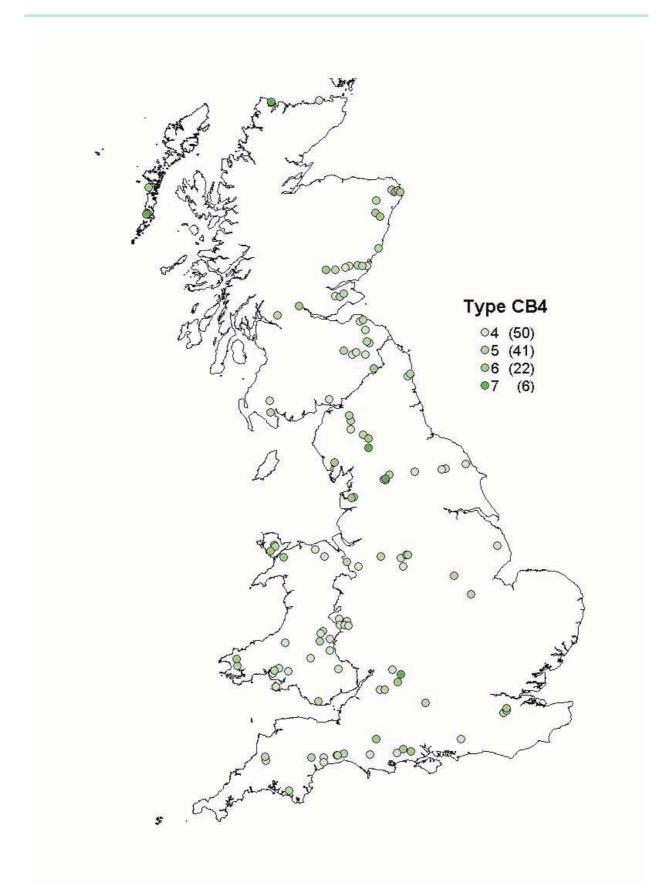
Species typically associated with eutrophic conditions are generally excluded by fast flow or shading, but excessive growth of *Leptodictyum* (*Amblystegium*) *riparium*, *Apium nodiflorum*, *Potamogeton crispus* or algae may indicate eutrophication.

This community type does not have a close tie with any of the communities of Holmes *et al.* (1999a), although some match up with Type V, sandstone and hard limestone rivers of England and Wales. It does not match well with any of the communities of Rodwell *et al.* (1995).



Rob Cathcart/English Nature

Type CB4 communities tend to occur in small, base-rich tributaries of large catchments, such as the River Eden (above), with suitable gravel and pebble substrate.



	Frequently dominant	Frequently present		
Crowfoots	Ranunculus penicillatus ssp. pseudofluitans	-		
Starworts		Callitriche hamulata*		
	-	Callitriche platycarpa*		
		Callitriche stagnalis		
Pondweeds	_	Potamogeton crispus		
		Potamogeton natans*		
Milfoils	-	Myriophyllum alterniflorum		
Bryophytes	Fontinalis antipyretica	Leptodictyum (Amblystegium) fluviatile		
	Rhynchostegium riparioides	Leptodictyum (Amblystegium) riparium\$		
		Pellia endiviifolia		
Other aquatics	-	-		
Marginal species	_	Apium nodiflorum		
	_	Rorippa nasturtium-aquaticum		
Guideline number	4 or more. This community type is very variable in its nature, and			
of vegetation	attention should be paid to the geomorphology and physical			
components	characteristics of the site as v			
Correspondence	Correspondence with the generic EUNIS habitat for mesotrophic			
with EUNIS	vegetation is rather poor. However, many of these sites are smaller			
	streams with relatively low species diversity. Their conservation value			
	may lie as much with their associated habitat such as mire, wet			
	woodland or meadows rather than aquatic plant diversity per se.			
	Additionally, such smaller streams may serve as important sources of			
		f impacted downstream sections.		
Likely European distribution	Widespread in lowland and semi-upland areas, in smaller streams not			
	impacted by intensive agriculture.			
Common invasive	Fallopia japonica			
aliens	Heracleum mantegazzianum			
	Impatiens glandulifera			
Likely associated	Lowland mire and fen			
riparian	Semi-improved grassland			
communities	Broadleaved woodland			

Indian balsam (*Impatiens glandulifera*) is a common invasive species of rivers supporting CB4 communities.



Rob Cathcart/English Nature



Niall Grieve

The western River Cleddau (above) a CB4 river, has an unusually large community of Sparganium emersum.

CB5: Atlantic bryophyte Callitriche hamulata/Ranunculus penicillatus ssp. penicillatus rivers

This vegetation type tends to occur on base-poor, mesotrophic rivers with upland influences, usually over hard geology, resulting in flashy flow regimes. Substrate typically consists of gravels, pebbles and cobbles with scattered boulders.

Plant species diversity at individual reaches may be considerable as a result of the large number of bryophytes present. The growth of instream vegetation is frequently limited by shading, bed instability or current speed, but *Callitriche hamulata* will thrive in the faster flowing conditions, with *C. stagnalis* in backwaters and margins.

Ranunculus penicillatus ssp. penicillatus is restricted to southern and western Britain, where it is characteristic of CB5. Where the species occurs, it is normally very abundant and common. Growth form is very similar to *R. peltatus*, however, especially in small rivers, so definitive identification is difficult. Marginal plants are scarce in this habitat type, as sites that are not shaded are often grazed. However, *Rorippa nasturtium-aquaticum* may occur in the more base-rich, slow-flowing rivers.

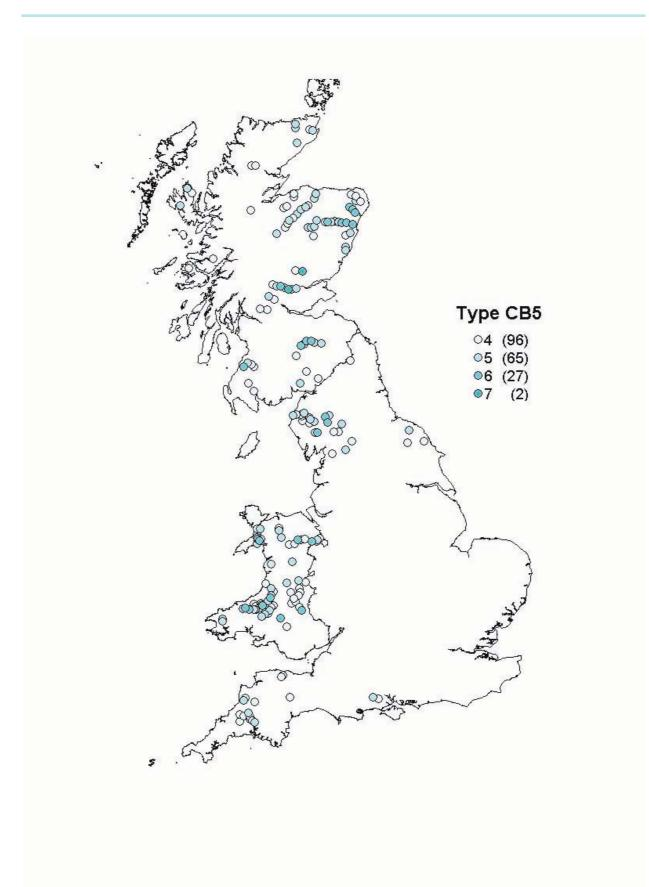
This is a widespread CB type, occurring at a range of sites from the southwest peninsula of England (e.g. rivers Tamar and Torridge) to northern Scotland. However, the habitat is strongly linked to western Britain, and there are concentrations in Wales, the Lake District and eastern Scotland. Key sites include the Afon Teifi, Welsh Dee, Cumbrian Derwent, the Don and the Tweed.

Base-poor sites may be vulnerable to acidification, in which case an increase in *Juncus bulbosus* and *Scapania* spp. and loss of *Ranunculus* spp. and *Cinclidotus* (if present). The value of this habitat type in Scotland may have been undermined by the introduction of *Ranunculus* spp. from southern England. Based on its habitat preferences in Britain, this habitat type may well also occur in northwest France, especially Brittany.



Tristan Hatton-Ellis/CCW

Type CB5 communities are wide-ranging, but are particularly prevalent in base-rich, mesotrophic rivers in the western UK, such as the Dee in Wales (above).



	Frequently dominant	Frequently present		
Crowfoots	-	Ranunculus penicillatus ssp. penicillatus*		
Starworts	Callitriche hamulata* Callitriche stagnalis	-		
Pondweeds	-	Potamogeton crispus		
Milfoils	-	Myriophyllum alterniflorum*		
Bryophytes	Fontinalis antipyretica	Leptodictyum (Amblystegium) fluviatile		
	Fontinalis squamosa*	Leptodictyum (Amblystegium) riparium\$		
	Hygrohypnum luridum /	Brachythecium plumosum		
	ochraceum	Chiloscyphus polyanthos		
		Cinclidotus fontinaloides		
		Jungermannia spp.		
		Pellia epiphylla Pollia andiviifalia		
		Pellia endiviifolia Racomitrium aciculare		
		Rhynchostegium riparioides		
		Scapania spp.		
		Schistidium alpicola		
		Thamnobryum alopercurus		
Other aquatics	+	Juncus bulbosus ^{\$}		
Marginal plants		Rorippa nasturtium-aquaticum		
Guideline number of		e a wide range of bryophytes but the		
vegetation components		ds to be rather patchy. Good-quality sites		
		diversity (10 or more species) and four or		
		onents, including healthy beds of Ranunculus		
	penicillatus ssp. penicillatus and C			
Correspondence with		c vegetation of slow-flowing rivers.		
EUNIS		c vegetation of fast-flowing streams.		
	C2.1A/P-24.43(p) – Mesotrophic vegetation of spring brooks.			
	Euhydrophyte communities of Palaearctic streams moderately rich in			
	nutrients, characterized in parti	cular by Berula erecta (Sium erectum), Mentha		
	aquatica f. submersa, Potamogeton perfoliatus, Potamogeton natans, Groenlandia densa, Ranunculus peltatus, Ranunculus penicillatus, Ranunculus trichophyllus,			
	Ranunculus fluitans, Ranunculus aquatilis, Callitriche truncata, Callitriche stagnalis,			
	Nymphaea alba, Myriophyllum sp	icatum.		
	C2.18/P-24.41(p) - Acid oligotro	ophic vegetation of spring brooks		
	C2.25/P-24.41 (p) - Acid oligotro	ophic vegetation of fast-flowing streams		
		Palaearctic streams poor in nutrients and in		
		yllum alterniflorum, Potamogeton polygonifolius,		
		flora, Juncus bulbosus, Scirpus fluitans or		
		In Iceland, Montia fontana, Potamogeton		
		(Ranunculus confervoides, Ranunculus aquatilis		
		retica characterize the community in clear,		
	slowly flowing waters. (Source:			
		JNIS is particularly poor here, most likely		
		cal distribution of this type and its distinctive		
		on is distinctly mesotrophic but also base-		
		in the absence of most of the species		
	characteristic of the mesotrophic type listed above. However, Ranun			
		riche hamulata and Fontinalis spp. may		
		s and Potamogeton polygonifolius are generally		
	absent.	the hebitat nequines Atlantic and distance		
Likely European distribution		ted. This habitat requires Atlantic conditions		
uistribution		occur in Brittany, Ireland and Northern Iberia.		
Common invasive aliens	More species-poor variants may	•		
Likely associated riparian	Fallopia japonica, Impatiens gland Broadleaved woodland, semi-im	-		
communities	l Jauleaved woodialid, seini-im	טואונגא עסאט ואו		
communities	1			



Callitriche hamulata is characteristic of CB5 communities, as in the upper River Gwyrfai, Wales (above).



Tristan Hatton-Ellis/CCW

The River Wye at Newbridge is a key site for CB5 communities, which are found mainly in western Britain.

CB6a: Slow-flowing base-poor rivers

This is an uncommon vegetation type because of the rarity of its relatively specific habitat requirements. CB6a tends to occur in relatively isolated reaches on base-poor rivers with a low gradient. This allows species more typical of standing waters, such as *Nuphar lutea*, *Littorella uniflora* and *Menyanthes trifoliata*, to occur. Such sites often occur in raised bogs, such as Cors Caron in Wales, and this combination of lack of shade and peaty substrate means that aquatic bryophytes other than *Sphagnum* spp. are uncommon. Associated species include *Equisetum fluviatile*.

CB6a corresponds broadly to the lake type 'H3130 Oligotrophic to mesotrophic standing waters with vegetation of the *Littorelletea uniflorae* and/or of the *Isoëto-Nanojuncetea*', and it is likely that many sites are former lakes or immediately downstream of lake outflows. The Bladnoch in Scotland is a particularly important example. Some of the more base-poor sites may be vulnerable to acidification.



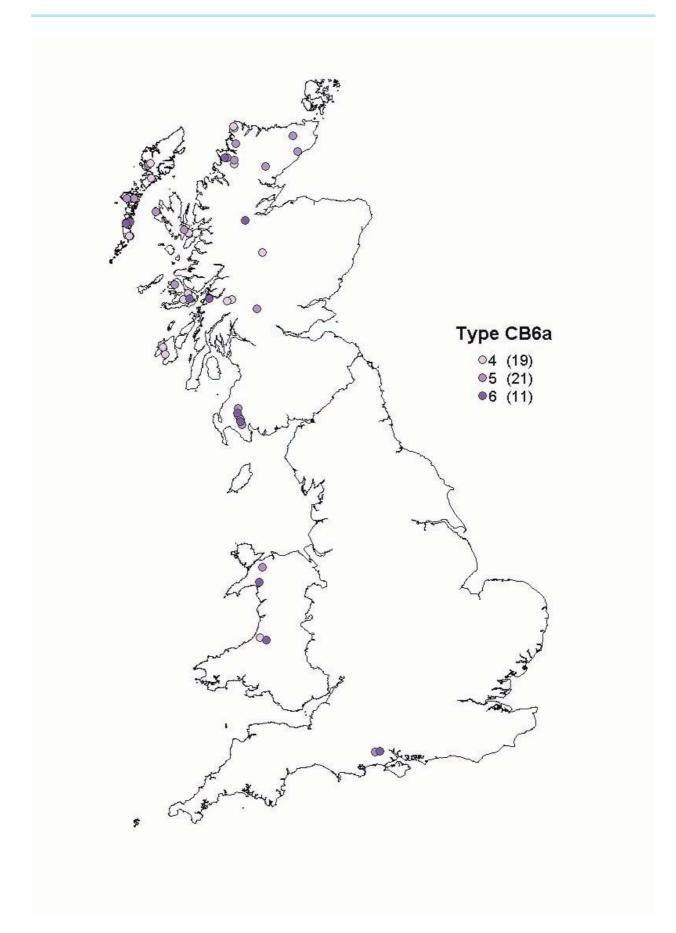
Sphagnum pulchrum (right) is characteristic of raised bogs such as Cors Caron (below), fed by rivers supporting CB6a communities.

Alan Hale



Tristan Hatton-Ellis/CCW

Type CB6a communities are rare because their preferred habitat is scarce. Raised bogs, such as Cors Caron in Wales (above), support standing-water species such as yellow water-lily (*Nuphar lutea*).




	Frequently dominant	Frequently present	
Crowfoots	-	-	
Starworts	-	Callitriche hamulata Callitriche stagnalis	
Pondweeds	Potamogeton polygonifolius	Potamogeton natans*	
Milfoils	Myriophyllum alterniflorum	-	
Bryophytes	-	Blindia acuta Fontinalis antipyretica Sphagnum spp.	
Other aquatics	Littorella uniflora* Juncus bulbosus	Nuphar lutea*	
Marginal plants	-	Menyanthes trifoliata*	
Guideline number of vegetation components Correspondence	4 or more. These sites may have a wide range of bryophytes but occurrence of higher plants tends to be rather patchy.		
with EUNIS	 C2.25/P-24.41(p) – Acid oligotrophic vegetation of fast-flowing streams. Euhydrophyte communities of Palaearctic streams poor in nutrients and in lime, with, in particular, Myriophyllum alterniflorum, Potamogeton polygonifolius, Callitriche hamulata, Littorella uniflora, Juncus bulbosus, Eleogiton (Scirpus) fluitans or acidophilous mosses and algae. In Iceland, Montia fontana, Potamogeton filiformis, Ranunculus trichophyllus (Ranunculus confervoides, Ranunculus aquatilis var diffusus) and Fontinalis antipyretica characterize the community in clear, slowly flowing waters. (Source: Devillers et al. 2001). This vegetation type generally concurs well with the EUNIS classification, though it generally occurs in rather slow-flowing water and not in spring brooks or fast-flowing streams. 		
Likely European distribution Common invasive	Probably widespread but local over acidic substrates, usually in association with glacial landforms, especially lakes. Possibly also over oligotrophic, acidic sands. None		
aliens			
Likely associated riparian communities	Bog and fen Wet heath Semi-upland scrub Wet woodland		
	Acid grassland		

The acidic standing waters of **CB6**a habitat are ideal for species such as Litorella uniflora, Potamogeton polygonifolius and Oenanthe crocata (right).



Tristan Hatton-Ellis/CCW




Tristan Hatton-Ellis/CCW

The River Gwyrfai in North Wales is an example of a river that supports CB6a communitites.

CB6b: Fast-flowing, bryophyte-dominated rivers

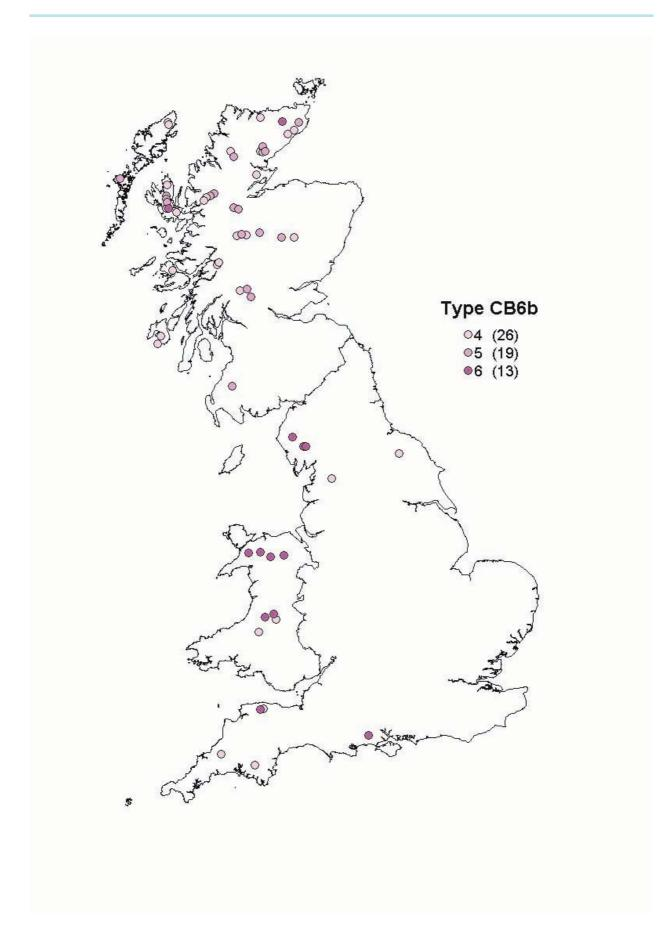
Widespread in the base-poor, hard rock areas of England, Scotland and Wales, but rarely extensive. This habitat type is mainly restricted by physical conditions to upland sections of river that are fast flowing but stable-bedded, permitting the establishment of an association of many bryophytes with more than one of the following taxa: Myriophyllum alterniflorum, Fontinalis antipyretica, Juncus bulbosus, Potamogeton polygonifolius or Callitriche hamulata.

The extent of this habitat may have been reduced by reservoir construction, overgrazing of upland areas and acidification. However, the high energy of most of the rivers in which it occurs mean it is less vulnerable to the impacts that affect other CB types, such as siltation and eutrophication.



Tristan Hatton-Ellis/CCW


CB6b rivers are often dominated by mosses, such as the River Artro in Wales (above). This community is restricted to upland, high-energy waters, and is less vulnerable to eutrophication than other CB types.



Coloured circles represent number of vegetation components – the highest numbers (the darkest circles) have the most diverse sites. Numbers in parentheses represent the number of sites in each category.

	Frequently dominant	Frequently present
Crowfoots	-	-
Starworts	_	Callitriche hamulata*
		Callitriche stagnalis
Pondweeds	-	Potamogeton polygonifolius*
Milfoils	Myriophyllum alterniflorum*	-
Bryophytes	Fontinalis antipyretica Scapania undulata	Blindia acuta Brachythecium plumosum Chiloscyphus polyanthos Dichodontium pellucidum Fontinalis squamosa Hygrohypnum luridum/ochraceum Hyocomium armoricum
		Jungermannia spp. Marsupella spp. Nardia spp. Pellia epiphylla Racomitrium aciculare Rhynchostegium riparioides Schistidium alpicola Sphagnum spp.
Other aquatics	Juncus bulbosus*	-
Marginal plants	-	-
Guideline number of vegetation components: Correspondence with EUNIS	 At least four should be present. This vegetation type is naturally species-poor, although as with other CB communities on hard substrates a reasonable diversity of bryophytes may occur. C2.18/P-24.41(p) – Acid oligotrophic vegetation of spring brooks. C2.25/P-24.41(p) – Acid oligotrophic vegetation of fast-flowing streams. Euhydrophyte communities of Palaearctic streams poor in nutrients and in lime, with, in particular, <i>Myriophyllum alterniflorum, Potamogeton polygonifolius, Callitriche hamulata, Littorella uniflora, Juncus bulbosus, Scirpus fluitans</i> or acidophilous mosses and algae. In Iceland, <i>Montia fontana, Potamogeton filiformis, Ranunculus trichophyllus (Ranunculus confervoides, Ranunculus aquatilis var diffusus) and Fontinalis antipyretica characterise the community in clear, slowly flowing waters.</i> (Source: Devillers et al. 2001) This vegetation type generally concurs well with the EUNIS classification, though faster flows generally prevent the establishment 	
Likely European distribution		or less acidic, submontane areas.
Common invasive aliens	Fallopia japonica Impatiens glandulifera Rhododendron ponticum	
Likely associated riparian communities	Broadleaved woodland Wet heath Valley mire Acid grassland	

Potamogeton polygonifolius (right) is characteristic of CB6b vegetation communities.



Tristan Hatton-Ellis/CCW



Tristan Hatton-Ellis/CCW

This stretch of the River Lledr in Wales supports CB6b vegetation communities in summer, but is regularly exposed to floods in the winter. The above photo was taken in November.

Overview of CB communities in Britain.

From the descriptions above, it is apparent that *Ranunculion fluitantis* and *Callitricho-Batrachion* communities occur in a very wide range of river types, including all river types previously described by Holmes *et al.* (1999a) in the UK. However, *Callitricho-Batrachion* vegetation differs greatly in its prevalence among these river types. Furthermore, a range of groupings can be identified along an ecological scale, relating primarily to differences in substrate, gradient, base status and trophic status.

The intention of this classification is to assist in management, rather than to provide a detailed phytosociological description of every possible variation. Since different river types are prone to, and respond differently to, different threats, it is important to subdivide the community. Although this can to some extent be carried out arbitrarily using physical variables, this approach includes the biological response to these.

Although an attempt was made to remove the most impacted sites, it is nevertheless likely that human impacts have played a significant part in shaping the classification. There are very few river systems in Britain that are not subject to significant human impact, and most of these are in northern and western Britain, in rivers that are often less important for *Ranunculion fluitantis* and *Callitricho-Batrachion* vegetation.

Declines in the diversity and quality of aquatic habitats over the last century are well documented (e.g. Wiegleb *et al.* 1991; Harper 1992; Preston & Croft 1997; Demars & Harper 2003). Nevertheless, there are still a number of important rivers for aquatic macrophytes, even in intensively farmed areas such as southeast England. Furthermore, the inclusion of some data surveyed in the late 1970s and early 1980s allows the analysis of past as well as present communities.

Key factors affecting CB communities

The basic requirements of all plants can be summarised as space, light, substrate, minerals, nutrients and water. The key factors affecting aquatic macrophytes (geology, water chemistry and land use; climate and flow regime; geomorphology; and anthropogenic factors such as disturbance, shading and management) are highly interlinked, acting in combination and over varying time scales. It is therefore often difficult to obtain a clear understanding of the relative importance of each. The effects of geology and flow are of primary importance, and this generally determines which plants can occupy specific locations in the channel (Butcher 1933, Haslam 1978). Flow velocity is thought to be the single most important control on the condition of *Ranunculus* (Environment Agency 2001a).

General attributes of healthy river habitat

Although there are significant differences among the different communities, there are nonetheless various factors common to all river reaches supporting healthy aquatic plant communities. These can be best considered as habitat structure, comprising the physical environment of the river, and the biological species, comprising the plant community and associated species.

Bankside habitat should normally consist of stable banks with a dense growth of riparian vegetation, consisting of any naturally occurring plant community. This will usually be a wetland, wet grassland, mire, tall herb or wet woodland community, though heath and scrub may also sometimes occur. However, semi-natural habitats such as these will have often been replaced by improved grassland or arable fields. Under these conditions, it is important to have a riparian habitat capable of reducing sediment and nutrient inputs. Further discussion of these issues can be seen below.

Management of shade is critical to determining the structure of aquatic plant communities. Appropriate levels of shading vary greatly both within and among CB communities (see the community descriptions and the discussion below). On larger rivers 20 m or more wide, the management of shade is relatively unimportant because even large trees will not be able to exclude the growth of aquatic macrophytes. Marginal communities, however, may be significantly affected. Along smaller streams, especially those <5m in width, a 'tunnel vegetation' may develop, usually excluding CB communities. In some instances,

tree coppicing may be considered desirable to encourage luxuriant CB vegetation in headwaters. However, such activities should generally be avoided. In these smaller streams CB communities are not necessarily the natural vegetation, and it is usually more appropriate to conserve these reaches with the needs of other conservation features such as otters, fish, bryophytes and invertebrates in mind. Additionally, removal of tree cover in upstream areas may significantly harm aquatic communities downstream by increasing silt and nutrient inputs.

There is a limited amount of scientific literature relevant to determining the ecological requirements of macrophyte assemblages in both the UK and Europe. Most R&D has focused on the needs of individual species (e.g. Westlake 1982; Westlake & Dawson 1986, 1988; Casey & Downing 1976; Dawson 1976, 1978, 1979, 1980, 1981, 1989; Haslam 1978; Ham et al. 1982a). Recent research on *Ranunculus* species in southern chalk streams (Environment Agency 2001a) has revealed how little is known about the requirements of a single genus of plants. There remain many gaps in understanding of the reproductive biology of individual species, the identification and distribution of subspecies, and the ecological tolerances of plant assemblages.

Geology

At the catchment scale, geology has a fundamental influence on river type and ecology, affecting topography, patterns of drainage and flow, substrate type, water chemistry, and land use (Haslam 1987). Soil type, which is related to geology, has been suggested as the most important factor in predicting the



Nigel Holmes

Geology has a major influence on river habitats, from water and soil pH to topography and flow, and, consequently, ecology. The River Eden (above) runs over limestone and has CB3, 4 and 5 communities.

character of plant communities in rivers (Holmes *et al.* 1998). Geology is the primary control on bed slope (and hence stream power), determines the initial pH of water draining the catchment, and thus has a major influence on plant composition.

Riis et al. (2000), working on Danish streams, recognised several communities in relation to alkalinity that bear a broad resemblance to UK communities, in spite of the narrower environmental range of streams in Denmark. Stream size was also noted as a major factor. Rivers in the UK cover a more diverse range of conditions from highland (torrential) oligotrophic habitats through to lowland (more stable) eutrophic habitats. The classification produced by Holmes *et al.* (1999a) highlights geology, altitude and gradient as important features separating the four main river groups.

Rivers that flow over mixed or changing geology will generally have more diverse plant communities than those flowing over more uniform conditions. Rivers are particularly dynamic habitats: channel morphology adapts to the supply of water and sediment from upstream, while disturbances such as floods and erosion alter the character of the habitats present and reset the process of succession, resulting in a mosaic of habitats and communities. Plants will colonise areas with suitable conditions and may then modify the local environment by their presence. This is particularly true of *Ranunculus* species in low-energy chalk streams, which have less physical diversity than other river types due to the more stable flow regime.

A recent study (Environment Agency 2001a) lists the following combination of factors (measurable variables) and drivers (natural and artificial influences on factors) thought to be the most important controls governing the extent and condition of *Ranunculus* in chalk rivers:

- Factors: flow (volume, velocity and depth); substrate and siltation; water quality (and suspended solids); light and temperature; physical channel characteristics; competition and colonisation; grazing.
- Drivers: natural climate cycles; abstraction and catchment water use; point-source enrichment and diffuse pollution; channel and vegetation management; shading by algae; river rehabilitation schemes.

Velocity and flow regime were highlighted as prime factors governing the extent and condition of




Tristan Hatton-Ellis/CCW

Rivers with an unstable substrate, such as this stretch of the Twyi at Llanwrda, are unsuitable for CB vegetation communities.

Ranunculus, with climate the strongest influencing driver. The research also highlighted that seasonal fluctuations are more important than absolute values. Other key drivers that change flow velocity include abstraction, channel and vegetation management, and physical dimensions of the channel.

Flow regime

Stream power directly affects river geomorphology and physical habitat. High-flow events are particularly important in determining the composition of physical features in the channel, leading to erosion, transportation of sediments and bedload (RSPB et al. 1994). The dynamic nature of rivers means that they are constantly adjusting to changes in flow regime and sediment load, and this leads to changes in fluvial processes and associated habitats. Due to regular disturbance, river macrophytes rarely reach a climax condition but frequently occur as transient communities, and are strongly influenced by prevailing weather conditions.



Tristan Hatton-Ellis/CCW

Individual species are adapted to specific flow types in several ways – for example, anchoring strength, resistance

Macrophytes such as broadleaved pondweed (Potamogeton natans) can cope with a wide range of flow conditions.

to battering, tangling, and abrasion (Haslam 1978; Willby et al. 2000, 2001). Some species, such as *Potamogeton natans* and *Ranunculus aquatilis*, can cope with a wide range of flow conditions. The presence of macrophytes in a channel will also create different flow conditions and sediment relationships – for example, still zones within beds, secondary upwelling and accelerated flow around plants (Padmore 1998, Harper et al. 1999). Dawson & Charlton (1988) have produced a bibliography of work relating to the hydraulic resistance of individual macrophyte species.

Water quantity and the timing of changes in supply have a primary influence on aquatic plant communities (Haslam 1978). The growth pattern of *Ranunculus penicillatus* subsp. *pseudofluitans* has been demonstrated to coincide with maximum flow in chalk streams (Dawson 1976). Holmes (1996) has described how winterbourne communities react to changes in duration of flow. The season and extent of inundation is critical to the development and stability of plant communities in these systems, which exhibit considerable temporal and spatial variation in relation to water supply.

Haslam (1987) observed that hill stream communities had increased cover of *Elodea canadensis* and *Ranunculus* in years of low rainfall, due to reduced erosion of the substrate and less physical battering of plants. However, *Ranunculus fluitans*, which requires swift water for good growth, declined notably due to low rainfall during the mid-1970s. Conversely, excessive spates in upland and hill streams will lead to the loss of channel macrophytes due to washout. If the UK is to experience more extreme climate events, including more frequent severe flood events, macrophyte communities are likely to change in many rivers that are prone to spates, or are affected by river regulation, land-use change and increasing run-off.

A number of species share a wide tolerance to abiotic gradients. Some taxa are clearly associated with

specific microhabitats, for example, mosses are frequently the only plants found in fast currents (0.6 m s^{-1}) over rock substrate (French & Chambers 1996). A natural (relatively unmodified) flow regime is required for both plant communities and channel geomorphology to be in favourable condition, exhibiting typical dynamics for the river type. Increased flow and turbulence improves the exchange of gases and nutrients, reduces the growth of epiphytes and increases photosynthesis. Water quantity has a major influence on water quality through effluent dilution, oxygenation levels and sediment removal capacity. The effects seem to be greatest at times of low flow, when problems due to excess sediment or nutrients will be exacerbated.

Alterations to flow regime can change the composition of substrate in response to different hydraulic forces and energy. A clean substrate is an important part of the river habitat associated with CB communities. This is supported by observations on the occurrence of *Ranunculus penicillatus* in rivers in Northern Ireland (ATEC 2001), with swift to moderate currents over gravel-pebble substrate.

Water quality and trophic status

Water quality (particularly phosphorus and nitrates) strongly influences the species composition, extent and condition of riverine plant communities. The key parameters include alkalinity, pH, nitrate, phosphate, potassium and suspended solids. Eutrophication is regarded as the major water quality issue currently affecting plant communities in British rivers (Environment Agency 2000).

Trophic status and eutrophication

Eutrophication is often defined as 'the biological effects of an increase in concentration of plant nutrients' (Harper 1992). Habitats with low primary production are usually described as oligotrophic, and those with high primary production as eutrophic. In most habitats, trophic status is predicted by nutrient concentration, because there are few limiting factors. However, in rivers, trophic status is not a simple function of nutrient status, because plant growth is also strongly affected by various other factors, most notably flow, shading and base status (Schneider & Melzer 2003). This does not mean that nutrient concentration has no effect on plant community – quite the reverse – but it does make setting targets difficult. Furthermore, the measurement of trophic status in rivers is more difficult than in standing waters, because environmental conditions are much more variable.



Triston Hatton-Ellis/CCW

Channel modification, such as as canalisation, reduces river heterogeneity and habitat diversity, resulting in a lack of biodiversity. Part of the River Teifi, Wales (above), was canalised in the 1940s, but work is underway to reintroduce bends and improve the habitat.

Table 4. Suggested soluble reactive phosphorus values for different river types in Britain (adapted from Mainstone, Parr & Day 2000; Environment Agency 2000).

		(mg l-1)
Upland watercourses	CB6a, CB6b	0.002
Winterbournes	CB2, CB4	0.04
Mid-altitude watercourses on hard substrates.	CB5, CB4	0.06
Lowland small and medium watercourses on chalk and sandstone	CB2, CB4	0.06
Lowland large rivers on chalk and sandstone	CB3	0.1
Lowland alluvial and clay rivers	CBI	0.2

In lakes, aquatic plants are sensitive to eutrophication because they are shaded by planktonic algae. These conditions are unlikely in all but the slowest flowing rivers (CBI), but a far greater cause for concern is overgrowth by epipelic filamentous algae that compete directly with vascular plants for light and nutrients. Increased loading of organic matter and sediment is also frequently associated with eutrophication problems.

The Mean Trophic Rank (MTR) methodology has been developed to monitor watercourses in respect of the Urban Waste Water Treatment Directive (UWWTD), and provides Species Trophic Rank (STR) scores for the main macrophyte species (Holmes *et al.* 1999b). In mesotrophic waters an increase in nutrients usually leads to faster plant growth and increased biomass. In Europe, where *Ranunculus fluitans* has a wider range than in the UK, the species is considered relatively tolerant of eutrophication (Eichenberger & Weilenmann 1982). This view is probably correct as long as adequate flow is maintained. However, *R. fluitans* is likely to be much more sensitive to low flows under eutrophic conditions. Spink *et al.* (1997) provide evidence for a water chemistry and sediment nutrient relationship to explain the distribution of *Ranunculus* species in British rivers – the key variables being water pH; sediment calcium, nitrogen and potassium concentrations; management and land use.

In England and Wales, water quality is linked to habitat quality and river type through the use of River Ecosystem (RE) classes. These are measures that relate to water quality parameters in the context of river type and associated ecosystem use and function. For chalk rivers a special ecosystem target for phosphate has been set (Mainstone *et al.* 2000), and for soluble reactive phosphorus (SRP) the following criteria have been proposed (Table 4).

Channels with a naturally functioning floodplain are better able to maintain habitat and water quality. The riparian strip and marginal vegetation can provide an effective buffer, intercepting sediments and nutrients. Channel macrophytes also help maintain overall water quality, and act as in-stream filters and purifiers. They trap sediment, increase channel habitat diversity, act as a substrate for a diverse microbiological community and directly take up nutrients and other pollutants, whilst marginal plants reduce erosion and help provide bank stability (Haslam 1978, RSPB et al. 1994).

Physical habitat

Rivers are linear features with overall transport (of water, sediment and biota) from source to mouth, and thus represent continua. The conditions at any particular location will not only depend upon its immediate structure and management, but also on processes upstream and across the catchment. For example, changing land use and increasing land drainage will alter the natural flow regime downstream, with more severe and extreme flow conditions (spates), leading to increased erosion, sediment transport and wash out of macrophytes. Thus the quality of headwaters can alter the condition of the whole watercourse (Vannote *et al.*1980).

The linear nature of watercourses has been identified as having specific relevance as a wildlife corridor, including links with floodplain habitats. Article 10 of the Habitats Directive specifies that rivers and hedgerows should be recognised for their value in the wider landscape, particularly in relation to the migration, dispersal and genetic exchange of species. Bankside structure and condition are therefore important components of watercourses.

Habitat quality

There are very few remaining examples of rivers with entirely natural habitat in the UK (Raven et al. 1998). Channel modification reduces heterogeneity and habitat diversity with a subsequent impoverishment of the biota (Harper et al. 1999). Using the River Habitat Survey (RHS) database, reference conditions (unmodified sites) can be used to evaluate the key physical characteristics and representativeness of a site in relation to river type. An objective assessment can then be made of the impacts of past modifications and current management. Harper et al. (1999) compared functional habitat distribution in natural and modified rivers, and quantified habitat expectancy (predicted and observed), depth-flow relationships, and natural channel width. The two main impact types were over-deepening (impoundment) and over-widening. This type of approach has useful applications in directing remedial measures to improve river habitat by identifying which functional habitats are missing.

Willby et *al.* (2001) found that there was no consistent match between aquatic plant groups and habitat utilisation, and cite high intergroup overlap and phenotypic plasticity as obstacles to using attribute groups for habitat assessment. A more direct approach would be to use physical (structural) attributes and relate these to river type.

Habitat attributes (RHS database)

CB plant communities are widespread in rivers with swift-moderate flows over predominantly stable sand, gravel and cobble substrate, with silt restricted to macrophyte beds and the margins. Two subtypes (CBI and CB6a) occur over finer substrates in more or less clear, slow-flowing water. Watercourses characterised by *Callitricho-Batrachion* communities are likely to contain a diverse range of physical structure and habitats such as riffle-pool sequences, marginal deadwater, exposed riverine sediments, and side channels. Sections with bedrock or unstable gravel substrate are likely to be devoid of submerged plants. A dense tree canopy reduces light and plant biomass – such sites are likely to be bryophyte dominated.

Characterising watercourses with CB communities can be further developed using examples from the RHS database. This has been done for the habitat requirements of *Ranunculus p. penicillatus* in Northern



Nigel Holmes

Ranunculus p. penicillatus is associated with several different flows, from glides and pools to runs and riffles, though not with extremely fast-flowing water, such as in rapids, or in ponded areas.

Ireland, and confirmed with supplementary fieldwork (ATEC 2001). The type of flow was demonstrated to be a significant factor: *Ranunculus p. penicillatus* was positively associated with runs, riffles, glides and pools, and negatively associated with rapids and ponded reaches. In addition, a strong correlation was observed with gravel-pebble substrate, and a negative correlation with bedrock substrate and shading.

RHS has also been used to investigate the relationship between macrophyte diversity and environmental variables using 51 reference sites in the Ribble catchment (Environment Agency 1999). Macrophyte diversity was correlated with high-energy flow conditions, increasing water width, and coarse bed and bank substrates. Modifications to the river (both physical structure and water quality) had a major effect in reducing macrophyte diversity – with water quality having a greater impact than river modification at the catchment scale.

Assuming both water quality and flow regime are satisfactory, geomorphological and physical features (including plant morphological groups) will indicate the quality and diversity of habitats in a watercourse. Habitat quality can be assessed on the basis of rare features, or a rare combination of features for sites of a particular river type. Using the RHS database it is possible to compare site habitat quality and modification with any other similar river type in the UK (Raven *et al.* 2000).

The value of the riparian zone should not be underestimated, particularly in relation to biodiversity, bank stability, protection from pollutants, and supply of coarse woody debris.

Ecological impacts

A simplified overview of the range of impacts affecting UK rivers and the typical vegetation community responses is provided in Table 5. These are of necessity generic and illustrate examples only: a far greater range of impacts and responses is possible.

Impacts may often occur in combination, so a change in plant community may reflect a number of causes. Although macrophytes are useful as indicators of physical and chemical conditions, they are not absolute indicators, as modified rivers can still support a representative channel community. In general, unmodified channels will have greater habitat diversity, and the diversity of channel macrophytes will reflect this (Bornette *et al.* 1998, 2001; Godreau *et al.* 1999).

Modified flow regime

Alterations to the drainage pattern and properties of catchments and subsequent changes in land use (intensive agriculture and forestry, urbanisation, reservoirs, etc.) have increased the flashiness of rivers by altering the shape of the natural hydrograph and reducing water retention time (Haslam 1997). This increases suspended solid loads and the levels of scouring, particularly if a watercourse is structurally modified. Headwaters and small streams are particularly vulnerable to changes in flow regime.

The present extent of wetland loss and catchment modification indicates



Nigel Holmes

The headwaters of chalk rivers, known as winterbournes, are particularly susceptible to drying up during periods of low flow.

		Comm	Communities most often affected	most of	ten affe	cted			
Impact	Response	CBI	CB2	CB3	CB4	CB5	CB6 a	СB6 b	Notes
Low flow	Increased silt deposition (Generally temporary in higher energy types)	>	>	>	>	>	>	>	Includes natural climatic variation, and impacts due to abstraction and regulation.
	Increase in emergent plants across channel.	>	>		>		>		In some cases, 'low flow' may refer to the relative rarity of flushing flows sufficient to
	Decrease in aquatic plant cover				>	>		>	remove sediment
	Margins invaded by terrestrial species			>	~	1		>	
	Phytoplankton blooms	~							
	Increase in filamentous algae	~	~	>	~	1	~	>	
Increased nutrients (accentuated during	Decrease in MTR	~	>	>	>	>	>	>	MTR may not detect changes in all cases due to low species diversity, lack of
low flow)	Loss of nutrient-sensitive species	>	>		>	>	>		sensitive species or flow constraints
	Increase in P. pectinatus	~	>	>					ה האבוונוו ל וואמזיסו הו המנו האוור אלהרכז
	Increase in filamentous and epiphytic algae	`	>	>	>	>	>	>	In mesotrophic rivers Ranunculus may initially increase in biomass.
Pollution: Herbicides	Loss of macrophytes, especially sensitive species	~	>	>	>	1	>	>	Variable depending upon type of pollutant – extreme conditions will lead to total
Pollution: Acidification	Loss of species characteristic of base-rich, lowland, eutrophic					∕	~	>	loss of macrophytes.
Pollution: Metal Pollution	conducons Loss of species sensitive to high metal concentrations					>	>	>	Aquatic plants contribute to purification of the system, so loss can exacerbate effects.
Channel modification (excluding	Increase in emergent plants across channel	>	>		>		`		Includes over-widening, dredging, re- sectioning or impoundment downstream.
rehabilitation)	Increased silt deposition	1	1	>	>	1	1		
	Reduction or loss of marginal species	>	>	>	>	>	>	>	Claimer mouncauous generany cause flow to be more uniform, resulting in loss of eneries constrive to flow
	Loss of species sensitive to scour or fast flow (e.g. Nuphar lutea)			~		1	1	~	Weirs, dams and barrages may modify
	Loss of species sensitive to ponding or slow flows (e.g. Ranunculus fluitans)	>	>		>				flow in more complex ways.

management	community if management does not recognise the ecological								used to help to alleviate the extent of impact.
	requirements of all species.	>	>	>	>	>	>	>	<i>Ranunculus</i> can become mono-dominant if cut frequently (mainly an issue in CB2 and CB3).
									Marginal communities are often lost to bankside overgrazing or heavy cutting.
Tree cover – decrease	Reduction in bryophytes, increased growth of higher plants.								Small tree-lined streams tend to have a bryophyte dominated community.
		>	>	>	>	>		>	Lowland rivers have fewer bryophytes than uplands; CBI has very few bryophyte spp.
Tree cover – increase	Increase in bryophytes, decreased growth of higher plants		>		>	>	>	>	The aquatic macrophyte community of large rivers is not very vulnerable to these changes, as the trees are not large enough to shade the river completely. Smaller
	Open grass/herb community replaced by woodland community	>	>	>	>	>	>	>	streams may develop tunnel vegetation dominated by bryophytes.
Introduced species	Modification to native plant community. If invasive, a reduction in diversity will occur, together with altered biological and fluvial processes.	>	>	>	>	>	>	>	Riparian plant species are of the greatest concern nationally at present. Difficult to eradicate without repeated herbicide applications.
Trampling/grazing	Depending on the scale of activity, reduction in marginal vegetation cover, leading to increased erosion and sediment supply.	>	>	>	>	>	`	>	Some local trampling is beneficial to maintain marginal diversity. Sheep and cattle grazing of banks is a widespread problem throughout Britain. In some chalk streams grazing by swans is considered problematic.

widespread disturbance to natural hydrological regimes in UK rivers. The impacts of abstraction and low flow on rivers are exacerbated in modified catchments with reduced water retention, and the effects are greatest at times of lowest flow. In addition to the loss of species associated with good flows (e.g. *Ranunculus*), emergent macrophytes will spread across low-energy channels, while silt deposition and nutrient retention increase (Brookes 1986, Wright & Berrie 1987). Conditions for epiphytic algae improve and this can cause a shift in community dominance (Wade *et al.* 2002).

Impounding rivers has the effect of altering plant communities, when species that thrive in stable flow depths, low velocities or finer substrates will be more likely to increase, at the expense of those requiring faster velocities and coarse substrates. In such circumstances, species such as *Sparganium emersum*, *Lemna* spp., *Potamogeton pectinatus* and *Nuphar* spp. may become dominant.

Abstraction and low flow

Abstraction and the increasing demand for water (particularly coupled with a more unpredictable climatic regime) are recognised as important issues requiring the implementation of new measures to protect rivers (Environment Agency 2001b). The timing of changes in water supply is important, as the season and extent of inundation is critical to the development of river plant communities in watercourses that are expected naturally to dry out for some time in most years (i.e. winterbournes; Holmes 1996).

Chalk streams and winterbournes (CB2 and perhaps some examples of CB4) are groundwater-fed systems, many of which have been affected by low flows and abstraction over the past 50 years (Wright & Berrie 1987; Wilby et al. 1998; Mainstone 1999). Winterbournes and headwaters subject to low flows will exhibit a decline in the extent and condition of *Ranunculus* species and an increase in macrophytes characteristic of slower flow, such as *Callitriche stagnalis* and *Rorippa nasturtium-aquaticum*. Marginal species, such as *Mentha aquatica* and *Myosotis scorpioides*, will increase in cover, and with longer periods of drying, this will lead to a transition to terrestrial grasses (Holmes 1996).

The more upland-influenced river types CB5 and CB6 tend to occur over impermeable geology, making them particularly susceptible to abstraction. As well as loss of wetted area, changes are likely to be manifested as loss of sensitive bryophyte species.

Substrate and the impact of silt

The problems of increased sediment loads and siltation have become widespread in many lowland rivers because of changing land-use practices, low flows and channel modification. In addition to the accumulation of deep silt deposits on the channel bed, increased sediment loading from the catchment will reduce the quality and quantity of available light. Silt-rich sediments retain nutrients and are likely to contain high levels of nitrogen and phosphorus (Mainstone *et al.* 2000), providing ideal conditions for the growth of benthic algae, which can hinder the spring growth of channel plants.

Plants growing in nutrient-rich sediments tend to have shorter shoots and weaker roots, and are therefore prone to washout during spates. The seeds of *Ranunculus* spp. do not survive in the anoxic conditions that develop within organic sediments, or are lost when the silt is flushed out by high flows (Mainstone 1999).

Aquatic plants are extremely effective at trapping suspended silt and increasing localised accumulation. Within *Ranunculus* beds, a cycle of silt deposition and erosion occurs through the season (Dawson 1979, 1989). In many small streams, water level and flow decreases through the summer and a reduction of *Ranunculus* growth coincides with encroachment by marginal herbs. Increased siltation in chalk streams can be a particular problem because of their limited natural flushing capacity. *Ranunculus* species are not able to vary their rooting level in response to increased silt, and become smothered.

The reduction of silt input at the catchment scale is essential to protect these systems (Woods & Armitage 1994). The organic content of silt will differ depending upon its source: point sources tend to produce organic silt and diffuse sources inorganic silt. During low summer flows, the proportion of point-source silt increases and nutrient-rich sediments can accumulate if winter flushing is low (Mainstone 1999).

Turbidity also has an impact on channel plant communities (Brookes 1986), and can cause a shift in species composition due to decreased light and the effects of abrasion. Increased turbidity (suspended solids) has been suggested as a possible reason for the decline of *Ranunculus fluitans* in some rivers in the Midlands (Preston & Croft 1997). Silt impacts can cause a serious loss of important habitat for other species (for example, spawning redds for salmonids and gravel beds for invertebrates) through smothering and in-filling of interstitial spaces. Rivers with degraded riparian habitat or lacking a buffer strip are particularly vulnerable to silt impact from storm run-off and cattle access to the channel.

In general, the physical habitat typified by *Callitricho-Batrachion* communities is one of clean substrate and swift to moderate flow. Except for the channel margins (and localised deposits associated with macrophytes) the substrate should be predominantly free of silt.

Diffuse pollution and eutrophication

Eutrophication has been recognised as a widespread problem in freshwater ecosystems (Environment Agency 2000) and while the issue of point-source pollution has been focused upon rivers covered by the Urban Waste Water Treatment Directive, diffuse pollution is seen as the next major issue in catchment management and water quality (Neal & Whitehead 2002). The process of eutrophication and its impact on macrophyte communities varies, depending upon river type and catchment. The effects of eutrophication on aquatic macrophytes are documented (Haslam 1978; Spink *et al.* 1993; Mainstone *et al.* 2000) as usually causing a shift in community composition and increased biomass. Increasing nutrient supply will lead to an overall reduction in the number of species, with a loss of *Ranunculus* spp. and an increase in pollution-tolerant species such as *Potamogeton pectinatus*, *Myriophyllum spicatum*, *Sparganium emersum*, *Schoenoplectus lacustris* and filamentous algae. More extreme nutrient increases lead to an overall impoverishment of the plant community, with algae dominating.



Nigel Holmes

Recent research on the River Kennet (above) has shown that, in the complex relationship between flow, water quality, epiphytes and *Ranunculus* species, flow is the most important variable affecting *Ranunculus* growth.

Mainstone (1999) provides a detailed account of the effects of eutrophication in chalk rivers and highlights the complex relationship between plant communities and algae. However, despite various attempts (e.g. Dawson *et al.* 1999; Schneider & Melzer 2003) it has been difficult to demonstrate a strong correlation between *Ranunculus* growth and water quality parameters that is not also confounded by the effects of other variables, particularly flow (Environment Agency 2001a; Demars & Harper 2002). This can partly be attributed to the combined effects of the main controlling factors (e.g. flow, light and temperature) masking the response to additional nutrient inputs. Increased summer flows decrease phosphorus levels (through dilution) and reduce epiphytic algae growing on *Ranunculus* plants.

The impact of fish farm effluent on both *Ranunculus* and periphytic algae was observed by Carr & Goulder (1990) with increased phosphorus levels in the plant tissue and an increase in algal growth. Higher levels of nitrate, ammonia and suspended solids also result in higher oxygen demand.

Ranunculus spp. respond rapidly to improved flow because of morphology and physiological adaptations that enable the plants to increase photosynthesis (Spink *et al.* 1990). The interaction between flow, *Ranunculus* growth, epiphytes and water quality is very complex – recent research on the River Kennet has revealed that, although increased nutrients can lead to thicker epiphytic covering with a subsequent decline in the condition of *Ranunculus* beds, flow is more important overall (Wade *et al.* 2002).

A five-year study of macrophyte status in the rivers Test and Itchen (Hampshire) clearly demonstrated the effects of low flows and water quality on the macrophyte community (Wilby *et al.* 1998). Although a strong relationship was observed between flow parameters and species distribution and abundance, there was a weak relationship for water quality parameters and plant cover, except for filamentous algae.

Changes in land use strongly influence both the duration and frequency of low flows and level of nutrient inputs. Whereas major point-source inputs from sewage treatment works are being curtailed through the Urban Waste Water Treatment Directive and the Asset Management Programme (AMP), there is evidence that indicates a widespread problem of diffuse pollution from agriculture and combined small point-source inputs in many catchments (Cooper *et al.* 2002, Jarvie *et al.* 2002). This research has described how, despite phosphorus stripping, conditions remain unsuitable for the biological community in relation to Environment Agency eutrophication guidelines (Environment Agency 2000). In addition, the potential for phosphorus retention and re-suspension from within bed sediment remains, and could be further compounded by an increased supply of nutrient-rich sediment due to changing land-use practices.

The majority of lowland headwater streams are affected by eutrophication from agricultural activities and rural sewage treatment works (Harper & Evans 1997), in addition to being physically degraded (Raven *et al.* 1998). Upland rivers have been shown to be more sensitive to small increases in phosphates (Mainstone *et al.* 2000). Channels with natural dynamics and a functional riparian strip are better able to cope with moderate increases in nutrients. The presence of coarse woody debris and leafy debris in the channel help to remove phosphorus.

Channel modification

River Habitat Survey data illustrate the scale and extent of physical modification to river channels in the UK (Raven *et al.* 1998). Modification includes major alterations like channel reinforcement, resectioning, and regulation, or smaller localised features such as bridges and current deflectors. Results from the RHS demonstrate that sites with extensive re-sectioning have increased silt, fewer riffles, point bars and bankside trees compared to unmodified channels (Raven *et al.* 2000). Upland sites tend be less extensively modified, although where such modification takes place its effect on the macrophyte community is often greater due to greatly increased levels of scour.

Channels with greater variation of water depth provide better habitat diversity compared to channels of uniform depth (Harper et al. 1999). In natural channels with a heterogeneous physical structure, macrophyte communities are distributed according to local flow conditions. Submerged fine-leaved macrophytes and mosses often occur in the faster water (>0.50 m s⁻¹), submerged broadleaved plants

in deeper moderately fast water (approximately 0.40 m s⁻¹), and emergent macrophytes in slower water (<0–0.05 m s⁻¹).

Hey et al. (1994) studied the impact of flood alleviation schemes on river plant communities. The overall conclusions support the case that dredging, widening and straightening rivers reduces plant diversity. Although some severely modified channels support good beds of healthy *Ranunculus* spp. (for example through urban areas with concrete banks), the overall plant community is usually severely limited and species-poor.

Studies by Wright et al. (1992) and Harrison et al. (1999) clearly demonstrate the importance of marginal vegetation for macroinvertebrates and fish. Emergent plants and trailing terrestrial vegetation support high densities of invertebrates and different communities, illustrating the need to maintain diverse plant communities along river margins, and to maximise overall habitat heterogeneity with a mixture of riparian trees and open areas. In small streams, shading may be significant and may reduce algae and macrophyte growth in the channel, with the added benefits of reduced temperature, increased cover and inputs of organic debris.

The protective role provided by riparian vegetation is another important function. Simple measures such as fencing can have dramatic effects on both the riparian and channel communities. Soft engineering, for example using willows, is preferred to the common approach to bank protection taken in the past using sheet piling, concrete or gabion baskets.

Impact of introduced species

The impact of non-native invasive plants is a major concern due to their dominance over native species and resistance to control. Riverbanks provide ideal conditions for the arrival and spread of invasive plants such as Japanese knotweed (*Fallopia/Polygonum japonica*), Himalayan/Indian balsalm (*Impatiens glandulifera*), and giant hogweed (*Heracleum mantegazzianum*). These plants may not directly alter the composition of channel vegetation but certainly affect bankside vegetation, and can influence conditions instream through increased shading or siltation caused by greater bank erosion. Japanese knotweed will grow in river channels on exposed bars, and may alter local geomorphology as well as vegetation, possibly leading to localised flood events (e.g. River Teifi, N. Grieve, pers. obs.). In general, invasive species spread more rapidly and aggressively under disturbed conditions.

The problem aquatic species in ponds, ditches and canals – New Zealand swamp stonecrop (*Crassula helmsii*), floating pennywort (*Hydrocotyle ranunculoides*), parrot's feather (*Myriophyllum aquaticum*) and curly waterweed (*Lagarosiphon*

major) – have not yet impacted flowing-water habitats. Although curly waterweed, is not known to cause a problem in rivers in the UK, it may have the potential to do so in the future, particularly as it occupies streams in its native country of South Africa. It has been observed growing (as an escapee from a garden pond) in a tributary of the River Teifi in Wales (N. Grieve, pers obs. 2001). Floating pennywort is already a serious pest in some ditch systems and has the potential to spread rapidly (NTH Holmes, pers. com.).



Catherine Duigan/CCW

The invasive Japanese knotweed competes with native species for space and nutrients, and can alter flow, possibly leading to flooding. Canadian pondweed (*Elodea canadensis*) was first introduced in 1842 and is now naturalised in many rivers. By 1860 a 'Minister for *Elodea*' had been appointed, due to its profuse and problem growth in the UK canal networks. It has become displaced by Nuttall's water-thyme (*Elodea nutallii*) in some rivers and still-waters.

Free-floating aquatic species tend to be confined to static water, usually among emergent vegetation at the margins, or forming floating mats behind obstacles such as fallen trees. *Lemna minuscula* (formerly *L. minuta*) is widespread throughout the Hampshire Avon cSAC, but is confined to the marginal vegetation.

Introduced animals that occur predominantly in or along watercourses and may represent a threat to native plant species include North American signal crayfish (*Pacifastacus leniusculus*), now widespread throughout many rivers in England and parts of Wales. Signal crayfish consume large quantities of plant material in their native habitat; in some rivers they may have an impact on macrophyte communities.

The spread of new invasive species is increasing due to greater global transport and trade. It is likely that the relatively recent (1990s) outbreak of Phytophthora that now affects many riverside alders (*Alnus glutinosa*) was caused by the introduction of fungus with imported trees. The potential impact on riparian habitats is a cause for concern (Gibbs *et al.* 1999). Loss of alders could benefit aquatic plant communities through increased light availability. However, the loss of trees could also result in increased sedimentation through bank erosion, as the stabilising effect of the trees' root systems is lost.

River vegetation management

It is desirable from a habitat perspective to maintain a diverse macrophyte community, creating a mosaic of meso-habitats within the channel and providing a complex habitat structure (Hearne & Armitage 1994, Harper et al. 1999). This benefits not only the macrophyte community, but also the general ecosystem by providing a diverse habitat for invertebrates, fish and other aquatic organisms. Historically, management of river vegetation has mainly been undertaken to reduce flood risk and improve navigation and angling, and most lowland river systems have been deepened or dredged in the past to reduce the build up of silt deposits and increase channel capacity.

Channel vegetation

Aquatic plants growing in the channel are often managed by weed cutting, either on foot or using a boat. Herbicides, notably the diquat preparation Midstream, were formerly used, but the use of such herbicides in water courses has recently been banned by the European Commission.

The composition of CB vegetation is significantly altered by weed cutting, which causes the loss of sensitive species and a dramatic increase in resistant species. *Potamogeton* spp. seem to be particularly sensitive to weed cutting. A study of lowland Danish streams (Baatrup-Pedersen et al. 2002) demonstrated a loss of *Potamogeton natans* in cut areas and a dramatic increase in *Ranunculus peltatus* and *Sparganium* species. Community structure was also more diverse in uncut systems, with multi-layer patches and mixed communities being much more abundant. Wiegleb *et al.* (1991) noted a strong decline in seven of 12 *Potamogeton* species in the lower Saxony area due to disturbance, though this included impacts other than weed cutting. Chalk streams in Britain are heavily cut and usually lack *Potamogeton* species.

Chalk streams (a form of CB2) are probably the most extensively managed of rivers with CB communities. These low energy, base-rich systems maintain high flows and are thus capable of sustaining a diverse vascular plant community of considerable conservation importance. In these habitats CB vegetation, especially *R. penicillatus* ssp. *pseudofluitans*, grows abundantly, and indeed, instream macrophytes may play an important part in raising water levels by impeding flow through the system. Although weed cutting is often employed in these rivers, this may actually exacerbate the problem by encouraging vegetative growth. Left uncut, the biomass of a *Ranunculus* community decreases through self-shading and natural wash-out after flowering (Dawson 1979). Cutting before flowering can lead to increased *Ranunculus* beds during winter (Ham *et al.* 1982b), and cutting at the time of flowering is the most effective way to control summer growth.

Extensive mechanical weed-control operations may have other impacts. If entire populations of invertebrates are removed, then the ecological balance of the stream community will become disrupted as the loss of grazers may lead to an increase in epiphytic algae on submerged plants (Dawson *et al.* 1991). Armitage *et al.* (1994) recommend small-scale management to maintain the balance between conservation and the need to avoid flooding and create open areas for angling.

If possible, CB vegetation should be left uncut since this encourages greater species diversity; *Ranunculus* spp. will start to wash away naturally after flowering. A monoculture of *Ranunculus* spp. should not be considered favourable condition for CB habitat. If cutting is felt to be essential, good-practice guidelines include cutting *Ranunculus* vegetation in a checkerboard pattern to mimic natural patterns, maintain habitat diversity and sustain high water levels for floodplain habitats and to enable fishing (Mainstone 1999). Late-season cutting in the autumn is another option to reduce summer biomass (Dawson 1989). The use of herbicides in high-quality watercourses is not appropriate.

Bankside vegetation

Although CB communities focus primarily on the aquatic vegetation community, a healthy riparian fringe is often essential for its management. Bankside vegetation is very variable and may comprise almost anything from woodland to close-cropped grassland. In general, bankside vegetation is much more heavily managed than instream vegetation.

Bankside vegetation is most often managed by grazing, mowing, felling or other agricultural activities. Alongside chalk streams, mowing is widely used to create open areas for angling. On river SACs a diverse community of marginal and emergent vegetation should be encouraged; in particular, extensive areas of close-cropped turf adjacent to the river are disadvantageous as they encourage an increased input of silt, fertilizers, oil, pesticides and other pollutants into the river.



Nigel Holmes

Areas of close-cropped turf from grazing on a riverbank may result in increased input of pollutants such as silt, oil, fertilizers, pesticides and manure into the water.

Vegetation management can be used in a positive way to improve flows in modified channels, assist the removal of silt deposits, and reduce bank erosion. There is considerable potential to control the growth of aquatic macrophytes with the shading provided by bankside trees (Dawson & Kern-Hansen 1978), reducing the need for cutting and restoring the riparian zone.

Climate change

It is generally accepted that climate change is occurring on a global scale, and recent extreme weather patterns and storm events are a result of global warming. This has implications for river systems with their intimate links to the hydrological cycle. It is not yet understood whether the UK will become hotter and drier with less rainfall during longer summers, or windier and wetter with colder winters. There may be a change to more unpredictable swings from one weather pattern to another. Over the past decade (1990–2000) extremes in temperature, drought, gales and rainfall have been experienced. Climate change is important because many of the key processes concerning the attainment of favourable conservation status of CB communities are affected.

Rehabilitation

Many rehabilitation schemes have focused on increasing velocity in response to increased siltation and low discharge associated with past channel modification and over-abstraction. While this may benefit *Ranunculus* spp., channel narrowing may not be the most appropriate rehabilitation method for rivers with CB plant communities.

Fluvial geomorphological dynamics assessment can be used to study river processes at the catchment scale and provide an inventory of habitats. Such audits are particularly relevant to the management of watercourses and catchment impacts, and in providing a practical context for implementing rehabilitation methods (Harper *et al.* 1999). UK rivers supporting Habitat 3260 can also be related to RHS benchmark sites for comparison of flow and substrate types, Habitat Quality Assessment (HQA) and Habitat Modification Score (HMS). Coverage of benchmark sites is sufficiently comprehensive to allow comparisons at both national and regional scales, for all river types.

Channels that are over-widened or over-deepened have reduced habitat diversity compared to those with natural dimensions (Hey et al. 1994). The relationship between perturbations to the physical river channel and width-depth parameters enables predictions of the expected number and type of functional habitats to be made (Harper et al. 1999). These are compatible with habitat features recognised by RHS and enable the identification of target features and desired conditions for restoration/rehabilitation. Many small-scale channel rehabilitation schemes have focused on restoring riffles, or narrowing channels to alleviate low flows, but these do not restore the functioning dynamics of a river, or recognise the processes that link various river components.

Simple measures such as providing bankside fencing have been shown to produce dramatic alterations to bankside stability, silt inputs, and marginal and channel vegetation. The functional habitat approach has a great deal of practical application to managing and rehabilitating watercourses. Harper & Everard (1998) outline the rationale behind this approach and advocate the use of a holistic management regime to restore natural dynamics and connectivity throughout a river system. Examples of channel enhancement and restoration methods are provided in RSPB et al. (1994). In addition, River Restoration Centre (1999) provides useful case studies and illustrations.

It is essential that the aims of rehabilitation are properly understood for any particular river and that data have been collected on hydrology and geomorphology before planning a rehabilitation programme. Upland rivers with higher energy and sediment transport will require a different approach to lowland channels where natural solutions and soft engineering techniques may be more appropriate.

Setting objectives

Site-specific conservation objectives are being developed for each SAC river in the UK. A checklist of the key habitat and community attributes indicative of habitat condition is shown below:

Table 6. Generic indicators of habitat quality in CB rivers. HQA and HMS are measures derived from River Habitat Survey (RHS): HQA = Habitat Quality Assessment; HMS = Habitat Modification Score.

4 or more vegetation components present,	3 or fewer vegetation components present
depending on target community.	
CB communities present	Increased emergent community or algal cover
Natural riparian community present	Riparian community damaged or destroyed
Natural dynamics (geomorphology)	Modified dynamics (loss of channel diversity)
Extensive run/riffle/glide flow types (not CBI	Static or slow-flow type dominant (not CBI
or CB6a)	or CB6a)
Extensive stable cobble/pebble/gravel	Extensive silt (not CBI)
substrate	
No modification of channel or banks	Extensive modification of channel or banks
High HQA	High HMS
Healthy Ranunculus (if a common component	Stressed Ranunculus
of the CB community)	
Typical assemblage and diversity	Extensive Potamogeton pectinatus
	Extensive emergent vegetation in channel
	Extensive epiphytic/filamentous algae
	Several non-native plant taxa
High MTR scores (relative to type)	Low MTR scores (relative to type)

Defining favourable conservation status

Rivers are essentially dynamic habitats, and macrophytes can respond to changes in solar radiation, flow, and nutrient inputs very rapidly in the growing season, with large inter-annual variation in composition and abundance (Wright et al. 2002). This will be reflected in wide differences in perceived condition from year to year. Condition assessment will therefore be based on a picture built up from the results of monitoring the following elements over time.

- Vegetation should be characteristic for river type. Extensive filamentous and epiphytic (diatomaceous) algae indicate unfavourable condition.
- Channels should be characteristic for JNCC river type assessed using fluvial audit and the reference sites in the RHS database, with HQA and HMS values providing a measure of quality and modification.
- Flow should be characteristic for the catchment type as a guideline at least 90% of the naturalised daily mean flow should be maintained. Typically, the predominant flow should include run, riffle, and glide (with marginal deadwater and pools in the correct proportion for river type).
- Channel substrate should be predominantly free of silt (not CB1 or CB6a) typically, the
 predominant substrate should include cobbles, pebbles, and gravel. More frequent and detailed
 monitoring of silt and suspended solids may be required where specific problems are known
 or suspected to occur.

Assuming that physical structure, water quality and quantity are satisfactory, the diversity and abundance of the plant community is likely to indicate favourable conservation status. Monitoring programmes will need to address the condition of the channel, banks, riparian zone and dynamics of river processes, in addition to the macrophyte community.

There are currently several projects looking at harmonising data collection and use – for example, SERCON 2 (Boon 2001) in the UK and the STAR project in the EU. For the UK, collaboration between government agencies will be essential to assess the conservation status of Habitat 3260 across its natural geographical range.

Summary of research requirements

Further research is needed to determine typical CB community dynamics and response to change, habitat partitioning between macrophytes, life history strategies, macrophyte and epiphyte interactions, fluvial and sediment nutrient dynamics. Without this information it is often difficult to untangle the relationship between habitat and macrophyte communities and environmental variables. With advances in the understanding of aquatic ecology and the development of landscape ecology, GIS technology and databases such as RHS and SERCON 2, the management of watercourses can be better integrated, recognising catchment processes and connectivity.

A great deal of research needs to be undertaken to more precisely quantify many of the key interactions described in this report. The main priorities are to:

- Test the CB classification and its workability in relation to the breadth of rivers included within each CB type, the proposed indicator species and the extent to which these are affected by environmental factors.
- Develop compatible databases for community type and habitat features. Establish monitoring programmes for SACs within a wider framework to assess the conservation status of the feature across its range in the UK.
- Test 'key attributes' as indicators of condition.
- Investigate the dynamic interactions of macrophytes within the community under different conditions and impacts. Use this information to develop best-practice guidelines for the management and restoration of vegetation.
- Determine the effects of past widening and deepening of watercourses in relation to geomorphology/habitats affecting macrophyte growth and distribution. Develop guidelines for the rehabilitation of different river types.
- Investigate the spread and extent of non-native species as part of the channel community.

References

Aquatic Terrestrial Environmental Consultants (2001). An investigation of the factors affecting the occurrence and abundance of Ranunculus penicillatus in selected rivers in Northern Ireland. Environment and Heritage Service. Research and Development Series, No. 01/1.

Armitage PD, Blackburn JH, Winder JM & Wright JF (1994). Impact of vegetation management on invertebrates in chalk streams. Aquatic Conservation: Marine and Freshwater Ecosystems 4, 95–104.

Baatrup-Pedersen A, Larsen SE & Riis T (2002). Long-term effects of stream management on plant communities in two Danish lowland streams. *Hydrobiologia* 481, 33–45.

Boon P (2001). River Conservation – the role of SERCON 2. Freshwater Biological Association Newsletter 16, 1–3.

Bornette G, Amoros C & Lamouroux N (1998). Aquatic plant diversity in riverine wetlands: the role of connectivity. *Freshwater Biology* 39, 267–283.

Bornette G, Piegay H, Citterio A, Amoros C & Godreau V (2001). Aquatic diversity in four river floodplains: a comparison at two hierarchical levels. *Biodiversity and Conservation* 10, 1683–1701.

Brookes A (1986). Response of aquatic vegetation to sedimentation downstream from river channelisation works in England and Wales. *Biological Conservation* 38, 351–367.

Butcher RW (1933). Studies on the ecology of rivers. I. On the distribution of macrophyte vegetation in the rivers of Britain. *Journal of Ecology* 21, 58–91.

Carr OJ & Goulder R (1990). Fish farm effluents. 2: Effects of inorganic nutrients, algae and the macrophyte *Ranunculus penicillatus*. Water Research 24, 5, 639–647.

Casey H, Downing A (1976). Levels of inorganic nutrients in *Ranunculus penicillatus* var. *calcareus* in relation to water chemistry. *Aquatic Botany* 2, 75–79

Cook CDK (1966). A monographic study of Ranunculus subgenus Batrachium (DC) A Gray. Mitteilung Bototanik Saatssammlung München 6, 47–237.

Cooper DM, House WA, May L & Gannon B (2002). Patterns in nutrient concentrations and biological quality indices across the upper Thames river basin, UK. The Science of the Total Environment 282–283, 375–393.

Dawson FH (1976). The annual production of the aquatic macrophyte Ranunculus penicillatus var. calcareus (RW Butcher) CDK Cook. Aquatic Botany 2, 51–73.

Dawson FH (1978). Aquatic plant management in semi-natural streams: the role of marginal vegetation. Journal of Environmental Management 6, 213–221.

Dawson FH (1979). Ranunculus calcareus and its role in Iowland streams. Annual Report FBA 47, 60-69.

Dawson FH(1980). Flowering of *Ranunculus penicillatus* (Dum.) Bab. var. *calcareus* (RWB) CDK Cook in the River Piddle (Dorset, England). Aquatic Botany 9, 145–157.

Dawson FH(1981). The reduction of light as a technique for the control of aquatic weeds – an assessment. *Proceedings Aquatic Weeds & their Control*, European Weed Research Society, Wageningen, The Netherlands. 157–164.

Dawson FH(1989). The ecology and management of water plants in lowland streams. FBA Annual Report 1989, 43–59.

Dawson FH & Charlton FG (1988). Bibliography on the hydraulic resistance or roughness of vegetated watercourses. *Freshwater Biological Association Occasional Publication No.* 25. Dorset, England.

Dawson FH, Clinton EMF & Ladle M. (1991). Invertebrates on cut weed removed during weed-cutting operations along an English river, the River Frome, Dorset. *Aquaculture and Fisheries Management* 22, 113–121.

Dawson FH & Kern-Hansen U (1978). Aquatic weed management in natural streams: the effect of shade by the marginal vegetation. *Verh. Int. ver. Limnology* 20, 1429–39.

Dawson FH & Newman JR (1998). Decline of Ranunculus in British rivers: true or false? Proceedings of 10th EWRS Symposium on Aquatic Weeds, Lisbon, Portugal.

Dawson FH, Newman JR, Gravelle MJ, Rouen KJ & Henville P (1999). Assessment of the Trophic Status of Rivers using Macrophytes. Environment Agency, Bristol.

Dawson FH & Szoszkiewicz K (1999). Relationships of some ecological factors with the associations of vegetation in British rivers. *Hydrobiologia* 415, 117–122.

Demars BOL & Harper DM (2002). Assessment of the Impact of Nutrient Removal on Eutrophic Rivers. Environment Agency, Bristol.

Devilliers P, Devillers-Terschuren J & Vander Linden C (1996). Palaearctic Habitats. PHYSIS Data Base. Royal Belgian Institute of Natural Sciences website, www/kbinirsnb.be/cb.

Eichenberger E & Weilenmann HU (1982). The growth of *Ranunculus fluitans* L. in artificial canals. In: Symoens JJ, Hooper SS & Compere P (eds). *Studies on aquatic vascular plants*. Royal Botanical Society of Belgium, Brussels, 324-332.

Ellenberg H (1978). Vegetation Mitteleuropas mit den Alpen, 2 Auflage. Ulmer, Stuttgart.

Environment Agency (1999). River Habitat Survey – Newsletter, No.8. Environment Agency, Warrington, 5–6.

Environment Agency (2000). Aquatic Eutrophication in England & Wales: A Management Strategy. Environment Agency, Bristol.

Environment Agency (2001a). Ranunculus in Chalk Rivers. Environment Agency R&D Project W1-042, Bristol.

Environment Agency (2001b). *Managing Water Abstraction*. The Catchment Management Strategy process. Environment Agency, Bristol.

Environment Agency (undated). Ranunculus and chalk rivers. Environment Agency, Bristol.

European Economic Community (EEC) (1991). CORINE biotopes: the design, compilation and use of an inventory of sites of major importance for nature conservation in the European Community. European Economic Community, Luxembourg.

French TD & Chambers PA (1996). Habitat partitioning in riverine macrophyte communities. *Freshwater Biology* 36, 509–520.

Gibbs JN, Lipscombe MA & Peace AJ (1999). The impact of Phytophthora disease on riparian populations of common alder (Alnus glutinosa) in southern Britain. European Journal of Forest Pathology 29, 39–50.

Godreau V, Bornette G, Frochot B, Amoros C, Castella E, Oertli B, Chambaud F, Oberti D & Craney E (1999). Biodiversity in the floodplain of the Saône: a global approach. *Biodiversity and Conservation* 8, 839–864.

Ham SF, Cooling DA, Hiley PD, Mcleish PR, Scorgie HRA & Berrie AD (1982a). Growth and recession of aquatic macrophytes on a shaded section of the River Lambourn, England, from 1971 to 1980. *Freshwater Biology* 12, 1–15.

Ham SF, Wright JF, & Berrie AD (1982b). The effect of cutting on the growth and recession of the freshwater macrophyte *Ranunculus penicillatus* (Dumort) *Bab.* var. *calcareus* (RW Butcher) CDK Cook. *Journal of Environmental Management* 15, 263–271.

Harper DM (1992). Eutrophication of Freshwaters: principles, problems and restoration. Chapman & Hall, London.

Harper DM, Ebrahimnezhad M, Taylor E, Dickinson S, Decamp O, Verniers G & Balbi T (1999). A catchment scale approach to the physical restoration of lowland UK rivers. *Aquatic Conservation: Marine and Freshwater Ecosystems* 9, 141-157.

Harper DM & Evans GE (1997). Sources of soluble and particulate phosphorus in surface water in eastern England: relative importance of agriculture versus small point sources. In: Tunney H et al. (eds). Phosphorus Loss from Soil to Water, CABI, Wallingford, Oxfordshire, 385–386.

Harper D & Everard M (1998). Why should the habitat-level approach underpin holistic river survey and management? Aquatic Conservation: Marine and Freshwater Ecosystems 8, 395–413.

Harrison SSC, Harris ITB & Armitage PD (1999). The role of bankside habitat in river ecology. Environment Agency, Bristol.

Haslam SM (1978). River Plants. Cambridge University Press, Cambridge.

Haslam SM (1987). River Plants of Western Europe. Cambridge University Press, Cambridge.

Haslam SM (1997). The River Scene. Cambridge University Press, Cambridge.

Hearn JW & Armitage PD (1994). Implications of the annual macrophyte growth cycle on habitat in rivers. Regulated Rivers: Research & Management 8, 313–322.

Hey RD Heritage GL & Patterson M (1994). Impact of flood alleviation schemes on aquatic macrophytes. Regulated Rivers: Research & Management 9, 103–119.

Holmes NTH (1996). Classification of Winterbournes, Environment Agency, Bristol.

Holmes NTH, Boon P & Rowell T (1999a). Vegetation communities of British rivers: a revised classification. Joint Nature Conservation Committee, Peterborough, I–II4.

Holmes NTH, Newman JR, Chadd S, Rouen KJ, Saint L & Dawson FH (1999b). *Mean Trophic Rank: A User's Manual*. Environment Agency R&D Technical Report E38, Environment Agency, Peterborough.

Jarvie H, Lycett E, Neal C & Love A (2002). Patterns in nutrient concentrations and biological quality indices across the upper Thames river basin, UK. *The Science of the Total Environment* 282–283, 263–294.

Mainstone CP (1999). Chalk rivers – nature conservation and management. Water Research Centre. English Nature, Peterborough.

Mainstone CP, Parr W & Day M. (2000). *Phosphorus and River Ecology – tackling sewage inputs*. English Nature/Environment Agency, Peterborough.

Neal C & Whitehead PG (2002). Water quality functioning of lowland permeable catchments: inferences from an intensive study of the River Kennet and upper River Thames: an introduction. *The Science of the Total Environment* 282–283, 3–7.

Padmore CL (1998). The role of physical biotopes in determining the conservation status and flow requirements of British rivers. Aquatic Ecosystems Management 1, 25–35.

Preston CD & Croft JM (1997). Aquatic plants of Britain and Ireland. Harley Books, Colchester.

Raven PJ, Holmes NTH, Dawson FH, Fox PJA, Everard M, Fozzard IR & Rouen KJ (1998). River Habitat Quality – the physical character of rivers and streams in the UK and Isle of Man. Environment Agency, Bristol.

Raven PJ, Holmes NTH, Naura M & Dawson FH (2000). Using river habitat survey for environmental and catchment planning in the UK. *Hydrobiologia* 422/423, 359–367.

Riis T, Sand-Jensen K & Vestergaard O (2000). Plant communities in lowland Danish streams: species composition and environmental factors. *Aquatic Botany* 66, 255–272.

River Restoration Centre (1999). Manual of River Restoration Techniques. Silsoe. www.qest.demon.co.uk/rrc/rrc.htm

Rodwell JS (ed) (1995). British Plant Communities, Volume 4. Aquatic Communities, Swamps and Tall-fen Herbs. Cambridge University Press, Cambridge. pp 283.

RSPB, NRA & RSNC (1994). The New Rivers & Wildlife Handbook. RSPB, Sandy.

Schneider S & Melzer A (2003). The Trophic Index of Macrophytes (TIM) – a new tool for indicating the trophic state of running waters. *International Review of Hydrobiology* 88, 49–67.

Spink AJ, Murphy KJ, Smith SM & Westlake DF (1993). Effects of eutrophication on *Ranunculus* and *Potamogeton*. *Journal of Aquatic Plant Management* 31, 113–117.

Spink AJ, Murphy KJ & Westlake DF (1990). The effect of environmental stress on the growth of Batrachian Ranunculus species. Proceedings of the European Weed Research Society's 8th Symposium on Aquatic Weeds 1990, European Weed Research Society, Wageningen, The Netherlands. 193–198

Spink AJ, Murphy KJ & Westlake DF (1997). Distribution and environmental regulation of species of *Ranunculus* subgenus *Batrachium* in British rivers. *Arch. Hydrobiol.* 139–4, 509–525.

Vannote RL, Minshall GW, Cummins KW, Sedell JR & Cushing CE (1980). The River Continuum Concept. *Canadian Journal of Fisheries & Aquatic Sciences* 37, 130–137.

Wade AJ, Whitehead PG, Hornberger GM & Snook DL (2002). On modelling the flow controls on macrophyte and epiphyte dynamics in a lowland permeable catchment: the River Kennet, southern England. *The Science of the Total Environment* 282–283, 375–393.

Westlake DF, Dawson FH(1982). Thirty years of weed cutting on a chalk stream. Proceedings of the European Weed Research Society 6th Symposium on Aquatic Weeds 1982, European Weed Research Society, Wageningen, The Netherlands. 132–140.

Westlake DF, Dawson FH (1986). The management of *Ranunculus calcareus* by pre-emptive cutting in southern England. *Proceedings of European Weed Research Society/Association of Applied Biologists 7th Symposium on Aquatic Weeds 1986*, European Weed Research Society, Wageningen, The Netherlands. 395–400.

Westlake DF & Dawson FH (1988). The effects of autumnal weed cuts in a lowland stream on water levels and flooding in the following spring. Internationale Vereinigung für Theoretische und Angewandte Limnologie 23, 3, 1273–1277.

Wiegleb G & Herr W (1985). The occurrence of communities with species of *Ranunculus* subgenus *Batrachium* in central Europe – preliminary remarks. *Vegetatio* 59, 235–241.

Wiegleb G, Brux H & Herr W (1991). Human impact on the ecological performance of *Potamogeton* species in northwestern Germany. *Vegetatio* 97, 161–172

Wilby RL, Cranston LE & Darby EJ (1998). Factors governing macrophyte status in Hampshire chalk streams: implications for catchment management. J. CIWEM 12, 179–187.

Wright JF & Berrie AD (1987). Ecological effects of groundwater pumping and a natural drought on the upper reaches of a chalk stream. *Regulated Rivers: Research & Management* 1, 145–160.

Wright JF, Gunn RJM, Winder JM, Wiggers R, Vowles K, Clarke RT & Harris I (2002). A comparison of the macrophyte cover and macroinvertebrate fauna at three sites on the river Kennet in the mid-1970s and late 1990s. The Science of the Total Environment 282–283, 121–142.

WWF (1999). Europe's living rivers - an agenda for action. Worldwide Fund for Nature, Copenhagen.

1

Appendix A: Macrophyte groups and species used in the determination of CB plant communities

Г

Т

Bryophytes	Amblystegium fluviatile (Hedw.) Bruch, Schimp. & WGümbel
	Blindia acuta (Hedw.) Bruch, Schimp. & W.Gümbel
	Brachythecium plumosum (Hedw.) Bruch, Schimp. & WGümbel
	Brachythecium rivulare Bruch, Schimp. & WGümbel
	Chiloscyphus polyanthos (L) Corda
	Cinclidotus fontinaloides (Hedw.) P.Beauv.
	Dichodontium flavescens (Dicks.) Lindb.
	Dichodontium pellucidum (Hedw.) Schimp.
	Dicranella palustris (Müll.Hall.) Schimp.
	Fontinalis antipyretica Hedw.
	Fontinalis antipyretica var. gracilis (Hedw.) Schimp.
	Fontinalis squamosa Hedw.
	Hygrohypnum luridum (Hedw.) Jenn.
	Hygrohypnum ochraceum (Turner ex. Wilson) Loeske
	Hyocomium armoricum (Brid.) Wijk & Margad.
	Jungermannia atrovirens Dumort. agg.
	Amblystegium riparium (Hedw.) Warnst. (= Amblystegium riparium) (Hedw.) Bruch, Schimp. & WGümbel
	Marsupella emarginata (Ehrh.) Dum.
	Nardia compressa (Hook.) Gray
	Nardia scalaris Gray
	Pellia endiviifolia (Dicks.) Dumort.
	Pellia epiphylla (L.) Corda
	Philonotis fontana (Hedw.) Brid.
	Racomitrium aciculare (Hedw.) Brid.
	Rhynchostegium riparioides (Hedw.) Cardot
	Scapania gracilis Lindb.
	Scapania spp.
	Scapania subalpina (Nees ex Lindenb.) Dumort.
	Scapania undulata (L) Dumort.
	Schistidium rivulare (Brid.) Podp. (= S. alpicola (Hedw.) Limpr. var. rivulare (Brid.) Limpr.)
	Sphagnum L. spp.
	Thamnobryum alopecurum (Hedw.) Gang.
Starworts	Callitriche hamulata Kütz. ex. WDJ Koch
Callitriche	Callitriche hermaphroditica L
	Callitriche obtusangula Le Gall
	Callitriche platycarpa Kütz.
	Callitriche L spp (unidentified)
	Callitriche stagnalis Scop.
Marginals	Apium nodiflorum (L) Lag.
	Berula erecta (Huds.) Coville
	Butomus umbellatus L.
	Menyanthes trifoliata L.
	Oenanthe aquatica (L) Poir.
	Oenanthe fluviatilis (Bab.) Coleman
	Rorippa nasturtium-aquaticum agg. (L.) Hayek sensu lato
Milfoils	Myriophyllum alterniflorum DC
	Myriophyllum spicatum L
	Myriophyllum verticillatum L
Others	Ceratophyllum demersum L
	Ceratophyllum submersum L
	Chara L spp.
	Chara vulgaris L

Conserving Natura 2000 Rivers

Ecology Series

- I Ecology of the White-clawed Crayfish, Austropotamobius pallipes
- 2 Ecology of the Freshwater Pearl Mussel, Margaritifera margaritifera
- 3 Ecology of the Allis and Twaite Shad, Alosa alosa and A. fallax
- 4 Ecology of the Bullhead, Cottus gobio
- 5 Ecology of the River, Brook and Sea Lamprey, Lampetra fluviatilis, L. planeri and Petromyzon marinus
- 6 Ecology of Desmoulin's Whorl Snail, Vertigo moulinsiana
- 7 Ecology of the Atlantic Salmon, Salmo salar
- 8 Ecology of the Southern Damselfly, Coenagrion mercuriale
- 9 Ecology of the Floating Water-plantain, Luronium natans
- 10 Ecology of the European Otter, Lutra lutra
- II Ecology of Watercourses Characterised by Ranunculion fluitantis and Callitricho-Batrachion Vegetation

Monitoring Series

- I A Monitoring Protocol for the White-clawed Crayfish, Austropotamobius pallipes
- 2 A Monitoring Protocol for the Freshwater Pearl Mussel, Margaritifera margaritifera
- 3 A Monitoring Protocol for the Allis and Twaite Shad, Alosa alosa and A. fallax
- 4 A Monitoring Protocol for the Bullhead, Cottus gobio
- 5 A Monitoring Protocol for the River, Brook and Sea Lamprey, *Lampetra fluviatilis*, *L. planeri* and *Petromyzon marinus*
- 6 A Monitoring Protocol for Desmoulin's Whorl Snail, Vertigo moulinsiana
- 7 A Monitoring Protocol for the Atlantic Salmon, Salmo salar
- 8 A Monitoring Protocol for the Southern Damselfly, Coenagrion mercuriale
- 9 A Monitoring Protocol for the Floating Water-plantain, Luronium natans
- 10 A Monitoring Protocol for the European Otter, Lutra lutra
- II A Monitoring Protocol for Watercourses Characterised by *Ranunculion fluitantis* and *Callitricho-Batrachion* Vegetation

These publications can be obtained from:

The Enquiry Service English Nature Northminster House Peterborough PEI IUA Email: enquiries@english-nature.org.uk Tel: +44 (0) 1733 455100 Fax: +44 (0) 1733 455103

They can also be downloaded from the project website: www.riverlife.org.uk

















Life in UK Rivers was established to develop methods for conserving the wildlife and habitats of rivers within the Natura 2000 network of protected European sites.

Set up by the UK statutory conservation bodies and the European Commission's LIFE Nature programme, the project has sought to identify the ecological requirements of key plants and animals supported by river Special Areas of Conservation.

In addition, monitoring techniques and conservation strategies have been developed as practical tools for assessing and maintaining these internationally important species and habitats.

> Ranunculion fluitantis and Callitricho-Batrachion vegetation communities provide a stunning display in European rivers, and serve as important habitat for invertebrates and fish. These assemblages of aquatic plants also influence flow, nutrient and sediment dynamics in freshwater ecosystems.

> However, across Europe, river plant diversity is declining at an alarming rate. This is due to factors such as nutrient enrichment, siltation, over-abstraction and unfavourable management practices.

This report describes the ecological requirements of watercourses characterised by *Ranunculion fluitantis* and *Callitricho-Batrachion* vegetation communities in a bid to assist the development of monitoring programmes and conservation strategies that are vital for their future.

Information on Conserving Natura 2000 Rivers and Life in UK Rivers can be found at www.riverlife.org.uk

This document was produced with the support of the European Commission's LIFE Nature programme and published by Life in UK Rivers – a joint venture involving English Nature, the Countryside Council for Wales, the Environment Agency, the Scottish Environment Protection Agency, Scottish Natural Heritage and the Scotland and Northern Ireland Forum for Environmental Research.